PRESQUE ISLE COUNTY









RECREATION PLAN 2023-2027

Presque Isle County, Michigan 151 East Huron Avenue Rogers City, MI 49779 www.presqueislecounty.org

CHAPTER 1 – COMMUNITY DESCRIPTION	1-7
Introduction	1-7
INTRODUCTIONCOMMUNITY LOCATION AND TRANSPORTATION LINKS	
A BRIEF HISTORY OF TOURISM AND RECREATION IN PRESQUE ISLE COUNTY	
NATURE RESOURCES TOPOGRAPHY AND SOILS	1-10 1-11
Surface Water	
FISH AND WILDLIFE RESOURCES	
WETLANDS AND WOODLANDS	1-14
SCENIC VIEWS	1-15
CHAPTER 2 – ADMINISTRATIVE STRUCTURE	2-19
Presque Isle County Administration	2-19
CURRENT YEAR & PROJECTED ANNUAL BUDGETS FOR PARKS & RECREATION	2-20
PARTNERSHIPS WITH SCHOOL DISTRICTS	2-20
RELATIONSHIPS WITH PUBLIC/PRIVATE AGENCIES AND VOLUNTEERS	2-20
40 MILE POINT LIGHTHOUSE PARK AND SOCIETY	2-20
GLAWE SCHOOL	
OCQUEOC OUTDOOR CENTER AND MICHIGAN STATE UNIVERSITY EXTENSION	
VILLAGE OF MILLERSBURG NEST TRAILHEAD	
ALPENA AREA CHAMBER OF COMMERCE	2-22
Presque Isle Conservation District	2-22
CHAPTER 3 – RECREATION INVENTORY	3-24
Introduction	3-24
PRESQUE ISLE COUNTY RECREATION FACILITIES	
BARRIER FREE ACCESSIBILITY	
40 MILE POINT LIGHTHOUSE PARK/GLAWE SCHOOL	3-25
THE GLAWE SCHOOL	3-27
OCQUEOC OUTDOOR CENTER	
Presque Isle County Building and 4-H Community Garden	3-31
MILLERSBURG TRAILHEAD FOR THE NEST	3-31
FLETCHER GILCREST PARK	3-33
RECREATION GRANT INVENTORY	3-33
STATE OF MICHIGAN RECREATION FACILITIES	3-35
Besser Bell Natural Area	
BLACK MOUNTAIN RECREATION AREA	
HAMMOND BAY STATE REFUGE HARBOR	
OCQUEOC FALLS STATE FOREST CAMPGROUND/RECREATION AREA	
Onaway State Park	
P.H. HOEFT STATE PARK	3-37

Table of Contents 2

Presque Isle State Harbor	3-38
ROCKPORT STATE RECREATION AREA	3-38
Shoepac Lake State Forest Campground	3-39
Thompson's Harbor State Park	3-39
Tomahawk Creek Flooding State Forest Campground	3-39
Tomahawk Lake State Forest Campground	
Presque Isle Conservation District	3-40
HERMAN VOGLER CONSERVATION AREA (HVCA)	3-40
ROGERS CITY	3-42
Onaway	3-43
VILLAGE OF MILLERSBURG	3-44
Presque Isle Township	3-44
VILLAGE OF POSEN	3-44
Posen Township	3-45
METZ TOWNSHIP	3-45
Inland Lake Access Sites	3-45
LAKE HURON ACCESS SITES	3-46
OTHER PUBLIC RECREATION FACILITIES	3-46
PRIVATE AND SEMI-PRIVATE RECREATION FACILITIES	3-48
TRAILS	3-50
FESTIVALS AND EVENTS	3-52
RECREATIONAL FACILITIES IN SCHOOL	3-53
US 23 HERITAGE ROUTE	3-53
CHARTER A DIAMBING PROCESS & RUBLIC INDUT METHODS	4.50
CHAPTER 4 – PLANNING PROCESS & PUBLIC INPUT METHODS	4-58
Schedule	4-58
Public Input	4-59
Online Recreation Survey Publicity	4-63
NOTICE OF SURVEY PUBLICATION PRESQUE ISLE ADVANCE, THURSDAY, APRIL 7, 2022	
NOTICE OF AVAILABILITY OF RECREATION PLAN FOR 30 DAY REVIEW & PUBLIC HEARING	4-68
Presque Isle County Planning Commission Recommendation of Adoption	4-69
Presque Isle County Board of Commissioners Resolution of Adoption	4-70
Minutes of the Presque Isle County Board Meeting (including Public Hearing)	4-72
COPIES OF SUBMITTAL LETTERS	4-78
CHAPTER 5 – GOALS & OBJECTIVES/ACTION PLAN	5-81
CHAFTEN 3 - GOALS & OBJECTIVES/ACTION FLAN	<u> </u>
GENERAL GOAL FOR RECREATION IN PRESQUE ISLE COUNTY	
IDENTIFIED OBJECTIVES	5-81
GENERAL BASIS FOR ACTION	
Basis For Capital Improvements	
US 23 HERITAGE ROUTE PROJECTS SPECIFICALLY FOR THE PRESQUE ISLE COUNTY TEAM	
Depression Era Sites	5-96

Table of Contents 1-3

APPENDIX	A-97
Presque Isle County Lakes, Rivers, & Streams	A-97
Presque Isle County 2022-2023 Budget Report	_ A-100
STATE OF MICHIGAN STRATEGIC FUND HISTORICAL PRESERVATION OFFICE	
PRESERVATION OFFICE OF MICHIGAN NATIONAL REGISTRY – STATE OF MICHIGAN PRESERVATION OFFICE	
PRESQUE ISLE COUNTY - MICHIGAN STATE UNIVERSITY 4-H EXTENSION COMMUNITY GARDEN IMPROVEMENTS	A-110
POST COMPLETION SELF-CERTIFICATION REPORTS (MDNR)	A-111
PRESQUE ISLE COUNTY RECREATION PLAN SURVEY RESULTS	
<u>FIGURES</u>	
FIGURE 1-1 Geographic Location Map	1-9
FIGURE 1-2: Locations of Sinkholes	 1-12
FIGURE 1-3: Presque Isle County Watersheds	
FIGURE 1-4 Scenic Views	1-17
FIGURE 2-1: Presque Isle County Organizational Chart	2-19
FIGURE 3-1: 40 Mile Point Lighthouse Park Map	3-28
FIGURE 3-2: Ocqueoc Outdoor Center Site Map	3-30
FIGURE 3-3: Herman Vogler Conservation Area Trail Map	3-42
FIGURE 3-4: Thunder Bay National Marine Sanctuary Atlas Map	3-48
FIGURE 3-5: Recreation Inventory Map	3-54
TABLE 3-1: Cultural & Historical Tourism Sites In Presque Isle County	3-55
FIGURE 3-6 Historic and Cultural Sites Map	
TABLE 5-1 Capital Improvements & Programs – Five Year Plan	5-82

Table of Contents 1-4

Recreation Plan

PRESQUE ISLE COUNTY, MICHIGAN 151 East Huron Avenue, Rogers City, MI, 49779

Presque Isle County Board of Commissioners

Carl Altman Lee Gapczynski Nancy S. Shutes, Michael Darga John Chappa

Presque Isle County Planning Commission


Fran Brink
James Zakshesky
Jerry C. Counterman
Jerry Browning
Gary L Wozniak
Patricia Augustine
Lester Buza
Dennis Budnick
Scott Schroeder
John Chappa

Assisted by:

Northeast Michigan Council of Governments 80 Livingston Blvd P.O. Box 457 Gaylord, Michigan, 49734 www.nemcog.org

Acknowledgement 5

Chapter 1



Community Description

Community Description 1-6

Chapter 1 – Community Description

Introduction

Because of the recreational character of Presque Isle County and the abundance of water and forest resources, the County wishes to formally plan for recreational facilities and activities. The County's last recreational plan was adopted in January 2017 and expired in December 2022. This document is an update to that plan, specifically for Presque Isle County.

As tourism is very important to the economic well-being of Presque Isle County, the County has provided recreational facilities and services to permanent and seasonal residents and visitors. Therefore, Presque Isle County intends to continue to expand and improve these facilities and services.

A major factor in the provision of any service is the question of how projects will be funded. One possible source of funding for recreation projects is through grants available from the Michigan Department of Natural Resources (MDNR). To become grant eligible for MDNR funding, a community must have an approved five-year recreation plan. Components of an MDNR-approved recreation plan include:

- Community Description
- ❖ Administrative Structure
- Recreation Inventory, including accessibility assessment and grant status report
- Natural Resource Inventory (Optional)
- ❖ Description of the Planning and Public Input Processes
- Goals and Objectives
- ❖ Action Program
- ❖ Plan Adoption & Supporting Documentation

Community Location and Transportation Links

Presque Isle County is located in the northeastern portion of Michigan's Lower Peninsula. A location map is provided in **Figure 1-1**. The County has a land area of about 678 square miles (approximately 433,928 acres), which includes 72 miles of shoreline. Roughly triangular in shape, the County's northeast edge borders Lake Huron. Most of the County is rural in nature and is characterized by low population density. The 2020 Census registered a County population of 12,982. The City of Rogers City is the County seat and the largest incorporated community with a population of 2,850. The City of Onaway has a population of 890, while the Villages of Millersburg and Posen have populations of 169 and 270, respectively. The 14 townships within Presque Isle County vary in population from Moltke (291 persons) to Presque Isle (1,698 persons). Census figures reflect the year-round population, but the County has many seasonal

Community Description 1-7

residents as well. Of the County's housing units 36.4 percent are for seasonal or recreational use, so the summertime population is much larger than in winter.

The County's geographic location is remote from the large urban areas of Michigan. From the County seat, it is a five-hour drive to Detroit, four hours to Lansing, and two and a half hours to the Bay City/Saginaw area. On the other hand, the recreation and resort areas of northern Michigan are in close proximity. Portions of Presque Isle County are well within an hour's drive of Mackinaw City and the Straits, Petoskey, Harbor Springs, Gaylord, Indian River, and Cheboygan.

Many County residents travel to work in the nearby regional employment centers of Alpena, Cheboygan, and Gaylord. Major transportation routes in the County are U.S. 23, serving the Lake Huron coast, M-65 and M-33 serving north/south traffic, and M-68 serving east/west traffic. Interstate 75 provides freeway access to the County. It is located 22 miles west of Onaway and 42 miles west of Rogers City.



FIGURE 1-1 Geographic Location Map

A Brief History of Tourism and Recreation in Presque Isle County

Tourism and recreation have been part of the fabric of Presque Isle County since the late 1800s. The Grand Lake area, located southeast of Rogers City along Lake Huron, was probably the first part of the County to actively solicit tourism businesses during the late 1800s, with several resort hotels being constructed along Grand Lake. Before the advent of good roads, tourist access was via steamboat from Lake Huron. The Fireside Inn and the Presque Isle Lodge, both dating from the early 20th Century, are examples of Grand Lake's early leadership in lake resort development.

The Black Lake area, near Onaway, also developed during the early 20th Century. Black Lake is part of Michigan's inland waterway system; a place of summer escape from the hot and crowded urban centers of southern Michigan. Huron Beach, along the northern Lake Huron shoreline, is an early example of recreational subdivision plat development. Further, the County's woods and waters have hosted private hunting camps and hideaways dating from the early part of the 1900s.

Lighthouses were also essential to Great Lakes navigation and early land settlement. Three lighthouses were built in Presque Isle County, and all remain intact as popular tourist attractions. The Presque Isle Lighthouse was built in 1840 and replaced in 1870; 40 Mile Point Lighthouse, north of Rogers City, was built in 1897. Monuments and museums exist in the County to preserve the community's maritime heritage and honor those who lost their lives in the many shipwreck disasters along the coast of Lake Huron.

Public forestlands are also a significant tourist and recreational attraction and are located throughout Presque Isle County. These public holdings are largely the result of tax-reverted private lands coming back to State ownership after the physical ravages of fire or the economic ravages of the Depression. The Depression era presented Presque Isle County with some unexpected treasures: two excellent examples of early state park development. During the Depression, the Civilian Conservation Corps (CCC) established the Black Lake CCC Camp (actually located at Ocqueoc Lake). From this base of operations, the CCC built significant recreation facilities at the then-new Onaway and Hoeft State Parks. Most of these Depression-era trail systems and park buildings are still in existence and have been determined eligible for inclusion on the National Register of Historic Places. The Black Lake CCC Camp itself still remains, now renamed the Ocqueoc Outdoor Center. Presque Isle County assumed ownership of the facility from the State in early 2004.

Nature Resources

It is the abundance and quality of natural resources that draw people to live and recreate in Presque Isle County. That same abundance of woodlands, wetlands, water, and wildlife drew pioneers here over 100 years ago and Native Americans here thousands of years ago. Today, public lands form a foundation of green space within the County. The public lands are connected by the green infrastructure of forests, wetlands, and open space on private lands.

Community Description 1-10

Topography and Soils

While the County consists of plains, rolling plains, and hilly lands, the variations in elevation are not extreme. The average elevation of Lake Huron is 580 feet above sea level, and the highest points in the County are 950 feet above sea level, located in Moltke, south Allis, and south Case Townships. The greatest local variations in elevations occur between the lake plain west of Rogers City and the Moltke highlands, in areas with numerous sinkholes, and within the lakes region associated with the upper Ocqueoc River.

The soil survey of Presque Isle County identifies soils where the karst bedrock is near the surface. One important feature of the regional bedrock is the occurrence of sinkholes and underground streams. As groundwater flows through cracks and fissures in the bedrock, the limestone gradually dissolves, and the openings are widened. Over a long period of time, underground caverns form and the ceilings become thinner. The ceiling collapses when it becomes too thin to support the weight above, thus forming a sinkhole. "Karst" is the scientific term used to describe a type of topography that is formed in dissolved limestone, dolomite, or gypsum and is characterized by sinkholes, caves, and underground drainage systems. Karst is also a term used to describe a very distinct terrain as well as the process by which it formed.

Karst features are present in several northern Michigan counties but are most prevalent and have the greatest number of exposed features in Presque Isle and Alpena Counties. As **Figure 1-2** shows, groupings of sinkholes are found on the Rockport property in Presque Isle Township and the Shoepac Lake area in Allis Township. In addition to providing an interesting geographic feature, sinkholes also can host unusual plant communities. The relatively moist terrain with bedrock at or near the surface and the partially subterranean shaded location provide an environment, which sustains vegetation not found in the surrounding surface areas.

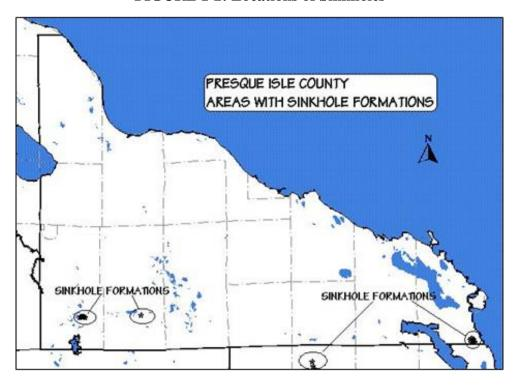


FIGURE 1-2: Locations of Sinkholes

Areas with these shallow soils have severe development constraints. Of particular concern is that bedrock aquifers are highly vulnerable to surface contamination from septic systems. Effluent from drain fields is treated as it percolates down through the soil. If there is a lack of filtration from the drain field to the bedrock, the effluent is not treated properly by the soil, and it will contaminate the bedrock aquifers with pathogens. In addition, sinkholes have been used as dump areas. The accumulation of refuse is especially dangerous, because of the direct connection to the groundwater, which usually exists in a sinkhole. Local action to protect and preserve sinkholes is recommended both on account of their scenic value and as a groundwater quality protection measure. A notable area within Presque Isle County is Mystery Valley Karst Preserve. Mystery Valley Karst Preserve contains one of the largest karst "collapse valleys" in the Great Lakes Region, along with many dramatic earth cracks and a lake that rises and falls, even disappearing at times. The Mystery Valley Karst Preserve is co-owned by the Michigan Karst Conservancy and the Michigan Nature Association.

Surface Water

Numerous lakes, streams, and swamps are found throughout Presque Isle County. In addition to these larger bodies of water, there are a substantial number of small ponds, kettle holes, and marshes. These smaller bodies of water are characterized by moderate seasonal water level fluctuations and various stages of vegetation encroachment. Many of the lakes and smaller bodies of water are interconnected by streams. According to the USDA Soil Survey, Presque Isle

Community Description 1-17

County has 89 inland lakes, 13 of which are 100 acres or larger. Black Lake, Grand Lake, and Long Lake are all over 2,000 acres in size. Other larger lakes include Lake Augusta, Lake Esau, Big Trout Lake, Lake Nettie, and Tomahawk Creek Flooding, each with surface areas of 250 acres or more. The soil survey shows 16,376 acres of surface water in the County. A descriptive list of Presque Isle County lakes and streams is included as **Appendix**.

There are three major watersheds in the County, which are all part of the Lake Huron drainage basin. The Black River/Black Lake watershed in the western portion includes the Upper Black River, Canada Creek, Tomahawk Creek, Stony Creek, and Rainy River. This surface water eventually empties into Lake Huron in the City of Cheboygan. The Ocqueoc River watershed drains the westcentral parts of the County and includes Lake Emma, Lake Nettie, Barnhart Lakes, and Ocqueoc Lake. The Thunder Bay River Watershed extends into the south-central part of the County. The North Branch of the Thunder Bay eventually empties into Lake Huron at the City of Alpena. There are numerous smaller coastal watersheds such as the Black Mallard River, Trout River, Swan River, Little Trout River, Grand Lake, and Long Lake Watersheds.



FIGURE 1-3: Presque Isle County Watersheds

Fish and Wildlife Resources

With over 300 miles of fishing streams and creeks, 89 inland lakes, and Lake Huron, the County has an abundance and variety of fish habitats. Brook, rainbow, and brown trout are established singly or in combination in streams. Lakes offer warm water fisheries such as walleye, northern pike, largemouth bass, smallmouth bass, and pan fish. Lake Huron is an excellent salmon and lake trout fishery; the Lake Trout population has had a particularly healthy resurgence in recent years.

Deer, rabbit, grouse, and woodcock are abundant in the County. Bear, coyote, bobcat, and turkey have small to moderate populations that are growing. A small portion of land in the southwest part of the County is home to the managed elk herd of the Pigeon River Country Forest. Wildlife is a

Community Description 1-13 resource that brings in hunters and tourists. October and November bring thousands of hunters to the County for small game hunting, bear, and bow season for deer, peaking sharply in mid-November with the opening day of deer rifle season. Birders are attracted to the Sunrise Coast Birding Trail along the Lake Huron coastline/US 23. This trail provides high-quality habitat for observing common and rare local and migratory birds.

Wetlands and Woodlands

Several sources that depict the presence of wetlands in Presque Isle County. These include the MIRIS Land Cover Inventory, National Wetlands Inventory, and Presque Isle County Soil Survey. Each source was developed independently, with different criteria, and therefore depicts the location and types of wetlands somewhat differently. The MIRIS Land Cover Inventory found forested wetlands to be the dominant wetland type in Presque Isle County. Wetland forest species include lowland conifers such as northern white cedar, black spruce, and eastern tamarack, and lowland hardwoods such as black ash, elm, balsam poplar, aspen, and red maple.

National Wetlands Inventory (NWI) maps were compiled by the U.S. Fish and Wildlife Service using color infrared aerial photography and ancillary data. This inventory classified more areas as wetlands than did the MIRIS land cover inventory but still found forested wetlands to be the most prevalent wetland type.

A COMPARISON OF SURVEYS

Michigan Resource Information System (MIRIS)

Forested Wetlands 87,071 acres
Shrub-Scrub Wetlands 10,335 acres
Emergent-Aquatic Wetlands 1,828 acres

National Wetlands Inventory Maps (NWI)

Forested Wetlands 124,462 acres
Shrub-Scrub Wetlands 14,790 acres
Emergent-Aquatic Wetlands 9,879 acres

Presque Isle County Soil Survey

Hydric Soils 137,535 acres
Soils with Hydric Inclusions 82,152 acres

In addition to the scenic characteristics of woodlands, forested areas provide a habitat for wildlife, protect the soil from erosion, and act as a buffer from noise on heavily traveled highways. State forestland encompasses approximately 24 percent of the total land area in the County. The most dominant forest type is aspen/birch. The next most prevalent forest types are lowland conifers (cedar, tamarack, and spruce) and lowland hardwoods (black ash, slippery elm,

Community Description 1-14

balsam poplar, aspen, and red maple). Other forest types include pine (red, jack, and white), oak (red and white), and northern hardwoods (sugar maple, American beech, and basswood).

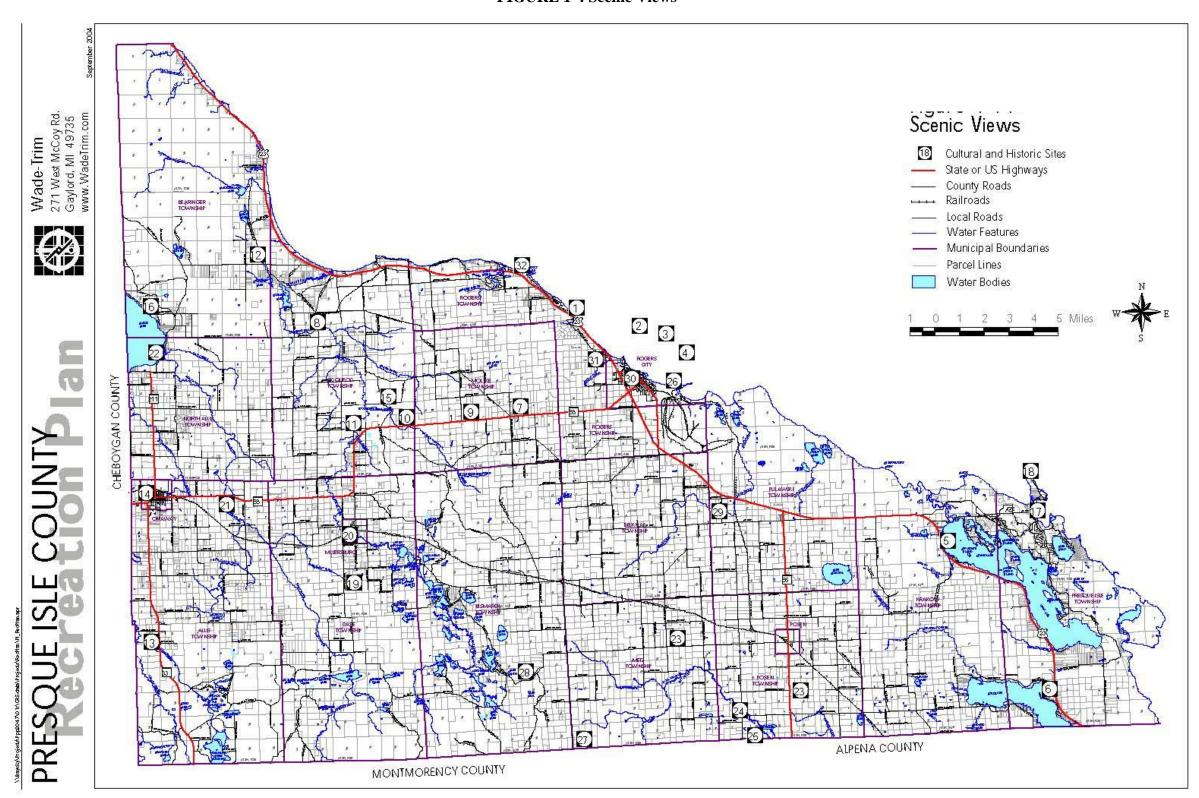
Scenic Views

Some of the most scenic views in northern Michigan can be seen from the roadways of Presque Isle County. Vistas such as Lake Huron, forest-covered glacial moraines, river valleys, marshes, hardwood and conifer forests, and farmlands are pleasing sights to travelers in the County. An informal viewshed analysis was comprised based solely on local knowledge, and is not intended to be all-inclusive, nor is it in any particular order of importance. Rather, it is provided to demonstrate the importance of such features and to recommend that they be protected and preserved. Refer to **Figure 1-4**.

- 1. U.S. 23 at Birchwood, between Rogers City and Hoeft State Park: views of Lake Huron, views of Rogers City, and Michigan Limestone Operations especially at night.
- 2. Lake freighters along U.S. 23.
- 3. Sunrise views over Lake Huron.
- 4. Lake Huron views anywhere along U.S. 23.
- 5. Views of Grand Lake from U.S. 23.
- 6. Sunset views over Long Lake from U.S. 23.
- 7. View of Lake Huron from M-68 at "Radio Hill".
- 8. North Ocqueoc Road at Ocqueoc River: beautiful valley, stone farmhouse.
- 9. M-68 at Curtis Road: hills, hardwood forests, and farms, especially in the fall.
- 10. Little Ocqueoc River at M-68 roadside park.
- 11. Ocqueoc River/Falls on Ocqueoc Highway.
- 12. View of large wetland on Town Hall Highway and Ocqueoc Lake Road: Mud Lake and C.R. 646.
- 13. M-33 at Tomahawk Creek: log cabin and valley.
- 14. M-68 in Onaway: Onaway Courthouse.
- 15. Underground river at Silver Creek Road.
- 16. Black Lake views from Bluffs Highway.
- 17. North Bay and Presque Isle Harbor from Grand Lake Road.
- 18. New Presque Isle Lighthouse from Grand Lake Road.
- 19. "Long Swamp" from Rainy Lake Road.
- 20. Ocqueoc River in Millersburg.
- 21. Rainy River wetlands at M-68.
- 22. Black Lake views from County Road 489.
- 23. Farmland views on County Road 634 west of Posen and M-65 south of Posen.
- 24. Elowsky Mill off Leer Road.
- 25. Mystery Valley of Leer Road.
- 26. View of Carmeuse quarry and Lake Huron from Business U.S. 23.
- 27. County Road 451 at county line: deer grazing in open fields.

- 28. Forest views on West County Road 634.
- 29. Valley view of Swan River at Swan River Road.
- 30. Abandoned Lake Huron shoreline in Rogers City residential areas.
- 31. Herman Vogler Conservation Area
- 32. 40 Mile Point Lighthouse.
- 33. Numerous elk viewing areas (not shown on the map.)
- 34. Seagal Point (not shown on the map)

FIGURE 1-4 Scenic Views



Community Description 1-17

Chapter 2



Administrative Structure

Chapter 2 – Administrative Structure

Presque Isle County Administration

The administration of recreational facilities and activities located in Presque Isle County is divided along jurisdictional lines. The Presque Isle County Board of Commissioners is the administrative body responsible for all county-owned, managed, and operated recreational facilities. As such, the final decision-making and fiscal responsibility for 40 Mile Point Lighthouse Park and Ocqueoc Outdoor Center are the County Board of Commissioners. This five-member Board consists of elected positions representing five political districts across the county. Elections are held in two-year increments every other November.

All decisions involving parks and recreation facilities in the County are deliberated by the Courthouse and Grounds Committee. Their recommendations are presented to the full Board of Commissioners for final consideration. Jurisdictional responsibilities of the Committee include Airport, Parks, Road Commission, Equalization & Footings, Building Authority, Courthouse, Jail, and Grounds. In its park administrative process, the Committee relies on input from the 40 Mile Point Lighthouse Society regarding the management and upkeep of 40 Mile Point Lighthouse Park and from Friends of the Ocqueoc for the administration of the Ocqueoc Outdoor Center.

The County Planning Commission, in accordance with the Michigan Planning Enabling Act (PA 33 of 2008), has the statutory authority to develop a county master plan and sub-area plans. The Planning Commission is also responsible for developing the county recreation plan. A Recreation Planning Subcommittee of the Planning Commission is responsible for coordinating the updates to the recreation plan and reports to the Planning Commission.

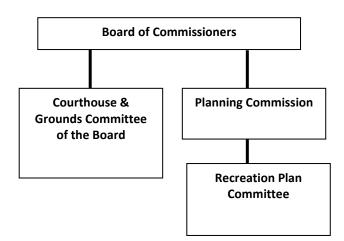


FIGURE 2-1: Presque Isle County Organizational Chart

Current Year & Projected Annual Budgets for Parks & Recreation

For the fiscal year 2022/2023, the total County budget is \$5,667,377. The County budgeted \$8,875 for the fiscal year 2022/2023 for their Parks and Recreation Fund with \$3,000 for building and ground maintenance; the remainder of this fund is used for supplies, utilities, regular operations, and garbage pickup costs of the 40 Mile Point Lighthouse.

In FY 2022/2023, \$16,900 was budgeted in the County's Ocqueoc Outdoor Recreation Fund, which has \$6,750 allocated for ground and building maintenance at the Ocqueoc Outdoor Center. Additional allocations are made on an as-needed basis for specific projects or sites.

The County's budget for FY 2023-24 may fluctuate from its current state from year to year.

The responsibility for the administration of the County budget is through the offices of the County Clerk and the County Treasurer, both elected positions. The administration of grant programs is also the responsibility of those offices, although other departments or organizations may assist, as needed. The County is responsible for any grant-required matching funds. Matching funds may include volunteer labor and donated funds and materials. County budget reports pertaining to the funds described above are included in **Appendix**.

Partnerships with School Districts

Presque Isle County is not officially associated with the five local school districts (Onaway Area School District, Rogers City Area Schools, Posen Consolidated School District, Hillman Community School District, Alpena Public Schools, and Cheboygan Public School District) or their recreational facilities. However, MSU Extension's Presque Isle County Office coordinates some educational programming with local schools, and the Ocqueoc Outdoor Center is often used for school group outings or 4H youth camps.

Relationships with Public/Private Agencies and Volunteers

40 Mile Point Lighthouse Park and Society

The 40 Mile Point Lighthouse has a onsite caretaker that handles day to day operations. The 40 Mile Point Lighthouse Society is a not-for-profit organization established in the mid-1990s after Presque Isle County assumed ownership of the site. The Society is funded by the sale of memberships, donations, and gift shop revenues. There is no admission charge at the park or entry fee into any of the park buildings, but donations are always accepted.

Over the years, the Society has been largely responsible for overseeing the improvements made to the Keeper's House, the tower, and many other park amenities. It fully expects to continue to actively manage, restore, and improve all of the facilities at this park. The Society has been able to leverage a remarkable amount of volunteer labor and donated materials from its members. In 2000, Presque Isle County received a \$112,542 Clean Michigan Initiative Lighthouse Grant (administered by Environment Great Lakes and Energy) to preserve all of the buildings in a

historically correct manner. The County paid the local match of \$37,514 and the Society provided all of the volunteer labor. Activities included minor repairs, painting, and basic improvements to the museum; correction of drainage problems; replacement of picnic tables and the installation of playground equipment.

The Society supported the expansion of the Huron Sunrise Trail from Hoeft State Park to 40 Mile Point Lighthouse, making the park accessible by non-motorized trail to Rogers City. The trail extension has been a great asset for the site.

Additionally, the Society offers a "guest lighthouse keeper" program, which permits people to live in their RV (in the designated campground) for a minimum of two weeks. In exchange, the "keepers" pay a small fee and are responsible to greet visitors, give tours, work in the gift shop, and perform minor routine housekeeping duties as needed.

Glawe School

In addition to county funding to acquire and relocate the one-room school building in 1999, the Glawe (pronounced "GLOVE-ee") School Committee, a non-profit organization, has been instrumental in providing volunteer support for administration, staffing, and improvements. The building's interior and exterior were repainted, and electricity was installed. The original school bell and doors were recovered and installed. Several desks and other appropriate furnishings have been installed. There is no heat or water in the building, so it is only open from July 4th through Labor Day. Because of limited staffing, there are no regular visiting hours. When the flag is flying, the school is open. There is no charge admission for entrance but gladly accepts monetary donations. Additional financial support for improvements came from the "Communities First Fund", a charitable trust of Presque Isle Electric and Gas Co-operative. The committee has recently dissolved and the Glawe School now falls under the 40 Mile Lighthouse Society. The County does not make routine allocations for the Glawe School but responds to requests for specific needs. The society has continued the process of collecting artifacts and photographs associated with this school and other one-room schools.

Ocqueoc Outdoor Center and Michigan State University Extension

Michigan State University Extension handles reservations for rental at the Ocqueoc Outdoor Center and answers various questions for persons seeking information.

The Board of Commissioners has supported funding for the facility since acquiring the Ocqueoc Outdoor Center and the Board has allocated \$6,750 for the fiscal year 2022-2023 for maintenance and improvements. The Ocqueoc Center has a groundskeeper to assist with the maintenance of the facility.

A volunteer group called "Friends of the Ocqueoc Outdoor Center" has formed to discuss goals, formulate promotional plans, prioritize upgrades, and projects. Currently, the County and the Friends group are seeking MDNR funding for upgrades and projects of the property and has been recognized by the National Register of Historic Places.

Village of Millersburg NEST Trailhead

Presque Isle County was responsible for overseeing the development of the Millersburg Trailhead on the North Eastern State Trail (NEST) in 2012; the County was then reimbursed for the cost of development from a Michigan Natural Resources Trust Fund Grant that was awarded to them for the project. The County also currently leases the land on which the trailhead is located from the Village of Millersburg (Village). In return, the Village is responsible for the operation and maintenance of the trailhead facilities, at an approximate cost of \$4,000 annually.

Alpena Area Chamber of Commerce

In March 2014 the Presque Isle County Board of Commissioners teamed up with Target Alpena and the Alpena Chamber of Commerce to work with the local EDC/CDC Board to help support multi-county economic development efforts.

Presque Isle Conservation District

Presque Isle County provides an appropriation to the Presque Isle Conservation District (totaling \$12,500 from the County's General Fund in FY 2022-23). The Presque Isle Conservation District owns the Herman Vogler Conservation Area; therefore, Presque Isle County provides financial support for this facility through the Conservation District. Additionally, appropriated funds from the County are used to cover the cost of the Soil Erosion and Sedimentation Control Program established through the Environmental Protection Act (Part 91).

Chapter 3



Recreation Inventory

Chapter 3 – Recreation Inventory

Introduction

Existing recreation facilities owned and/or operated by Presque Isle County are described in detail in this chapter, followed by descriptions and lists of other recreational facilities in the County, based on ownership. **Figure 3-5** at the end of the chapter illustrates the location of the most commonly used properties.

The methods used by NEMCOG staff to compile this recreational inventory include site visits (as required), information provided by State and local government agencies, "Friends" volunteer groups, local Chambers of Commerce, and other online information sources. Compiled information from the previous recreation plan was compared to existing information to ensure consistency and/or accuracy.

Presque Isle County Recreation Facilities

Presque Isle County either owns or maintains the following properties, which are currently being used for recreational purposes.

Barrier Free Accessibility

Creating a park system that is safe, accessible, and usable to all individuals, including those with disabilities is essential. A grading system has been developed by the Michigan Department of Natural Resources (DNR) to easily identify those parks and facilities which are most and least handicap accessible and usable, based on ADA guidelines. The accessibility grading system uses a five-point system ranging from one (none of the facilities/park areas meet accessibility guidelines) to five (the entire park was developed/renovated using the principles of universal design.

The Americans with Disabilities Act (ADA) compliance assessment of Presque Isle County parks was conducted during the fall of 2022. The assessment consisted of a visual inspection of each park regarding the access and circulation of the park facilities. As noted in the inventory below, some of the parks do not meet all criteria for handicap accessibility. Presque Isle County is dedicated to continuing its efforts towards improving accessibility at each of its parks when improvements are made. This includes accessible parking, paths, restrooms, activity areas, amenities, and signage.

MDNR Accessibility Grading System for Parks and Recreational Facilities

- 1. None of the facilities/park areas meet accessibility guidelines.
- 2. Some of the facilities/park areas meet accessibility guidelines.

- 3. Most of the facilities/park areas meet accessibility guidelines.
- 4. The entire park meets accessibility guidelines.
- 5. The entire park was developed/renovated using the principles of universal design

40 Mile Point Lighthouse Park/Glawe School

7323 US-23 South, Rogers City **Type:** Special Use Facility

Service Area: Northeast Michigan

Barrier-Free Accessibility: 2 - some of the facilities meet accessibility guidelines

More than 20 acres and all historic buildings, except the lighthouse and 2.4 acres surrounding it, were conveyed to Presque Isle County in 1972 by the Bureau of Outdoor Recreation under the "Legacy of Parks" program. When the lighthouse was declared surplus and assigned to the Administrator of General Services for disposal, the application was made to have the property conveyed to the County. The U.S. Government conveyed ownership of the lighthouse and the 2.4 acres to the County in November 1998. The County has committed to the upkeep and preservation of the light station and park for over 25 years and will continue to do so. At this time, the Coast Guard is only responsible for maintaining the automated light. The lighthouse has been on the National Register since 1984 and is a Sweetwater Trail site. A historic marker exists on the site.

The lighthouse museum is operated by the non-profit 40 Mile Point Lighthouse Society and is open to the public from Memorial Day weekend to mid-October. Hours of operation for the museum/gift shop/outbuildings and Calcite Pilot House are Tuesday — Saturday 10 am to 4 pm and Sunday from Noon to 4:00 pm. However, the park is open to the public year-round, from 8 am to sunset, with restroom facilities available in summer only. More discussion on the park administration is found in Chapter 2, Administration. Funds are generated from 40 Mile Point Lighthouse Society membership dues, gift shop sales, and donations, and are also allocated in the Presque Isle County annual budget.

Features of the site include:

- Light tower with working Fourth Order Fresnel lens set on an 1872 collar—Visitors may climb the tower during hours of operation and is not barrier-free.
- Light keeper's house, two-story mirror image duplex—it originally provided dwellings for the keeper's family and the assistant keeper's family. One side of the light keeper's house is now occupied year-round by a caretaker. The other side houses a maritime museum. Much of the museum side of the building has been restored to as near original condition as possible, with original furnishings and housewares. A display case at the base of the lighthouse tower showcases archeological findings of historic residential belongings/rubbish, unearthed from a "dig" conducted on-site by Central Michigan University students. Because of the original architecture, the building is accessible only by steps.

- Bunkhouse/barn— The post and beam constructed building was the original bunkhouse for workers when the tower and keeper's house were being built. At one point it was used as a barn. It is now used as a gift shop. The building is on ground level and is not barrier-free – a step is required to enter the structure.
- A modern storage barn and chicken coop are located north of the Keeper's house/lighthouse tower.
- Fog Signal Building is now an enclosed pavilion with picnic tables, benches, and electricity. With the exception of a non-accessible door entry handle, the building has been made barrier-free with an entrance ramp. Adjacent to the building is a playground with swings, grills, and horseshoe pits.
- Restrooms/changing rooms—not completely barrier-free/ accessible.
- Enclosed pavilion with removable windows (has a stage and electric outlets) and two vault toilets—Barrier-free accessible and open to the public.
- Two brick privies—Original site buildings; open to the public.(viewing only)
- Brick oil house—Original site building; not open to the public.
- Pilothouse from the *Calcite* (built in 1912 and de-commissioned in 1961) is completely furnished and equipped for the period and is open when the museum is open.
- Lifeboat from the Calcite.
- Kiosk information center.
- 1905 shipwreck remains of the steamer *Joseph S. Fay* on the beach steps to the beach are not barrier-free.
- Walking trails and wooded natural areas.
- Abandoned shoreline dunes from glacial Lake Huron.
- Swimming beach.
- International Shipmasters Association Memorial.
- Paved entrance with one-way loop.
- Guest keeper campsites (no dumping station).
- Huron Sunrise Trail 11.1 mile long paved trail that links 40 Mile Point with Rogers City.

A site map of the park is shown in **Figure 3-1**.





Views from the Lighthouse Tower







Lighthouse Tower



Joseph S. Fay shipwreck



Enclosed Pavilion



Keeper's House

The Glawe School

The one-room school (pronounced *GLOVE-ee*) was moved to the 40 Mile Point Lighthouse Park site in 1999. Presque Isle County accepted the building from Trinity Lutheran Church when the church was undergoing an expansion project. Originally log construction with wood clapboard siding, the school was built in 1885 in Ocqueoc Township and was in service until 1960. Grades 1-8 were taught in the one-room school. Photographs and artifacts pertaining to one-room schools are being collected and will be on display. Since there is no heat in the building, visitors may enter the school from July 4th to Labor Day; the building is staffed and open when the flag is out. The 40 Mile Point Lighthouse Society, a non-profit organization, is working with the County to restore and preserve the school.



Glawe School

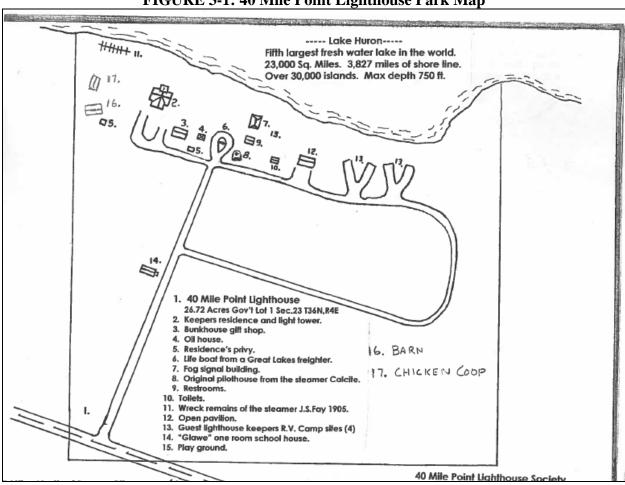


FIGURE 3-1: 40 Mile Point Lighthouse Park Map

Ocqueoc Outdoor Center

7142 Ocqueoc Lake Road, Millersburg, MI 49759

Type: Special Use Facility

Service Area: Northeast Michigan

Barrier-Free Accessibility: 2 - some of the facilities meet accessibility guidelines

Presque Isle County acquired this 18-acre site in April 2004 the from Michigan Department of Natural Resources when the agency was considering the demolition of the buildings. The site, located on Ocqueoc Lake, was deeded to the County with a reverter clause stating that the facility would be used for recreational purposes or be returned to the State. The facility was first built and used as a Civilian Conservation Corps (CCC) camp during President Franklin Roosevelt's time in office. During that time, it was called "Camp Black Lake" named after the surrounding state forest area. The site is currently rented as a group camping and meeting facility. Eight of the original CCC camp buildings remain and two newer buildings have been added to the site. The "Friends of the Ocquoec Outdoor Center" has met to set goals for the property including how to promote usage and priority of upgrades. The Ocqueoc Outdoor Center received the

National Register of Historic Places listed status as Camp Black Lake on April 4, 2021. A copy of the National Register of Historic Places and supplemental materials are included in the **Appendix**.

While open to the public, this recreation facility can also be rented out for camping/group use by contacting the MSU Extension Office.

Features of the Ocqueoc Outdoor Center include:

- <u>Former caretaker residence</u>— This building is planned to be renovated into a health station to help assure the safety of visitors and provide for a more historically accurate context.
- <u>Two bunkhouses</u>—Equipped with bunk beds and mattresses, the buildings can sleep 77 campers. The interior has received new paint, and new doors were installed. The bunkhouses have been renamed "White Pine" and "Old Oak". They are on ground level and are barrier-free. Air conditioners are available in each bunkhouse.
- <u>Bathroom facilities</u>—Shower and restroom facilities are located in a separate building near the bunkhouses. The shower building was renovated with new paint, barrier-free sinks/vanity tops, and low-flow toilets; in 2010, new showers were installed.
- <u>Dining room/kitchen</u>—To make the dining room ready for use, the interior was thoroughly cleaned and painted and furnished with new chairs and tables in 2004. It is accessible. The building has recently received (2018-2022) several improvements, such as upgraded appliances, the stocking of utensils, the addition of a restroom, and the repair of the porch, foundation, and entry door/screen. Groups using the camp furnish food and cook. The kitchen/mess hall can seat 84 and has two commercial ranges, two refrigerators, commercial sinks, preparation space, a walk-in cooler, and a dry storage area.
- <u>Classroom building</u>—The interior of this building was renovated and is ready for year-round use, with 12 tables (6 for each side) and chairs. The building was renamed the Simon Yarrett Classroom, in honor of the gentleman who resided at and cared for the camp for more than 40 years.
- <u>Counselor's Building</u>—This building is currently used for housing chaperones for youth camps, as well as general housing for any camp users.
- <u>Outdoor platform/chapel overlooking the lake</u>—Suitable for weddings (reception in the dining room) and meditation.
- <u>Craft Garage</u> the craft garage has recently been repaired. The Center is working to outfit the craft garage with woodworking equipment and furnishings.
- Lakeside seating (needs to be restored).
- Small beach and two docks.
- Picnic tables—Donated by Harrisville State Park.
- Log Cabin with classroom built by Onaway Log Cabin class.
- Basketball area
- Archery/shooting range
- Signs have been placed at the entrances (by the Road Commission).







Bunkhouse

Barrier-free ramp

Window







Kitchen

Kitchen

Dining Hall







Dock

Log Cabin with Classroom

Classroom in Log Cabin





Presque Isle County Building and 4-H Community Garden

Type: Special Use Facility

Service Area: Presque Isle County

Barrier-Free Accessibility:

Presque Isle County Building: 4 – meets accessibility guidelines

Community Garden: NA

The Presque Isle County Building contains offices for county facilities as well as the courts. The 4-H Community Garden is located across the street from the Presque Isle County Building, adjoining the County's MSUE office on E. Huron Avenue. The purpose of the project is to engage youth (ages 5-19) to learn life skills including planning and organizing, decision-making, the wise use of resources, healthy lifestyle choices, self-motivation, teamwork, community service, gardening, and construction. Participants learn to harvest, prepare, and eat the food they raise and learn how to use tools to build garden beds and compost bins. The garden was removed in 2022 for a planned 3 phase redesigned community garden in the future. However, prior to 2022 the garden consisted of nine raised garden beds, a storage shed, and a large plastic storage bin, which is used to store rainwater for a drip irrigation system. Woodchips and grass surround the garden beds. Materials are stored on site that will be used to build a pedestal to hold the storage bin to gravity-feed the drip irrigation system. The redesigned community garden is planned to have a pergola, concrete pad and pavers, tree plantings, rain water collection and irrigation, pollinator plants, herbs, native plants, and raised bed. See **Appendix** for anticipated scheduled phases.





The 4-H Youth Community Garden

Millersburg Trailhead for the NEST

Located East of Main Street, between Veterans Drive and Luce Street, in the Village of Millersburg

Type: Regional Park

Service Area: Presque Isle County and Northeast Michigan

Barrier-Free Accessibility: 5 – The facility meets the Principals of Universal Design

Presque Isle County was responsible for overseeing the development of the Millersburg Trailhead on the North Eastern State Trail (NEST) in 2012; the County was then reimbursed for the cost of development from a Michigan Natural Resources Trust Fund Grant that was awarded to them for the project. The County also currently leases the land on which the trailhead is located from the Village of Millersburg (Village). In return, the Village is responsible for the operation and maintenance of the trailhead facilities. The trailhead adjoins the recently renovated Millersburg Historical Building.

A large, covered shelter houses the restrooms, picnic tables, and faux-log, fire-resistant seating around an open fire pit. Other features include paved parking for vehicles, a large grass/gravel parking area for snowmobiles, interpretive signs, bike racks, a drinking fountain, a skating rink, benches, trash cans, and concrete pathways connecting the site elements. The facility is open year-round except during extremely cold weather when the restrooms are closed to protect water pipes from damage.









Fletcher Gilcrest Park

NOTE: This park is <u>not</u> a county-owned facility but is included for informational purposes only.

Type: Community Park

Service Area: Presque Isle County

Barrier-Free Accessibility: 1 - none of the facilities meet accessibility guidelines

Fletcher Gilcrest Park, located on Grand Lake and owned by the Presque Isle County Road Commission, contains a boat ramp and parking area. In addition, a pavilion was built by the Grand Lake Sportsmen's Club and Presque Isle Corporation in conjunction with the Presque Isle County Road Commission and was dedicated in August 1998. The pavilion is convertible from open air to closed. While the pavilion floor is at ground level, no paved walkway exists between the parking lot and the pavilion. In addition, pit toilets are available which are not barrier-free. A small storage shed is also located on the property. In the winter, a free fishing derby is held at the park with prizes available in the pavilion.







Boat Ramp

Pavilion

Pit Toilet

Recreation Grant Inventory

Presque Isle County has received three recreation grants from the MDNR, descriptions of which are provided below. The required Post Completion Self Certification (PCSC) Reports are included in the **Appendix**.

PROJECT TITLE: Ocqueoc Outdoor Center Renovation (Camp Black Lake)

PROJECT NUMBER: Michigan Trust Fund Grant

PROJECT YEAR: 2017

GRANT AMOUNT: \$73,300.00

PROJECT DESCRIPTION: Renovation of the historic garage building at the Ocqueoc Outdoor Center (OOC). The building will be converted to a workshop space for hosting classes pertaining to outdoor recreation and environmental education, and storage for recreational and grounds equipment. The historic character of the building will be maintained through efforts to repair and restore the original handcrafted doors and windows. A new ADA accessible concrete porch and ramp entrance to the building will be constructed. The OOC is a former Civilian Conservation Corps Camp from the 1930's. The site is currently rented as a group camping and meeting facility, in partnership with MSU Extension. Eight of the original CCC camp buildings remain, which are in various stages of repair/renovation, and two newer buildings have been added.

PROJECT TITLE: Millersburg Historic Depot Regional Trailhead Development **PROJECT NUMBER:** Michigan Natural Resources Trust Fund TF 10-035

PROJECT YEAR: 2010 (awarded in 2011)

GRANT AMOUNT: \$492,100

PROJECT DESCRIPTION: In April 2011, Presque Isle County applied for and received a grant from the Michigan Natural Resources Trust Fund to develop a year-round regional facility to serve the North Eastern State Trail (NEST) in the Village of Millersburg. It is located adjacent to the Millersburg Historic Train Depot Museum, a project completed by the Millersburg Historical Society. This project was completed in 2012, with a dedication in January 2013. The project scope consisted of a restroom/pavilion structure, fire pit, paved parking, reinforced lawn area for snowmobile parking, paved walkways connecting site elements, landscaping, lighting, and historic interpretive signage along the trail. A skating rink that can be used for ice skating or roller skating is also included. The project scope originally included a fishing/overlook platform where the trail crosses the Ocqueoc River. However, that part of the project was unable to be completed as the bridge needed replacement; the MDNR bridge reconstructed was completed in time for the 2016-17 snowmobile season. The trailhead facilities are well-maintained and in excellent condition. The MNRTF grant recognition plaque is displayed inside the pavilion.

Presque Isle County owns the trailhead property. On June 24, 2011, a lease agreement was executed between Presque Isle County and the Village of Millersburg for the subject premises to maintain, operate, improve, and develop a trailway facility. This lease agreement was amended on November 29, 2011, whereby the Village of Millersburg, at their expense, shall maintain the building and grounds including mowing, snow shoveling, plowing, and janitorial services, keep the premises in good repair and be responsible for locking and unlocking the bathroom facilities. This lease agreement, for \$1.00 per year, is for a 20-year term ending on July 31, 2031. The restrooms are open year-round, except during extremely cold weather conditions, to prevent damage to the water lines. The approximate cost for the Village's regular maintenance at the facility is \$4,000 per year.

The Millersburg Trailhead Surface Use lease between the MDNR Forest Management Division and Presque Isle County was executed by the County on November 29, 2011. This lease agreement, for \$0.00 per year, authorizes the County to maintain the premises (via contract with the Village, as described above) as a trailhead facility and trail segment for the NEST. The lease is for a 20-year term, ending at midnight on November 28, 2031, or a later date as provided in paragraph 7 of the lease agreement. The beginning and ending lease term dates may be altered by mutual written consent to reflect the actual date of occupancy.

PROJECT TITLE: Forty-Mile Point Lighthouse **PROJECT NUMBER**: Bond Fund BF 89-202

PROJECT YEAR: 1989 GRANT AMOUNT: \$54,563

PROJECT DESCRIPTION: Development of the [at that time] County's only park facility, with modern restrooms, and museum renovation. Scope items included: bathhouse roof, drain field, erosion control, a furnace for the museum, main structure roof, museum access ramp, parking lot, museum building renovations, pavilion, restrooms, septic tank, sidewalks, structural brick pointer, and well.

All improvements (that could reasonably be observed) appeared to be functional and in good working condition. Minor maintenance (painting, repairing exterior foundation cracks, etc.) appeared to be needed.

PROJECT TITLE: Presque Isle County Park (40-Mile Point Lighthouse) **PROJECT NUMBER**: Land and Water Conservation Fund 26-00293

PROJECT YEAR: 1970 GRANT AMOUNT: \$5,000

PROJECT DESCRIPTION: Development of 24 acres of land to include a picnic area, water system,

parking, toilet facilities, and renovation of two existing buildings into change houses.

All improvements (that could reasonably be observed) appeared to be functional and in good and working condition. Minor maintenance (painting, etc.) appeared to be needed. The LWCF recognition plaque is clearly displayed on the exterior of the Fog Signal Building, near the restrooms/change house structure.

State of Michigan Recreation Facilities

The Michigan Department of Natural Resources (DNR) administers state parks, state forest campgrounds, harbors/marinas, certain public access sites, trail facilities, and multi-use trails on state forest lands. Other public access sites and roadside parks along U.S. 23 are owned by the State but are maintained by the Presque Isle County Road Commission. In Presque Isle County, the very active Presque Isle Sno-Trails Club, in conjunction with the DNR, maintains and grooms 132 miles of snowmobile trails during the December 1 through April 1 winter season.

Besser Bell Natural Area

This 134-acre tract, maintained by the MDNR, is located in the southeastern portion of Presque Isle Township along more than 4,000 feet of Lake Huron shoreline at False Presque Isle Harbor. The site is the location of the abandoned lumbering era Village of Bell, whose peak population in the 1880s was 100. The Bell Cemetery, where approximately 30 burials occurred, was restored and rededicated in 1989. A stand of virgin pine is located on the site and is maintained as a memorial to the lumbermen who spared the trees. The one-mile foot trail to a small lagoon is used for hiking, snowshoeing, cross-country skiing, and other non-motorized recreational activities.

Black Mountain Recreation Area

This area located in both Presque Isle and Cheboygan Counties offers a wide variety of outdoor activities in a forested setting. Known regionally for its multi-use offerings, the area features:

- Hunting
- Fishing
- 30 miles of trail that is designated as the Black Mountain Pathway. 30 miles of this trail are open for hiking, including a 1.3-mile barrier-free, paved pathway with forest scenery and trail-side shelters. 20-25 miles of the trail are groomed for cross-country skiing and are maintained by the Black Mountain Nordic Ski Club. 30 miles of the trail system are also open to equestrian riding. Vault toilets are available.
- Snowmobile No. 99 runs through this site.
- The 74.1-mile Black Lake Trail & Route and Bummers Roost Trail run through this site, which is open for motorcycling and ORV use.

Hammond Bay State Refuge Harbor

Located in north Bearinger Township, this site was originally developed to provide a safe harbor from Lake Huron storms. This certified "Clean Marina" also provides seasonal and transient boat slips in addition to the following amenities:

- Recently updated comfort building
- Barrier-free restrooms/showers
- Electricity, water, pump-out
- Gasoline/diesel

- Boat launch
- Dog run
- Grills, picnic tables, and ice
- 15 boat slips

Ocqueoc Falls State Forest Campground/Recreation Area

This 15-site rustic campground is located in south Ocqueoc Township on the Ocqueoc River. Site features and activities include:

- Rustic camping—vault toilets and potable water from hand pump well.
- Wildlife viewing
- Fishing
- Picnic area with tables and grills
- Hiking, cross-country skiing and mountain biking are permitted on the 6-mile Ocqueoc Falls
 Bicentennial Pathway on site, which features view of Ocqueoc Falls, the largest waterfall in
 the Lower Peninsula.
- An accessible walking trail runs between the falls' overlook area, parking lot, and the campground, and family and friends can enjoy a picnic with accessible picnic tables and grills at the overlook. Visitors can access the water using either a recycled plastic decked ramp or a set of tiered rocks.
- The access routes to the river corridor are intended to provide users a choice in how they access the shoreline that fits their ability and desire for adventure. A recycled plastic decked

ramp that complies with Americans with Disabilities Act design requirements provides the easiest route of travel to the river. Other access routes utilize natural rock tiers placed to offer a variety of climbing challenges.

• One of the climbing routes provides transfer stations at the top and bottom of the bluff so an individual with mobility impairments may transfer out of their wheelchair to start their climb.

Onaway State Park

One of the State's oldest parks, it was dedicated in 1921 and contains buildings constructed during the CCC period. Located on the southeast shore of Black Lake, the park covers 158 acres of generally rustic land. Park amenities and activities include:

- Modern full-service campground—82 sites, closed during the winter. Modern, accessible restrooms.
- Modern enclosed rentable pavilion with fire place
- Shoreline Camper Cabin sleeps 6, available for rent from April November.
- Swimming beach.
- Boat launch/dock.
- Fishing
- Children's playground.
- Day-use picnic area—tables and grills.
- Rental canoes, kayaks, and rowboats available.
- Biking—allowed on park roads, but not on the nature trail.
- Hiking or cross-country skiing—three-mile nature trail.

P.H. Hoeft State Park

This heavily wooded, 300-acre park is located five miles northwest of Rogers City and includes one mile of sandy Lake Huron shoreline. Like Onaway State Park, Hoeft was one of the early state parks. The land was donated by Mr. Hoeft in 1922. Portions of the park are listed within the National Registry. Park amenities and activities include:

- Modern full-service campground—143 sites and 1 mini cabin, closed during the winter months.
- Group-use camping area.
- A modernized, 1920s Sears & Roebuck lodge that can sleep up to 8; open for rent year-round.
- Hunting—about one-half of the park is open for hunting on the west side of US-23.
- Children's playground.
- Swimming beach/beach house—one for day-use and one for the campground.
- Two volleyball pits
- Two horseshoe pits
- Day-use picnic area—tables, fire pits, and grills.

- Log and stone picnic shelter/lodge—built by the CCC and listed in the National Register, provides a view of the lake and is available on a first-come, first-served basis or by reservation.
- Biking—Huron Sunrise Trail from the park's day-use area to and through Rogers City.
- Hiking/cross-country skiing—4 ½ mile trail runs through the park and along the Lake Huron shoreline.
- Metal detecting
- Michigan State Park Explorer Program

Presque Isle State Harbor

After nine years of development, construction, and expansion, the MDNR boating facility at Presque Isle Harbor was completed in 1998. Early development and construction phases included the construction of a jetty and break wall to protect the harbor and its users. The breakwall features a long concrete walkway with a safety railing and a fishing platform near the far end. Both are handicapped accessible and provide outstanding harbor views.

The next phase consisted of the removal of existing docks, dredging of the boat harbor and entrance, installation of shore protection, and installation of a permanent launch ramp, entrance lights, and a sound signal. The harbormaster facility and comfort stations were constructed and fuel service for boaters was provided during this phase.

Two floating piers were installed providing 80 slips for transient boaters. The facility was opened on July 1, 1992 and was formally dedicated on August 11, 1992. A third and final pier was added in 1998, providing an additional 40 slips. Amenities include:

- Clean Marina Certified
- Barrier-free restrooms/showers and laundry
- Electricity, water, pump-out
- Gasoline, diesel
- Boat launch

- Fishing pier
- Dog run
- Grills
- Swimming beach—shallow, warm water, sandy beach.

Rockport State Recreation Area

About half of the 4,237 acres of this State Rec Area is located in the southeast corner of Presque Isle Twp.; the remainder is located in southerly adjoining Alpena Twp. in Alpena County. Features include a series of unique sinkholes, deep water-protected harbor, a 300-acre old limestone quarry, a boat launch, a picnic area, and a vault toilet. Activities include bicycling, skiing, fishing, hunting, hiking, wildlife watching, and snowmobiling. The Besser Natural Area (described previously) is also located here.

Shoepac Lake State Forest Campground

Located in south Allis Township adjacent to Shoepac Lake, the rustic campground offers 28 sites for tent or small trailer use. The natural limestone topography (karst) of the area creates an interesting line of sinkholes, which can be explored along a hiking trail. Site features and activities include:

- Rustic camping—barrier-free vault toilets and potable water from a hand pump well.
- Sinkhole viewing
- Swimming beach
- Fishing
- Hiking and mountain biking at the 2 ½ mile sinkhole trail on site and the High Country Pathway that passes through the site.
- Atlanta ATV Trail—one mile south of the site.
- Boat Launch
- Day-use picnic area
- Mountain biking
- Birding

Thompson's Harbor State Park

Situated on Lake Huron in northern Krakow Township, this undeveloped park features more than 5,000 acres and 7 ½ miles of Lake Huron shoreline. The site is home to the endangered Dwarf Lake Iris. There are no structures on the site, but visitors may participate in the following activities:

- Hunting
- Nature viewing
- Boat Launch
- Fishing
- Biking—on existing roads only
- Hiking/cross-country skiing on 6 miles of trail
- Two rustic cabins- the Cedar Haven (Universally Accessible) and Stone Path will sleep up to 6 persons with two sets of bunk beds and a pull-out couch. Each has a gas stove and lanterns, outdoor hand pumps, and vault toilets.

Tomahawk Creek Flooding State Forest Campground

This 47-site rustic campground is located in south Allis Township about one mile south of Shoepac Lake State Forest Campground. Site features and activities include:

- Rustic camping for tents and trailers; barrier-free vault toilets; potable water from hand pump well.
- There are two campsites, each with their own boat launch: on the northwest shore (West Unit) and on the northeast shore (East Unit)

- Fishing
- Picnic area
- Wildlife viewing
- Hiking and mountain biking at the 2 ½ mile sinkhole trail, located one mile north, and the High Country Pathway which passes through the site
- Atlanta ATV Trail—nearby

Tomahawk Lake State Forest Campground

Also located in south Allis Township, this rustic campground is situated adjacent to Tomahawk Lake and consists of 26 sites for tent and small trailer use. Site features and activities include:

- Rustic camping—barrier-free vault toilets and potable water from hand pump well.
- Fishing
- Boat launch
- Swimming beach
- Wildlife viewing
- Hiking and mountain biking on the 2 ½ mile sinkhole trail, located one mile north, and the High Country Pathway that passes through the site.
- Atlanta ATV Trail—nearby.

Presque Isle Conservation District

Herman Vogler Conservation Area (HVCA)

The Conservation District acquired the 270-acre property from the MDNR in 1989. This beautiful site is open year-round for a multitude of recreation activities. Approximately one-third of the land lies within the city limits of Rogers City. Seven miles of trails are used by hikers in the warm months and skiers during the winter months; new full color trail signs were installed in 2014. Trout River crosses the property along with several other small creeks. Interpretive signs are posted along the trails and a trail map is posted at the inner parking lot. A portion of the Huron Sunrise Trail enters the park overlooking the pond. Fully accessible restrooms are situated at the parking lot. Game bird and rabbit hunting are permitted along with bow hunting for deer.

In 2015, the HVCA was the recipient of a Wildlife Habitat grant from the MDNR, which was used to replace the Trout River bridge and create 10-12 clearings and brush/shrub plantings for small mammals.

Presque Isle Conservation District has participated in timber harvest contracts in the past with proceeds of the harvest being used for trail and bridge improvements on HVCA property. Two bridges located on HVCA property were damaged in early 2022 and the HVCA was awarded a \$2,400 grant from Community Foundation Northeast Michigan (CFNEM) for repair and or replacement of the bridges.

The HVCA is looking to add traffic counters to gage the number of visitors, along with updating signs that have either been damaged or our past their useful life. A Sea Lamprey habitat study

has been completed on the Trout River. The study will be used to gage the impact and possible solutions that Sea Lamprey have on the Trout River.

A current map of the park's trail system is illustrated as Figure 3-3.

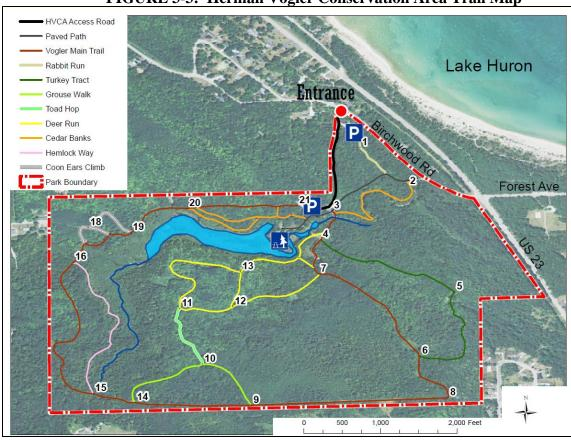


FIGURE 3-3: Herman Vogler Conservation Area Trail Map

RECREATIONAL FACILITIES IN ROGERS CITY, ONAWAY, METZ TOWNSHIP, VILLAGE OF MILLERSBURG, VILLAGE OF POSEN, POSEN TOWNSHIP AND PRESQUE ISLE TOWNSHIP

The communities noted above have prepared community recreation plans, and each plan lists several sites giving details about the facilities. For simplicity, the sites are listed with minimal details in this document. Specific amenities can be referenced in the appropriate plan.

Rogers City

- **Seagull Point Day Park**—43-acre park is set along Lake Huron in a natural dune formation; 1 ½ mile bark path; swimming beach; picnic area.
- **Trout River Park**—22-acre wooded picnic and recreational area adjacent to the Trout River with picnic tables, benches, a fire pit, barbeque grills, a volleyball court, and a vault toilet.
- North Shore Park—three-acre park along Lake Huron; occupies an abandoned roadbed.
- Lakeside Park—the city's best equipped and most heavily used park is ten acres and is
 adjacent to the marina; swimming beach and enclosed picnic pavilion; two playgrounds; food
 concession; extensive picnic areas; two beach volleyball courts; basketball court; gazebo;
 permanent band shell; sailors' memorial; restrooms; and accessible boardwalks and
 sidewalks.

- **Westminster Park**—one of the city's older parks; occupies two acres downtown; historic band gazebo; picnic; play area; the site of many outdoor events.
- **Riverview Park**—narrow (66 feet) park located at the east end of Riverview Street; grass area and bench; scenic view of the mouth of Trout River at Lake Huron; local residents planted perennials.
- **Sports Park** a three-acre site houses a ball diamond in summer and an ice rink in winter. A basketball court is also on-site. Barrier-free restrooms and warming shelter; in-line hockey facility.
- South Shore Park and Little League Fields—17-acre site includes ½ mile of Lake Huron shoreline; four regulation softball and Little League fields; dugouts; fencing; bathrooms; concession stand; south trailhead for Huron Sunrise Trail. Nearby attractions are Optimist Park playground and Coral Fossil Park which encourages users to dig for Devonian Period fossils.
- Rogers City Marina—Situated in Lakeside Park, the marina features 140 seasonal slips and transient slips, with additional space available for overflow. The break wall was extended for safe dockage and includes a barrier-free fishing platform. Rogers City retail and service establishments are within easy walking distance. Marina amenities include barrier-free restrooms/showers; electricity, water, and pump-out; gasoline and diesel fuel; boat launch; long-term parking; fishing pier; dog run; grills/picnic tables; fish cleaning station; laundry facilities; playground/park adjacent.

According to the Rogers City 2015-2019 Recreation Plan, there are several planned future upgrades to the City Marina facilities over the next five to ten years, such as improvements to the parking lot, fish cleaning station, fuel station, floating docks, and hydraulic boat lifts. The City would like to enhance the marina's operations to encourage Rogers City to become a major boating destination in northeast Michigan.

- Public Works Park 6 acres with 1,000 feet on Lake Huron and the City's wastewater treatment facility. The current proposed use at this site is a picnic area and potentially a dog park.
- **Tennis courts**—located on Rogers City School property.
- **Huron Sunrise Trail** 11.1-mile paved system connecting city parks and outlying attractions. The trail follows the Lake Huron shoreline, providing access to the marina and fishing platform, then winds along a wooded area along the Trout River and ends in Herman Vogler Conservation Area. The trail connects the city to 40-Mile Point Lighthouse Park.
- **Snowmobile Trail** in 2008, snowmobile trail No. 996 into Rogers City was completed.

Onaway

- **Edna Lound Recreation Area**—three ballfields; fencing; dugouts; tennis courts, basketball courts; horseshoe pits; concession stand; community building.
- **Onaway Historical Museum** located on the first floor of the Onaway Historic Courthouse.
- **Maxon Field**—ballfield; ice rink in winter.
- **Chandler Park**—pavilion with electric, picnic tables and grills; playground; walking/jogging pathways; site of memorial Christmas tree program.

• Future potential NEST Trailhead — as of December 2016, the City of Onaway is considering a location for a new trailhead that will serve users along the NEST and another local park. The City of Onaway intends to apply for an MDNR grant for this project.

Village of Millersburg

- Trailhead for North Eastern State Trail, located next to the Millersburg Historical Museum.
- George W. Russell Memorial Park—located on the Ocqueoc River; swimming; pavilion; picnic area; basketball court.
- **Millersburg Historical Museum**—the Millersburg Historical Society has restored the only remaining railroad depot in the County into a historical museum.
- **Presque Isle County Fairgrounds**—long-term lease of land to the Presque Isle County Fair Board; Fair Board owns the building.
- Case Township Community Center with playground equipment, exercise room, and gym; and library

Presque Isle Township

- **Old Presque Isle Lighthouse Park**—built in 1840 and was lit until 1871; Township acquired in 1995; features tower, keeper's cottage with the museum, bell. Connects to walking and hiking trails.
- New Presque Isle Lighthouse Park—built in 1870 to replace "old" lighthouse; Township acquired in 1998; Coast Guard operates automated light; features tower, original keeper's house with museum and gift shop, 1905 "new" keeper's house, Garrity Hall, picnic shelter, playground.
- Range Light Park—constructed in 1870; light still guides craft into Presque Isle Harbor. Accessible boardwalks and a picnic pavilion were constructed in 2015.
- **Anishinaabe Trail** a 5.25-mile paved bike path along the side of Grand Lake Road in Presque Isle County connecting the community center of Grand Lake near Kauffman Bay to the Old and New Presque Isle Lighthouses and museum. This route goes along a narrow land mass separating Grand Lake and Lake Huron.

Village of Posen

• **Posen Village Park** is located on a Michigan Historic Site (50' X 150') where the first utility pole (set by Presque Isle Electric Cooperative) was erected in 1937. Established in 1935, the Rural Electrification Administration (REA) was a New Deal program designed to help cooperatives provide low-cost power to rural areas. In 1937, the Presque Isle Electric Cooperative energized its first 70 miles of line from Norway Dam in Alpena to Moltke Township bringing electricity to 82 families. A historic marker and monument are located at the site. In addition, the park contains playground equipment.

Posen Township

- The Posen Community Center is located on a five-acre lot in the Village of Posen. The Posen Chapter of the Knights of Columbus occupies the upper level of the facility. The event facility contains barrier-free parking, a bar, a kitchen, barrier-free restrooms, a stage, and an open area for tables. In addition, the property contains a barn which is used for fee-based boat storage in the winter and events in warm weather.
- A **ballpark** is jointly owned by Posen Township, the Village of Posen, and Posen Consolidated Schools. It is located on 6.8 acres in Posen Township immediately outside of the Village limits. The property is maintained by Posen Consolidated Schools and is used for high school baseball. The North Eastern State Trail is located within 0.5 miles of the ballpark.

Metz Township

- **Metz Fire Memorial & Township Hall** This site consists of a historic marker denoting the Metz Fire of 1908. Also on-site is the Metz Township Hall where barrier-free parking is available.
- Metz Fire Historical Trailside Park along the NEST and CR 441; described further on page 3-49.

Inland Lake Access Sites

The sites listed below are in addition to the major marinas/harbors. Numerous other informal lake access or road-end sites exist throughout the County and are not listed. Many of these informal sites are maintained by the Presque Isle County Road Commission.

- Tomahawk Lake SFCG-DNR operated in Allis Township
- Little Tomahawk Lake-DNR operated in Allis Township
- **Shoepac Lake** DNR operated in Allis Township
- **Bear Den Lake**-DNR operated in Allis Township
- Lake May-DNR operated in Bismarck Township
- Lake Emma-DNR operated in Bismarck Township
- Lake Nettie-DNR operated in Bismarck Township
- Lost Lake-DNR operated in Bismarck Township
- Lake Ferdelman-DNR operated in Bismarck Township
- **Sunken Lake Campground/Park**-Alpena County operated in Posen Township; also has 60 modern campsites, fishing, boating, swimming
- Long Lake-DNR operated in Presque Isle Township
- **Grand Lake**-DNR operated in Presque Isle Township
- Lake Esau-owned by Presque Isle Township
- Black Lake-Onaway State Park
- Ocqueoc Lake-Road Commission maintained in Ocqueoc Township
- Grand Lake and Long Lake sites along US 23-MDOT owned, Road Commission maintained in Krakow and Presque Isle Townships

 Grand Lake sites on Black Bass Road and County Road 638-Road Commission maintained in Krakow Township

Lake Huron Access Sites

- Hammond Bay State Refuge Harbor
- Grace Road Access
- MDOT Roadside Parks
- Northshore Park
- Lakeside Park
- Presque Isle State Harbor
- Rockport State Rec Area Boat Launch
- South Shore Park
- P. H. Hoeft State Park
- New Presque Isle Lighthouse Park
- Besser Bell Natural Area

- Ocqueoc Public Access
- Hammond Bay Beach Access Site
- Seagull Point Park
- Rogers City Marina
- Thompson's Harbor State Park
- Bell River Access
- 40 Mile Point Lighthouse Park
- Golden Beach
- Manitou Beach Road End
- Presque Isle Township Range Light Park

Other Public Recreation Facilities

- Rogers City Theater—owned by Presque Isle District Library, live theater, and movies in 3D and digital format.
- **Presque Isle District Library** District Library Board; locations in Rogers City, Onaway, Posen, Presque Isle Township, and Millersburg.
- **Presque Isle County Historical Museum**—operated by the Presque Isle County Historical Society in the former Bradley House.
- **Onaway Historical Museum**—operated by the Onaway Historical Society in the historic Onaway Courthouse. (the Masonic Hall was purchased in 2012 and is in the process of receiving funds for renovation to accommodate the museum). Open in the summer months every other Saturday from 10 am to 2 pm, winter by appointment only.
- Rogers City Senior Citizens Center—private non-profit; meals; organized activities.
- **Posen Community Center** The Community center always has available activities including; venues and event space rentals.
- **Great Lakes Lore Maritime Museum**—in Rogers City; private non-profit.
- Presque Isle County Council on Aging Centers—locations in Onaway and Posen; congregate meals; organized activities.
- Kirtland's Warbler Study Area south on M-33 near a well-marked area in Onaway.
- Thunder Bay National Marine Sanctuary Located in northwestern Lake Huron, Thunder Bay is adjacent to one of the most treacherous stretches of water within the Great Lakes system. Unpredictable weather, murky fog banks, sudden gales, and rocky shoals earned the area the name "Shipwreck Alley." Today, the 4300-square-mile Thunder Bay National Marine Sanctuary protects one of America's best-preserved and nationally significant collections of shipwrecks. Fire, ice, collisions, and storms have claimed over 200 vessels in and around Thunder Bay. To date, nearly 100 shipwrecks have been discovered within the sanctuary.

Designated in 2000, Thunder Bay National Marine Sanctuary, headquartered in Alpena, Michigan, is one of 14 sites managed by NOAA's Office of National Marine Sanctuaries, and the only one in the Great Lakes. Co-managed by NOAA and the state of Michigan, the Sanctuary has become an important part of the regional economy. Through increased tourism and related business development, the sanctuary is working with various partners to encourage sustainable tourism and foster greater awareness of the Great Lakes and their rich maritime heritage.

On September 5, 2014, NOAA released a final rule and environmental impact statement expanding the boundaries of Thunder Bay National Marine Sanctuary in Lake Huron from 448 square miles to 4,300 square miles. The new boundaries now include the waters of Lake Huron adjacent to Michigan's Alcona, Alpena, and Presque Isle counties to the Canadian border. The expansion was based on several years of research by NOAA and its many scientific partners, and now protects an additional 100 known and suspected historic shipwreck sites. Please refer to the map on the next page for the boundaries of the sanctuary.

The range of depth of the shipwrecks appeals to a variety of diver skill levels and also provides recreational opportunities for non-divers. Local businesses offer glass-bottom boat tours of the shipwreck areas, chartered diving, snorkeling, fishing tours, and kayak and canoe rentals to those who wish to explore the sanctuary's waters. Drawing more than 80,000 visitors annually, the sanctuary's Great Lakes Maritime Heritage Center, also in Alpena, features more than 10,000 square feet of interactive exhibits and has become a major tourism destination in the region. The sanctuary also hosts events and programs throughout the year, such as the annual Thunder Bay International Film Festival and the annual Maritime Festival.

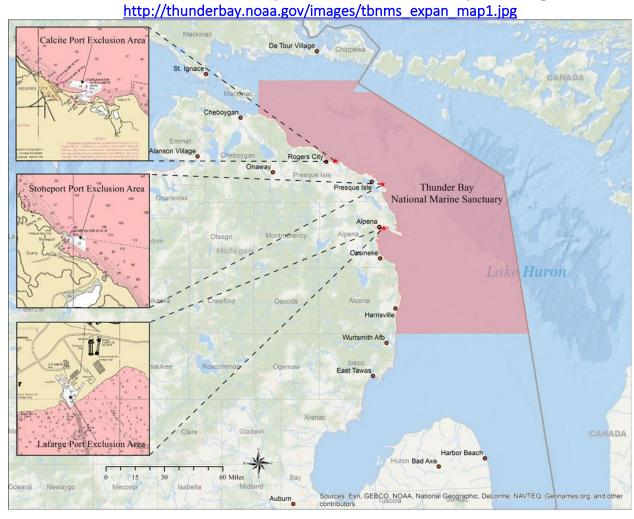


FIGURE 3-4: Thunder Bay National Marine Sanctuary Atlas Map

Private and Semi-Private Recreation Facilities

- Rogers City Country Club—18-hole membership and public golfing organization.
- Visitor Information Center—Rogers City Chamber of Commerce.
- Nautical Lanes—private; bowling; restaurant and bar.
- **Driftwood Motel**—Indoor Pool private.
- **Quarry View** Carmeuse Lime & Stone quarry, the largest open pit limestone quarry in the world.
- Harbor View View the loading of Carmeuse Lime & Stone onto shipping fleets at the harbor.
- **Onaway Motor Speedway and Drag Strip**—private; open seasonally. It offers a ¼ oval asphalt speedway and uphill 1/8 mile asphalt drag track including a variety of divisions for all ages.
- Hemlock Hills on Mill Pond, LLC—private; vacation rentals and special event venue.
- **Presque Isle Harbor Association**—private membership; clubhouse with pool, game room, gym, exercise room; North Bay beach/beach house; Grand Lake common area with boat launch, swimming beach, picnic area, playground, boat rentals; 60-site modern campground; Lake Esau Park; Burnham's Landing Park; nature trails.

- **Presque Isle Lodge** private; bed and breakfast lodge and special events center in Presque Isle Twp., between Lake Esau and Grand Lake. Listed on the National Register of Historic Places.
- **Presque Isle County Sportsmen's Club** provides a safe place to target shoot archery, handguns, and rifles.
- Awakon Park in Onaway a privately owned/maintained park, open to the public, featuring iron sculptures designed and built by Moran Ironworks of Onaway. Also features the ruins of the American Rim/Lobdell Company built wooden bicycle rims and wooden steering wheels for the emerging auto industry at the turn of the 20th century.
- **Black Lake Sportsmen's Club** offers a indoor and outdoor pistol range, 200 yard rifle range, 5 stand clays, and much more.
- **Tour America Bike Shop** at 268 2nd Street, Rogers City a private business offering bicycle rentals, sales, and service.
- **Grand Lake Association Park** (Birch Hill Subdivision) in Presque Isle Township. The park is maintained by the Grand Lake Association and offers a tennis court, basketball court, volleyball court, and playground equipment. The historic Kauffman House is located on the site and is used as a gift shop.
- Camp Chickagami is located at the north end of Lake Esau on 100 acres in Presque Isle Township and is a private recreational group camp owned by the Episcopal Church Diocese of Eastern Michigan. The site contains Fletcher Hall (meals and indoor recreation), St. Andrew's Chapel, a beach area, fields, trails, campfire sites, three lodges, and cabins and dorm units for lodging.
- **Schell's Resort** is located on Black Lake offering 10 rentable cabins/cottages that include, fully equipped kitchens and utensils, HDTV, a clean sandy beach and campfire area, and a aluminum boat to explore the beauty of Black Lake.
- **Parker House** is located on US-23 just inside the Presque Isle county line on US-23 with 4 acres, rentable cabins, and docks on Long Lake, and an accommodating Restaurant and Ice Cream shop. Perfect for your four seasons adventures.
- **Fireside Inn** is located on Grand Lake Road offering rentable cabins on Grand Lake and an accommodating Restaurant. Fireside has tennis court, volleyball, ping-pong, horseshoes, shuffleboard, playground area, dockage, canoeing, kayaking, and forested walking trails with a 9-hole disc golf course. Fireside Inn is a historical site accommodating visitors for over 100 years.
- **Shaginapi By the Lake Resort** is located off of Domke Road on Ocqueoc Lake offering resort rentals. Shaginapi By the Lake includes a playground area, swimming pool, dockage, and a beautiful view of Black Lake.
- Mystery Valley Karst Preserve and Nature Sanctuary is located in Presque Isle County on Leer Road. It contains one of the largest karst "collapse valleys" in the Great Lake region, several dramatic earth cracks, and a lake that rises and falls, and sometimes disappears. The area is co-owned by the Michigan Karst Conservancy and the Michigan Nature Association.

Trails

The 132 miles of snowmobile trails in Presque Isle County are maintained by the Presque Isle Sno-Trails Club with funding from the State, donations, and volunteer labor. The Club and MDNR are in continuous negotiations to expand snowmobile trails, such as completing the Rogers City Spur Trail (off of the NEST in Posen Twp.) into Rogers City and finding a connector route from the Silver Creek Trail (near M-68 and Sno. Tr. # 99) into Rogers City.

- Huron Sunrise Trail The Huron Sunrise Trail is an 11.1-mile paved trail system that connects the Roger's City parks and Herman Vogler Conservation Area, then extends to the 40-Mile Point Light between US 23 and the Lake Huron shoreline; the extension of the original trail to Hoeft State Park was completed in 2003 and the extension to 40-Mile Point Light was completed in 2009. Both extensions were constructed with Transportation Alternatives Program (TAP) enhancement funding from MDOT with the original trail receiving funding through the MDNR Trust Fund grant.
- North Eastern State Trail (NEST) snowmobiling from Dec. 1 to March 31; multi-use non-motorized rest of year; the trail is a 71-mile rail trail that connects Alpena to Cheboygan. Construction was completed in 2011 with a 10' crushed limestone surface and two-foot shoulders, new safety signs, access control, and mile marker posts. The MDNR, which owns and manages the trail, has been working with the Michigan Department of Transportation (MDOT) which completed the engineering for the project and is responsible for project oversight. The Top of Michigan Trails Council (TOMTC) helped create the funding package for the trail project including 60% through a Federal Transportation Grant, 20% from MDOT, 15% from the DNR via the Michigan Natural Resources Trust Fund Grant, and 5% from local units of government.

Recently, the MDNR received funding to provide the NEST with wayfinding signs, which include large trailhead kiosks at Aloha State Park, Tower, Onaway, and through Millersburg, Bolton, Cathro, Hawks, Posen, and Alpena. Each town is going to have a "welcome sign" on the kiosk. Mile markers will also be installed indicating how far it is to the next town. This is a pilot project for the DNR, as an example of what could be done for trail signage on other DNR-owned trails in Michigan. The project was completed in 2017. Signs will be located with enough clearance from the trail so as not to impede snowmobile trail grooming equipment.

In 2016, Metz Township completed the **Metz Fire Historical Trailside Park**, located between the NEST and CR 441. Utilizing an MNRTF Grant awarded to the Township, the project included the construction of a pavilion, playground, bathroom facilities, picnic grills, water fountain, landscaping, and park pathways. Local funds were used to install historic signage at the park describing the catastrophic 1908 Metz Fire. Future plans include developing a few rustic campsites, a rail car display, and in 2018 a replica of the original relief shack built by D & M Railroad for survivors of the 1908 fire was installed.

Just a few miles northwest of Metz along the trail, **Hawks Community Park** offers trail users water facilities and a picnic area.

According to the Top of Michigan Trails Council, the proposed Rogers City Spur Trail, which would extend north from the NEST in Posen Township, will connect the Huron Sunrise Trail on Rogers City's east side near the Michigan Limestone Operations Mine. When finally finished the route near the mine property should provide stunning up-close views of a world-class mining operation. The idea of this route has been agreed to by all the parties, but the exact route is still under discussion.

• The Millersburg Depot Regional Trailhead Park was completed in 2012, as described on pages 3-30 and 3-31 of this plan. The MDNR completed the reconstruction of the Ocqueoc River Trail Bridge in the winter of 2016-2017.

In December 2016, the City of Onaway is considering a location for a new trailhead that will serve users along the NEST and another local park. In 2019 the MDNR announced that the City of Onaway's new trailhead development was recommended for the Michigan Natural Resource Trust Fund Grant and awarded \$204,700 towards the project. The plan includes universal access designed family restrooms, a pavilion that will provide a location for a farmer's market, picnicking, and many other activities.

- Anishinaabe Trail a 5.25-mile paved bike path along the side of Grand Lake Road in Presque Isle County connecting the community center of Grand Lake near Kauffman Bay to the Old and New Presque Isle Lighthouses and museum. This route goes along a narrow land mass separating Grand Lake and Lake Huron, allowing access to both lakes, lighthouses, Presque Isle Harbor, and historic features.
- Silver Creek Snowmobile Trail—Millersburg connecting to Black Mountain Snowmobile Trail
- Connector Snowmobile Trail to Montmorency County—Millersburg connection to Atlanta
- **Thompson's Harbor State Park Trail System**—bicycles on designated roads; hiking/cross-country skiing on three loops for a total of 6.4 miles
- **Shoepac Sinkhole Trails**—hiking/cross-country skiing on two loops for a total of 2.25 miles
- **Ocqueoc Falls Bicentennial Pathway**—hiking, cross-country skiing, and mountain biking on three-, four- and six-mile loops
- Black Mountain Recreation Area—Presque Isle and Cheboygan counties; 40 miles for hiking/XC skiing, mountain biking, and horseback riding; 80 miles of snowmobile trails; 60 miles of ORV trails
- High Country Pathway
 — The High Country Pathway is a 70+ mile trail system that runs through
 the heart of Pigeon River Country, primarily in Montmorency and Otsego Counties, but also
 through Allis Twp. in southwest Presque Isle County. It is designed to serve the more
 enthusiastic backpacker or mountain biker and connects to Tomahawk Lake and Shoepac
 Lake State Forest Campgrounds.
- **Seagull Point Nature Trails**—walking/hiking; Rogers City
- Onaway State Park—walking/hiking
- P. H. Hoeft State Park—walking/hiking/cross-country skiing
- **Besser Bell Natural Area**—one-mile trail through a stand of virgin pine and abandoned Village of Bell; walking/hiking/cross-country skiing; in Rockport SRA.
- **Vogler Conservation Area**—7 miles of walking/hiking/cross-country skiing trails
- **Huron Shores Heritage Route (Coastal Water Trail)** Presque Isle County's Lake Huron coastline is part of this designated Michigan water trail, which is comprised of about 200

miles along the Lake Huron shoreline, from Standish to Mackinaw City. It offers non-motorized boaters access to some of the most extensive and significant recreational, ecological, historical, and cultural sites in Michigan's Lower Peninsula. Key destinations in Presque Isle County include Hammond Bay, the 40 Mile Point Lighthouse, the Ocqueoc River, Rogers City Harbor, local parks, and Thompson's Harbor with multiple bays and points, quarries, two lighthouses, and a false island.

• **Sunrise Coast Birding Trail** — orange signs have been placed along this designated bird-watching trail, which follows US-23 along the coast of Lake Huron. Birders can visit the several parks and viewpoints along the coast to spot many species of birds, common or rare, or local or migratory.

Festivals and Events

- Black Mountain 31K Nordic Classic and 10 KM Tour—February; Black Mountain Recreation Area
- Nautical Frost Festival February; Rogers City
- Grand Lake Sportsmen's Club Ice Fishing Contest February
- Girls on the Run "Color Run" May; Rogers City
- 40 Mile Point Lighthouse Open House/Arts & Crafts Show May at the Lighthouse, N. of Rogers City
- Spring Fest June; Westminster Park, Rogers City
- Wooden Boat Show—June; Presque Isle Harbor
- 4th of July Festival—July; Onaway
- 40 Mile Point Lighthouse/Encampment/Rendezvous July
- Fat Hogs Fishing Frenzy Ladies' Fishing Tournament July; Rogers City
- Grand Lake Sportsmen's Club Fishing Contest July
- Meteors and S'mores –August; Rockport State Recreation Area
- Nautical Festival—August; Rogers City
- Fishing Tournament—August; Rogers City
- 5K Wellness Walk/Run August; Chandler Park, Rogers City
- Nautical Sprint Triathlon September; Rogers City
- Posen Potato Festival—September; Posen
- Fall Fest September, Westminster Park, Rogers City
- 40 Mile Point Lighthouse/ Night at the Lighthouse October
- Lake Huron Discovery Tour October; US 23 Heritage Route
- Haunted House "Scream in Wolverine" October; Onaway
- Scarecrow Contest October; Rogers City
- Discover Rogers City Scavenger Hunt October
- Shop Local Xmas Passport November, Rogers City
- Chandler Park Tree Lighting—November; Onaway
- Christmas Decorating Contest December; Rogers City
- Christmas Tree Lighting & Parade in Rogers City December
- The Art Walk June or October; Rogers City

Recreational Facilities in School

- Rogers City Area Schools—High School practice football field, track, gym, weight room;
 Elementary School playground, gym; Gilpin Field football field, baseball, and softball fields;
 Tennis courts on school property are owned by Rogers City.
- Onaway Public Schools (K-12) Gym, playground, football field, 2 multi-purpose fields, basketball court, track (not fully developed).
- Posen Consolidated Schools—gym, weight room, playground, football field, track. The school was updated in 1995-96 to be ADA-accessible.
- St. Ignatius Elementary School Rogers City—gym, playground
- St. John's Lutheran School Rogers City—playground
- Rogers City Montessori and playground
- Rogers City Baptist Academy—playground
- The Northeast Michigan Great Lakes Stewardship Initiative (NEMIGLSI) provides conservation education programs to students in the local school districts. NEMIGLSI strives to build vibrant, sustainable communities committed to empowering young people as environmental leaders and social entrepreneurs. The NEMIGLSI network achieves this vision by facilitating school-community partnerships; funding innovative, collaborative student-driven projects; providing targeted training opportunities for students and teachers and coordinating communities of learning.

US 23 Heritage Route

The US 23 Heritage Route extends 200 miles from Standish to Mackinaw City and is called the "Huron Shores Heritage Route". Each county along the route has an active Heritage Route Team and participates in an overseeing Management Council. The Presque Isle County Heritage Route Team consists of volunteers interested in tourism and history. Each year, the county teams, and the Management Council work toward implementing projects which are stated in the US 23 Heritage Route Management Plan. A landmark project has been the award-winning website www.heritage23.com which provides an interactive one-stop shop of things to see and do along the county-wide Heritage Route corridor. In addition, the Heritage Route publishes maps and brochures highlighting recreational amenities. The "Sunrise Coast" partnership in the Pure Michigan campaign has also helped to increase the exposure of recreation in Presque Isle County. Therefore, the US 23 Heritage Route program assists with the promotion of public and private recreational facilities in the county.

Refer to **Figure 3-5: Recreation Inventory Map** on the next page to view the majority of publicly available recreation facilities in the County.

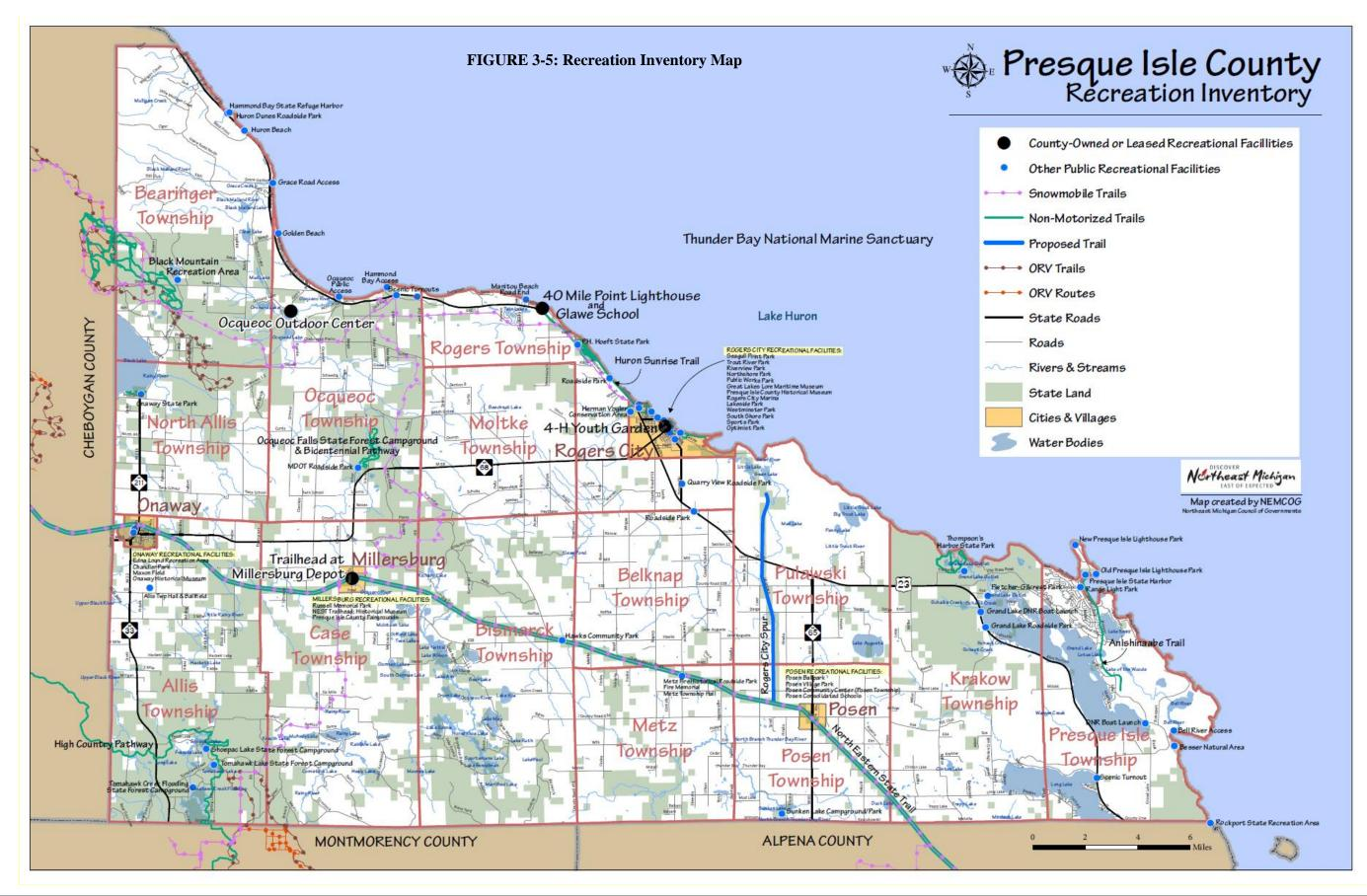
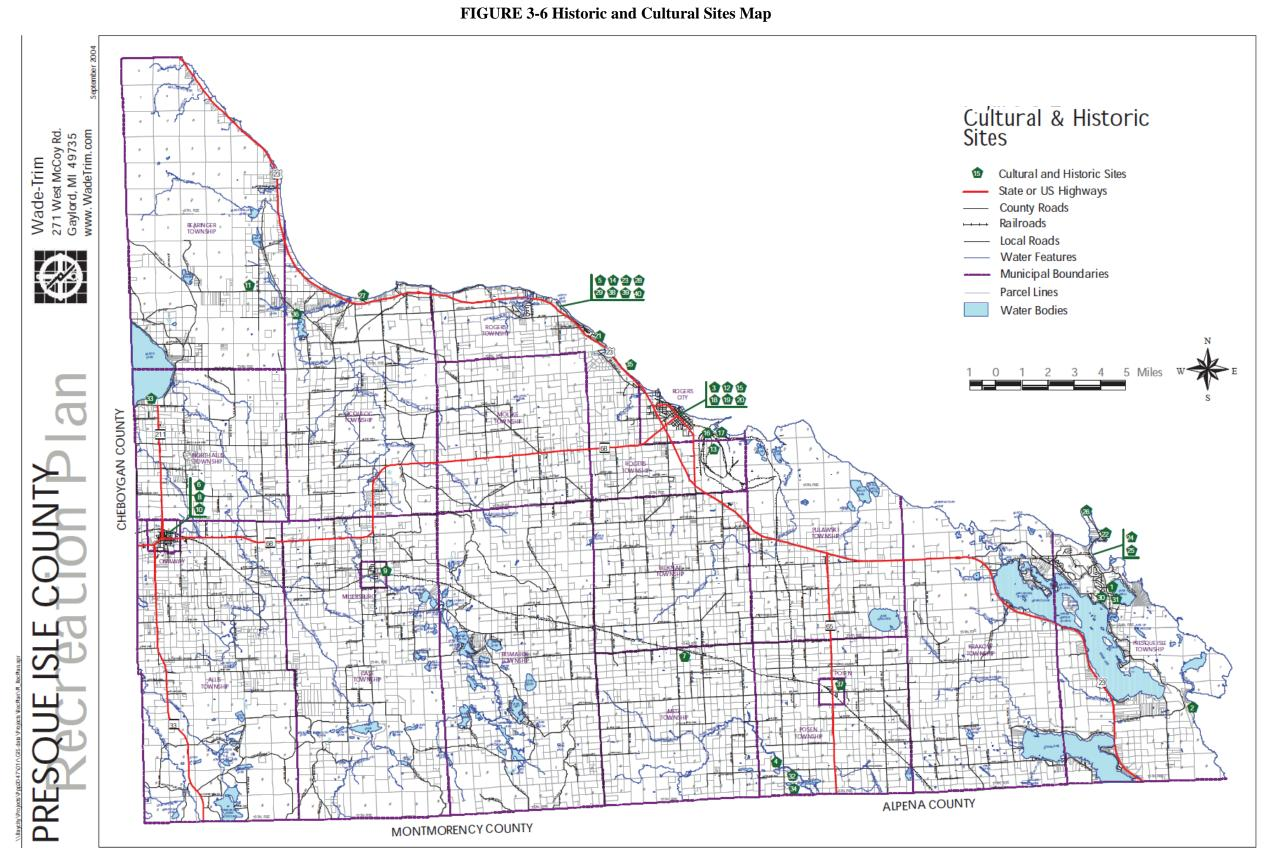


TABLE 3-1: Cultural & Historical Tourism Sites In Presque Isle County

TABLE 5-1; Cultural & Historical Touris	TABLE 3-1: Cultural & Historical Tourism Sites In Presque Isle County						
Lumber/Farming/Settlement Sites	Date	City/Township					
1. Kauffman House	1862	Presque Isle Twp.					
2. Town of Bell (ghost town)	1870's	Presque Isle Twp.					
3. Kitchen House	1870's	Rogers City					
4. Elowsky Grist Mill	1870's	Posen Twp.					
5. Glawe School	1885	Ocqueoc/Rogers Twp.					
6. Lobdell Office (Masonic Temple)	1901	City of Onaway					
7. Metz Fire Memorial	1908	Metz Twp.					
8. Onaway Courthouse	1908	City of Onaway					
9. Millersburg Railroad Depot	1917	Village of Millersburg					
10. Onaway Fire Hose Tower	unknown	City of Onaway					
11. Bearinger Township Hall	1920	Bearinger Twp.					
12. Paul Hoeft Crypt	unknown	Rogers City					
Mining/Steelmaking/Shipping History	Date	City/Township					
13. Crawford's/Calcite Quarry	1912	Rogers City					
14. Calcite Pilot House	1912	Rogers Twp.					
15. Bradley House (museum)	1914	Rogers City					
16. Calcite Power House	1920's	Rogers City					
17. Calcite Screening Tower	1920's	Rogers City					
18. Calcite Worker Housing	1920's	Rogers City					
19. Bungalow Row	1920's	Rogers City					
20. Great Lakes Lore Museum	NA	Rogers City					
Maritime History Sites	Date	City/Township					
21. Sacred Rock (Native American)	Pre-1870	Rogers Twp.					
22. Old Presque Isle Lighthouse	1840	Presque Isle Twp.					
23. F.T. Barney Shipwreck	1855-68	Lake Huron					
24. Burnham's Landing	1860's	Presque Isle Twp.					
25. Presque Isle Range Light	1870	Presque Isle Twp.					
26. New Presque Isle Lighthouse	1871	Presque Isle Twp.					
27. Hammond Bay Lifesaving Station (USF&W lab)	1876	Ocqueoc Twp.					
28. 40 Mile Point Lighthouse	1897	Rogers Twp.					
29. Steamer Fay Shipwreck	1905	Rogers Twp.					
Resorts/Recreation/Tourism	Date	City/Township					
30. Fireside Inn	1908	Presque Isle Twp.					
31. Presque Isle Lodge	1920	Presque Isle Twp.					
32. Mystery Valley	1920's	Posen Twp.					
Depression Era Sites	Date	City/Township					
33. Onaway State Park	1920	North Allis Twp.					
34. Sunken Lake County Park (Alpena Co.)	1920	Posen Twp.					
35. Hoeft State Park	1921	Rogers Twp.					
36.Camp Black Lake CCC Camp	1933	Ocqueoc Twp.					
37. Posen REA Memorial	1937	Village of Posen					
38. WPA Airport Hangar	1937	Rogers City					
39. WPA Aerial Sign	late 1930's	Rogers City					
40. WPA Mural-Rogers City Post Office	1941	Rogers City					

Refer to **Figure 3-6 Historic and Cultural Sites Map** on the next page.



Administrative Structure 2-56

Chapter 4



Planning Process & Public Input Methods

Chapter 4 – Planning Process & Public Input Methods

Development of a community recreation plan must involve interaction and input from citizens and community groups. The Presque Isle County Planning Commission was the lead entity in developing this recreation plan. County Planning Commission and Board of Commissioners meetings were open to the public with time allocated for comments. Below is a timeframe for the development of the recreation plan update.

Schedule

January 2022	Presque Isle County Board of Commissioners contract with NEMCOG for assistance in updating the 2023-2026 Recreation Plan.
February 2022	NEMCOG staff drafts questions for the public input survey.
March 21, 2022	Recreation Survey is available to the public and posted on Facebook pages including; Council on Aging, 40 Mile Point Lighthouse, Michigan's Sunrise Coast, and Heritage Route 23. Included in Public Input.
April 7, 2022	An article is published in the <i>Presque Isle County Advance</i> announcing the availability of the recreation survey.
May 30, 2022	The recreation survey closes; 226 people responded to the survey. NEMCOG provides a summary of the survey to the Planning Commission.
July 27, 2022	Friends of the Ocqueoc Outdoor Center hold a meeting to obtain updates to goals, objectives, and funding sources for the Center over the next five years.
September 12, 2022	40 Mile Point Lighthouse Society holds a meeting to obtain updates to goals, objectives, and funding sources for the Lighthouse over the next five years.

September 30, 2022	NEMCOG staff attended County Planning Commission/Recreation Plan Subcommittee meeting to review and revise the draft plan and review the timeline for completing the plan.
Fall 2022	NEMCOG staff completed site visits and barrier-free assessments of recreation facilities as needed for the plan update.
October 26, 2022	The Planning Commission or Board of Commissioners reviewed the draft recreation plan and approved the plan for the 30-day public review period
November 3, 2022	An article appears in the <i>Presque Isle County Advance</i> announcing the draft plan is available for 30-public review; a hard copy of the plan is also made available at all Libraries within Presque Isle County Library.
December 3, 2022	The 30-day public review period ends. Comments received on the plan are appended.
November 17, 2022	The Presque Isle County Planning Commission passes a Resolution of Recommendation for the plan at their regular meeting and also recommends that the County Board of Commissioners adopt the plan. The notice for a public hearing was published on November 3, 2022 in the <i>Presque Isle County Advance</i> for a public hearing to be held on December 8, 2022.
December 8, 2022	The public hearing was held, and the Presque Isle County Board of Commissioners approved the Recreation Plan.
December 18, 2022	The completed Recreation Plan was sent to the Department of Natural Resources (via MiRecGrants online system) and Northeast Michigan Council of Governments.

Public Input

During the planning process for this Recreation Plan update, an online public survey instrument was used to offer residents the opportunity to provide input about recreation in Presque Isle County. The survey was open for approximately 70 days and was publicized in the *Presque Isle County Advance* newspaper. A total of 226 people participated in the survey, although not every person elected to complete all the survey questions. The Planning Commission felt that the community was adequately represented, given that if a public input session would have been held, likely fewer people would have shown up to participate via that method. Participants were asked to identify recreation needs or desires, what recreation facilities they use, and what recreation activities they participate in.

A brief analysis of the survey results is provided below:

- The 40 Mile Point Lighthouse/Glawe School is the most utilized county park facility, with 66% of respondents indicated they use the facility occasionally. The 4-H Youth Garden is used less frequently, with 10% of respondents saying they use it occasionally and 90% saying they never use it. Only 58% of respondents use the Ocqueoc Outdoor Center (39% say they never use it).
- The top four to five (out of 16) activities participated in at the County's parks are:
 - o 40-Mile Point Lighthouse/Glawe School
 - 1. Nature Viewing
 - 2. Lighthouse Tower
 - 3. Other Historic Features
 - 4. Hiking
 - 5. Biking
 - o Ocqueoc Outdoor Center
 - 1. Nature Viewing
 - 2. Hiking
 - 3. Swimming
 - 4. Biking
 - 5. Picnicking
 - o 4-H Youth Garden
 - 1. Gardening
 - 2. Volunteering
 - 3. Nature Viewing
 - 4. Special Events/Workshops

Suggested Improvements from 40-Mile Point Lighthouse Society:

- Provide more parking in an organized fashion Pave a circle drive in front of the lighthouse.
- Continue renovations to the Lighthouse with the 40 Mile Point Society continuing operations
- Continue Special events
- Handicap accessible restrooms.
- Convert Fog Signal Building to Museum.
- Add ADA Video Kiosk for virtual tours.
- Glawe School add bell tower to the School and continue maintenance, renovations, and the search for artifacts.

Suggested Improvements from survey 40 Mile Point Lighthouse/Glawe School

- More parking
- Shoreline erosion and protection.
- ORV Trails

<u>Suggested Improvements from Friends of the Ocqueoc Outdoor Center:</u>

- Renovate former caretaker residence into a health station.
- Develop a comprehensive plan to redesign and renovate the current shooting ranges.
- Outfit the woodworking shop with equipment and furnishings in the new garage/craft classroom.
- Construct an open air picnic pavilion.

Suggested Improvements from survey to Ocqueoc Outdoor Center

- More advertising
- More signage
- Spray for poison ivy
- Clear more walking trails
- ORV trails

<u>Suggested Improvements from survey to the 4-H Youth Garden:</u>

More advertising

What recreational opportunities are missing in the County?

Many of the responses to this question pertained to the improvement and expansion of the non-motorized and motorized trail systems in the County:

- Connection of current and addition of more ORV and snowmobile trails.
- Trail system connecting Presque Isle Township to the other County wide ORV & Snowmobile trails

Other suggestions:

- More playground areas (outside of Rogers City)
- DNR or Public shooting range
- More cross country skiing areas
- Dark sky viewing areas
- Recreational Equipment rental shops.

The majority of respondents indicated they would support the expansion and protection of non-motorized and motorized trail network and trail amenities in the County, as well as the development of a new public park in Ocqueoc Township to showcase Karst topography/underground river.

The top ten recreational activities that survey respondents enjoy are:

- 1. Fishing (80.00%)
- 2. Walking (76.36% each)
- 3. Boating/Sailing (74.55%)

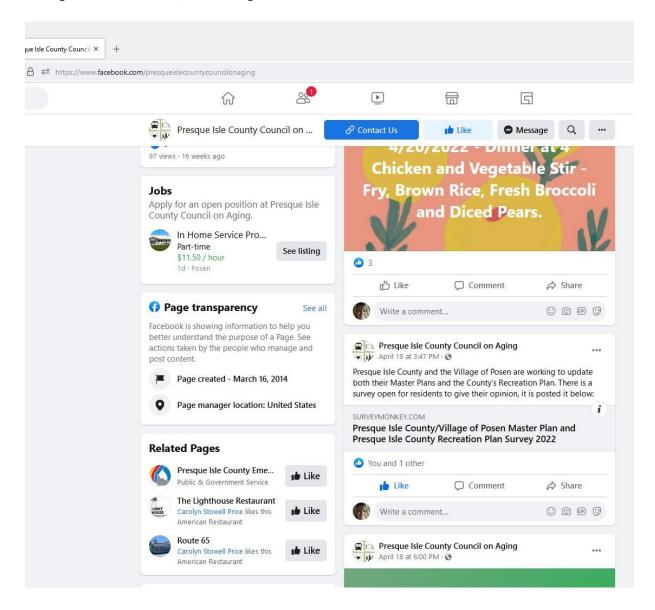
- 4. Hiking (69.09%)
- 5. Swimming (67.27%)
- 6. Bicycling (63.64%)
- 7. Wildlife/Nature Viewing (61.82%)
- 8. Kayaking (56.36%)
- 9. Festivals (54.55%)
- 10. Bird Watching, Canoeing, Camping and Concerts (50.91% each)

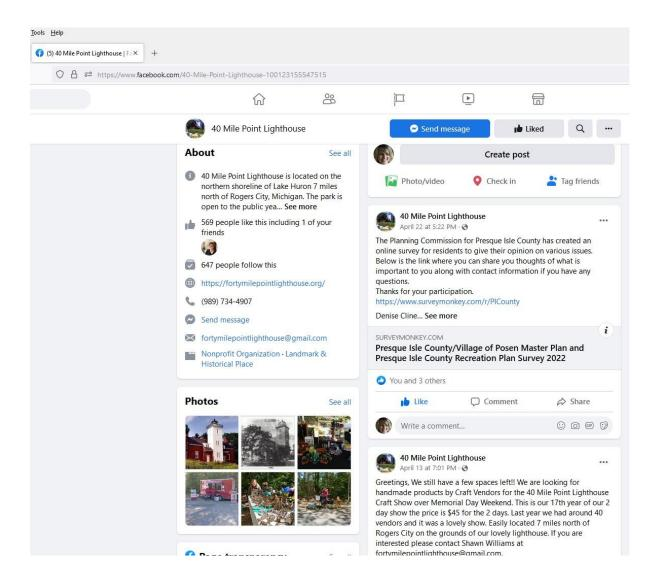
The majority of survey respondents (27%) or 48 respondents were of age 61 or older; (23%) or 42 persons were aged 41-60 years, and (18%) 32 respondents were of age 21-40 years old. While most of them live year-round in the County, 6 respondents have permanent residences outside the county.

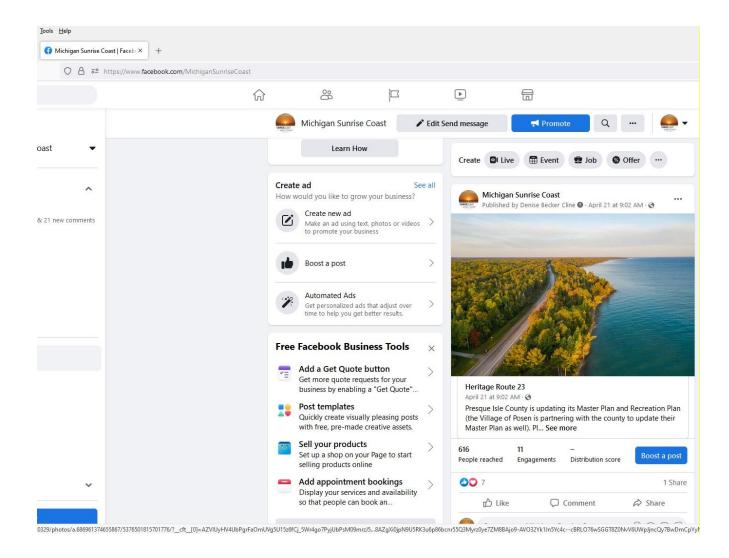
Following are images of the advertisements for the public input methods used in developing this recreation plan, as well as documentation of the final public hearing and adoption process. Documented public input received as part of the review of the draft plan is included in the **Appendix.** A copy of the Recreation Survey questions and responses is included as **Appendix.**

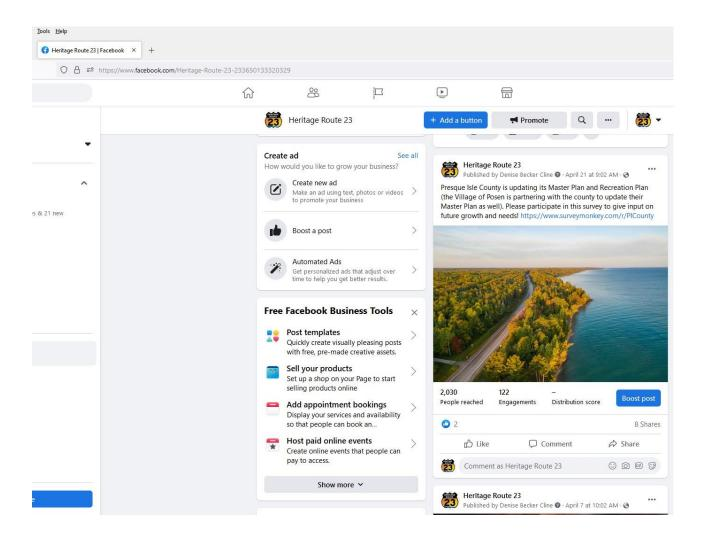
Online Recreation Survey Publicity

Recreation Plan Survey Advertised on Facebook Pages for Council on Aging, 40 Mile Point Lighthouse, Michigan's Sunrise Coast, and Heritage Route 23









Notice of Survey Publication Presque Isle Advance, Thursday, April 7, 2022

recommended as the tank

(continued on page 3)

County, Posen release survey for master plan update, ask for input

Presque Isle County and the village of Posen, with assistance from the Northeast Michigan Council of Governments are updating its master plans, which contains the community's long-term vision. In addition, the county is updating its five-year recreation plan in order to qualify for grant funding from the Michigan Department of Natural Resources.

The specific facilities appearing in the recreation plan include 40-Mile Point Lighthouse, Ocqueoc Outdoor Center and the 4-H Youth Garden at the county building.

The planning process incorporates a community participation element that

encourages input from citizens.

The county and the village have chosen to partner with each other to gather this public input in an online survey. They survey contains just over 30 questions and is available at https://www.surveymonkey.com/r/PlCounty. Citizens can pick up a hard copy of the survey at the Presque Isle County offices and the village of Posen offices.



Notice of Availability of Recreation Plan for 30 Day Review & Public Hearing



Nautical Paws program in Rogers City off to a doggone good start

by Peter Jakey
Managing Editor
A new program to
bring more dog owners into
downtown Rogers City has
been launched by Michigan Main Street executive direc-tor Alex Harimoto and Rog-ers City Girls Scouts Troop 8671.

It's already off to a doggone good start with the dog bowls, treat packs and the Nautical Paws decal

As of 2020, 45 percent of American households

own at least one dog.
"Nautical Paws is a
program designed to in-

crease dog friendliness in the city," said Harimoto. "It's really important to at-tracting new residents and tourists. Plus, dog owners are increasingly treating their dogs more like family. They really care about having a community that cares about them."

Harimoto said dog-friendliness is one of the first aspects of a community that dog owners check be-

fore moving.
"It is vital that we take advantage of this important market." said Harimoto.

Benefits of dogs in the downtown: dog walkers, particularly children and women, feel safer when walking their dog; increases habitual visitation of downtown; main street can become a regular route for people walking their dogs, increasing the chance they stop for a coffee or buy

Helps initiate community interaction, people stop to pet dogs creating a friendlier environment; and

deter pests.
For questions, please contact Harimoto at remainstreet@rogerscity.com or 989-734-0281.

Deputy kicked in the face by combative Onaway woman; fleeing and eluding

by Peter Jakey

Managing Editor
An Onaway woman is
being held on a \$100,000
bond following her arrest
over the weekend for suspected drunk driving, flee-ing and eluding and kicking a deputy in the face.

Jorgia Destiny-Rose Tulgestke will have to an-swer to at least three felony charges and more could be on the way in Alpena County for her conduct at MyMichigan Medical Center in Alpena where she is accused of spitting on of-ficers at the hospital.

On Tuesday, Tulge stke was arraigned in 89th District Court on charges of fourth degree flee and elude, felony; resisting and obstructing an officer, caus-ing injury, felony; resisting and obstructing, felony; and operating while impaired, misdemeanor.

She is being held on a \$100,000 bond to the full said sheriff Jo

Brewbaker of the Presque Isle County Sheriff's De-

Brewbaker said that Brewbaker said that officers were out on patrol in the early morning hours of Sunday and noticed a vehicle swerving in the area of M-68 and Schnepp



Jorgia Destiny-Rose Tulgestke Road, but when an attempt to make a traffic stop was made, Tulgestke kept driving.

"The vehicle continued on, not at a high rate, but would not stop," said Brew-

The vehicle went into

the ditch a few times on Schnepp, before coming to a rest

"She would not submit to a sobriety test and was very combative and arguentative. Plus, there was the strong odor of alcohol coming from her," Brew-

baker continued. She was brought back to the Presque Isle County Jail where she refused her chemical test rights as

issued by the magistrate se we could take her down to Alpena for a blood draw,' the sheriff said. "While putting her into the patrol car she kicked deputy Bry an McClelland in the face.

She was then transported the Alpena hospital where she continued to resist. After the blood draw was finally successful, she

was taken back to Rogers City where she remains jailed until her next court

New faces teaching classes at Rogers City schools

by Peter Jakey Managing Editor Rogers City Middle School/High School started the new school year with a new teacher, Isabell Wilson

Fresh out of Aquinas College in Grand Rapids, Wilson has been teaching Spanish, seventh-grade math, along with algebra part one and two. She is the first foreign language teacher in a few years. "The school used an

online program last year," said Wilson. "I'm not actu-ally teaching Spanish 2 be-cause I have the math classes. I should be taking it over next year." For now, she has two sections of Spanish 1.

Wilson moved to Rogers City with her family during her senior year of high school, but completed her studies as a homeschool student. Her family has been coming up north since 2008. "My first month has

gone great. People are super welcoming and it is crazy because I will go into town, I won't know them, but they will know me as the new Spanish teacher," she added "The teacher, staff and administration, everyone has been very welcoming, ev-eryone in the town has been really great. The kids are ne and I really like

wing is Caleb Karsten, who is teaching a health class and is student teaching physical education and

tions, I just need to finish my student teaching," said Karsten. "For student teach-ing, they allow you to go back to your region. I was

allowed to come back here."

He will officially
graduate with a bachelor's degree in teaching from Central Michigan Univer-

Karsten is a 2017 Rogers City High School gradu "I teach life skills and nutrition and safety," said

Karsten. "Today, I taught the five proponents of phys ical fitness and worked on a fitness plan

teaching ninth- thru 12th grade science as a long-term sub while attending Alpena Community College. 'We are doing an on

aber 3, 2022 • PRESQUE ISLE COUNTY ADVANCE • PAGE 3A



Madeline Hardies



line version this year since we don't have an actual teacher," said Hardies. "We are making it the best that we can and the kids are do ing really well with it and I am trying to help them the best that I can."

Caleb Karsten

Hardies did not stay away from her alma mater very long, graduating in 2021. She still may need three or four more years before getting her teaching

Rygwelski's Main Street TAKE OUT DELI

Call Ahead for Take Outs Check us Out on Facebook for Daily Lunch Specials Soups - Salads - Sandwiches Dine In, Take Out & Curbside Available

186 S. Third St., Rogers City • 989-474-9265 onday - Friday 11 am - 6 pm • Saturday 10 am - 3 pm & Sunday Clo

Notice of Hearing

Allis Township has scheduled a public hearing for Wednesday, November 23, 2022 at 3:00 p.m. at the Allis Township Hall to consider a special use remit request from Megan Ellenberger of the property at 6330 M-33, Onaway, MI 49765.

Mrs. Ellenberger is asking to put in an auto detailing business.

Comments of concern can be sent to
P.O. Box 609, Onaway, MI 49765 or call 989-330-0812 or can be made at the hearing

Presque Isle County Recreation Plan 30-Day Review

Notice is hereby given to any and all interested parties that Presque Isle County is seeking public comment on the Five-Year 2023-2027 Parks and Recreation Plan.

An electronic copy of the Plan can be viewed on the NEMCOG website www.discovernortheastmichigan.org/downloads/presque_isle_county_recreation_ plan_20232027_draft.pdf

A physical copy of the plan is available at the Presque isle County Courthouse, 151 East Huron Avenue, Rogers City, Mi, 49779. Additional physical copies of the plan were made available at all libraries within Presque Isle County.

e required 30-day public review and comment period will begin on November 3, 2022, and will d on December 3, 2022

Presque Isle County residents are asked to submit comments in writing via email to exymanski@nemcog.org or via mail to Mike Libby, Presque Isle County Planning Commission, at 106 East Huron Avenue, Suite B, Rogers City, MI, 49779.

A follow-up public hearing will take place at the Presque Isle County Courthouse, 151 East Huron Avenue, Rogers City, MI, 49779 for the Presque Isle County Board of Commissioners' meeting on December 8, 2022, at 4 pm. Any and all input is greatly appreciated.

BALLIC IVNOU

Presque Isle County Planning Commission Recommendation of Adoption

Presque Isle County Recreation Plan

WHEREAS, the Presque Isle County has undertaken a 5-Year Recreation Plan update which describes the physical features, existing recreation facilities, and the desired actions to be taken to improve and maintain recreational facilities during the period of 2022-2027, and,

WHEREAS, an online recreation survey was published on April 2, 2022, and remained open for public input until September 23, 2022, providing residents with an opportunity to comment and guide recreation within Presque Isle County, and

WHEREAS, the Presque Isle County Planning Commission October 26, 2022, approved the plan for the 30-day public review period, and

WHEREAS, a public notice was published in the Presque Isle County Advance on November 3, 2022, which began the 30-day public review period for the draft plan.

WHEREAS, a public hearing of the County Board of Commissioners is scheduled for December 8, 2022, to provide residents the opportunity to ask questions and express opinions on the recreation plan.

NOW, THEREFORE BE IT RESOLVED, that the Presque Isle County Planning Commission recommends to the Presque Isle County Board adoption of the Presque Isle County Recreation Plan upon the completion of the 30-day public review period.

Nave:

reas.	8	Nays.	Absent. 2
			pted at a meeting of the Presque Isle County
Planning	g Commission held o	n November 17, 2022.	
Date: /	Vov 17,26	522	Signature: James Zahakeske Name/Tittle: James Iakskesk Chairman

Abcont:

Presque Isle County Board of Commissioners Resolution of Adoption

Presque Isle County **Board of Commissioners**



Resolution 2022- 21

Recreation Plan Resolution of AdoptionPresque Isle County

WHEREAS, Presque Isle County has developed a five-year Parks and Recreation Plan which describes the physical features, existing recreation facilities, and desired actions to be taken to improve and maintain recreation facilities during the five-year period that begins in 2023 and ends on December 31, 2027; and

WHEREAS, the plan has been developed in accordance with the Michigan Department of Natural Resources requirements for a Community Recreation Plan; and

WHEREAS, a public survey was opened on March 21, 2022, and published in the Presque Isle Advance on April 7, 2022, and available on additional Facebook group sites. The public survey was open from March 21, 2022, until May 30, 2022, to provide an opportunity for citizens to share ideas and express opinions regarding the future of parks and recreation in Presque Isle County; and

WHEREAS, a draft Recreation Plan was made available for review and public comments for 30-days at the Presque Isle County Courthouse, all Library branches, and on the Northeast Michigan Council of Governments website:

http://www.discovernortheastmichigan.org/downloads/presque_isle_county_recreation_pl an 20232027 draft.pdf

151 E. Huron Ave P.O Box 111 Rogers City, MI 49771

WHEREAS, a public hearing with the Presque Isle County Board of Commissioners was whereas, a public reality will the Presque Isle County Doard of Continuous 48 held on December 8, 2022, at 4 pm, at the Presque Isle County Courthouse, 151 E. Huron Ave, Rogers City, Michigan, 49779 to provide an opportunity for citizens to express opinions, ask questions, and discuss all aspects of the Parks and Recreation Plan; and

NOW, THEREFORE BE IT RESOLVED, on December 8, 2022, that the Presque Isle County Board of Commissioners hereby adopts said Parks and Recreation Plan as a guideline for recreation improvements for Presque Isle County.

Motion by Commissioner Chappa and seconded by Commissioner Shutes to adopt the above resolution.

Ayes: Shutes, Altman, Chappa Nays: None Absent: Darga, Gapczynski Motion carried by roll call vote.

STATE OF MICHIGAN

Ss.

J. hereby certify that the foregoing is a true and complete copy of Resolution 2022-21 adopted by the County Board of Commissioners at a regular meeting held on December 3, 2022, and I further certify that the public notice of such meeting was given as provided by law.

STATE OF MICHIGAN	}
	} ss.
COUNTY OF PRESQUE ISLE	}

I, Ann Marie Main, Clerk of the County of Presque Isle, do hereby certify that the attached minutes are a true copy of the proceedings from a regular meeting of the Presque Isle County Board of Commissioners held on **December 8**, 2022.

9,20,23

Ann Marie Main

Presque Isle County Clerk

Minutes of the Presque Isle County Board Meeting (including Public Hearing)

The Board of Commissioners for the County of Presque Isle met on Thursday, December 8, 2022, at 4:00 p.m.

Chairman Altman called the meeting to order and Commissioner Altman led the Board in the Pledge of Allegiance. Commissioner Altman gave the prayer and the Clerk called the roll.

Commissioners present: Carl Altman, John Chappa, Nancy Shutes Commissioners excused: Lee Gapczynski, Michael Darga

Motion by Commissioner Shutes and seconded by Commissioner Chappa to approve the agenda with one addition.

1. Transfer of ownership of Emergency Services Trailer

Ayes: All, Motion carried by a majority vote.

Motion by Commissioner Chappa and seconded by Commissioner Shutes to approve the minutes of November 23, 2022 as presented.

Ayes: All, Motion carried by a majority vote.

CLAIMS AUDIT

Motion by Commissioner Shutes and seconded by Commissioner Chappa to approve the Claims Audit of December 6, 2022 in the amount of \$164,499.20.

Ayes: Chappa, Shutes, Altman

Nays: None

Excused: Gapczynski, Darga Motion carried by roll call vote.

CITIZENS APPEARING BEFORE THE BOARD

Rachel Goodstein, Rogers City resident inquired on the processes to apply for committee positions.

OLD BUSINESS

None

NEW BUSINESS

PUBLIC HEARING - COUNTY RECREATION PLAN 2023-2027

Public hearing opened at 4:12 p.m.

No public spoke

Public hearing closed at 4:13 p.m.

RECREATION PLAN RESOLUTION OF ADOPTION PRESQUE ISLE COUNTY

WHEREAS, Presque Isle County has developed a five-year Parks and Recreation Plan which describes the physical features, existing recreation facilities, and desired actions to be taken to improve and maintain recreation facilities during the five-year period that begins in 2023 and ends on December 31, 2027; and

WHEREAS, the plan has been developed in accordance with the Michigan Department of Natural Resources requirements for a Community Recreation Plan; and

WHEREAS, a public survey was opened on March 21, 2022, and published in the Presque Isle Advance on April 7, 2022, and available on additional Facebook group sites. The public survey was open from March 21, 2022, until May 30, 2022, to provide an opportunity for citizens to share ideas and express opinions regarding the future of parks and recreation in Presque Isle County; and

WHEREAS, a draft Recreation Plan was made available for review and public comments for 30-days at the Presque Isle County Courthouse, all Library branches, and on the Northeast Michigan Council of Governments website:

http://www.discovernortheastmichigan.org/downloads/presque_isle_county_recreation_plan_202 32027 draft.pdf

WHEREAS, a public hearing with the Presque Isle County Board of Commissioners was held on December 8, 2022, at 4 pm, at the Presque Isle County Courthouse, 151 E. Huron Ave, Rogers City, Michigan, 49779 to provide an opportunity for citizens to express opinions, ask questions, and discuss all aspects of the Parks and Recreation Plan; and

NOW, THEREFORE BE IT RESOLVED, on December 8, 2022, that the Presque Isle County Board of Commissioners hereby adopts said Parks and Recreation Plan as a guideline for recreation improvements for Presque Isle County.

Motion by Commissioner Chappa and seconded by Commissioner Shutes to adopt the above resolution.

Ayes: Shutes, Altman, Chappa

Navs: None

Absent: Darga, Gapczynski Motion carried by roll call vote.

BUILDING AND ZONING ANNUAL REPORT

MOTION BY Commissioner Chappa and seconded by Commissioner Shutes to receive and file the Building and Zoning Annual report as presented by the Building and Zoning Administrator Michael Libby.

Ayes: All present members, motion carried by majority vote.

COURTHOUSE ASSESSMENT

Lisa Wrate of Lisa Wrate Architect, PLLC along with Mark Lawryn, (PE Mechanical Engineer) presented the board with the findingss of a recent study done on the Presque Isle Courthouse and Sheriff Department buildings along with a draft of proposals for the board to consider when planning for any remodeling, updating of the county building.

TRANSFER OF OWNERSHIP - EMERGENCY SERVICES COMMAND TRAILER

Motion by Commissioner Chappa and seconded by Commissioner Shutes to transfer the ownership of the mobile command trailer to the Alpena County Search and Rescue.

Ayes: Altman, Chappa, Shutes

Nays: None

Absent: Darga, Gapczynski Motion carried by roll call vote.

COMMITTEE APPOINTMENTS

DEPARTMENT OF HEALTH AND HUMAN SERVICES BOARD

Commissioner Altman nominated Cynthia Szymanski. After three calls for further nominations and there being none, a motion was made by Commissioner Altman and seconded by Commissioner Chappa to close the nominations and the Clerk be instructed to cast an unanimous ballot appointing Cynthia Szymanski to the Department of Health and Human Services Board for a three year term expiring 10-31-2025.

Ayes: All, motion carried by majority vote.

PLANNING COMMISSION (4)

Commissioner Altman nominated James Zakshesky. Commissioner Shutes nominated Jerry Counterman. Commissioner Chappa nomintated Dennis Budnick. After three calls for further nominations and there being none, a motion was made by Commissioner Altman and seconded by Commissioner Chappa to close the nominations and the Clerk be instructed to cast a unanimous ballot appointing James Zakshesky, Jerry Counterman and Dennis Budnick to the Planning Commission for three-year terms expiring 12/31/2025.

Ayes: All, motion carried by majority vote.

ZONING BOARD OF APPEALS (2)

Commissioner Shutes nominated Nyle Wickersham. Commissioner Chappa nominated Eugene Krueger. After three calls for further nominations and there being none, a motion was made by Commissioner Altman and seconded by Commissioner Chappa to close the nominations and the Clerk be instructed to cast a unanimous ballot appointing Nyle Wickersham and Eugene Krueger to the Zoning Board of Appeals for three-year terms expiring 12/31/2025.

Ayes: All, motion carried by majority vote.

ECONOMIC DEVELOPMENT BOARD (5)

Commissioner Altman nominated Gary Nowak and David Traflet, Commissioner Chappa nominated Erik Nadolsky and Andrew Stone, Commissioner Shutes nominated Scott Pauly. After three calls for further nominations and there being none, a motion was made by Commissioner Altman and seconded by Commissioner Shutes to close the nominations and the Clerk be instructed to cast a unanimous ballot appointing Gary Nowak, David Traflet, Erik Nadolsky, Andrew Stone and Scott Pauly to the CDC/EDC Board for a two year term expiring 12/31/2024.

Ayes: All, motion carried by majority vote.

Three seats remain vacant.

PRESQUE ISLE COUNTY ROAD COMMISSION (1)

Commissioner Altman nominated Robert Macomber, Commissioner Chappa nominated Wayne Vermilya. After three calls for further nominations and there being none, a motion was made by Commissioner Altman and seconded by Commissioner Chappa to close the nominations. Roll call vote by Clerk:

Shutes - Macomber Chappa - Vermilya Altman - Macomber

Robert Macomber is appointed to a 6 year term ending 12/31/2028

Ayes: All, motion carried by majority vote.

CONTRACT EXTENSION - DARRIN DARGA

Motion by Commissioner Shutes and seconded by Commissioner Chappa to extend the contract between the County Clerk and Darrin Darga until January 31, 2023.

Ayes: Chappa, Shutes, Altman

Navs: None

Absent: Darga, Gapczynski Motion carried by roll call vote.

APPLICATION FOR GRANT MEDICAL MARIHUANA OPERATION AND OVERSIGHT GRANT

Motion by Commissioner Chappa and seconded by Commissioner Altman to authorize the chair to sign a grant application in the amount of \$1,502.00 to the Michigan Department of Licensing and Regulatory Affairs for the purpose of educational materials related to the Medical Marihuana Act. District Health Department #4 will file the application on behalf of the counties in their district.

Ayes: Shutes, Altman, Chappa

Nays: None

Absent: Darga, Gapczynski Motion carried by roll call vote.

2023 LEGAL SERVICES - PUBLIC DEFENDER CONTRACT

Motion by Commissioner Shutes and seconded by Commissioner Chappa to authorize the Chair to sign the agreement for legal services between Presque Isle County and Michael Vogler and James Gilbert for the 2023 year.

Ayes: Altman, Chappa, Shutes

Nays: None

Absent: Darga, Gapczynski Motion carried by roll call vote.

COMMITTEE MEETINGS

Commissioner Altman reported on the Finance Committee meeting held December 6, 2022.

OTHER GOVERNMENT OFFICIALS

Airport Manager Alan Stiller reported on matters at the airport.

COMMISSIONER COMMENT

Commissioner Shutes wished all Happy Holidays.

DISTRICT COMMISSIONER REPORTS

Commissioner Chappa reported on attending the Northeast Michigan Community Services Agency (NEMCSA) meeting.

Commissioner Shutes reported on attending the Rogers City Area Senior Center and the Presque Isle Council on Aging meetings.

Commissioner Altman reported on attending the Michigan Works and District Health Dept. #4 meetings.

CORRESPONDENCE

None

PAYROLL

Motion by Commissioner Chappa and seconded by Commissioner Shutes to authorize per diem and mileage for this meeting.

Ayes: Chappa, Shutes, Altman

Nays: None

Excused: Gapczynski, Darga

ADJOURN

Motion by Commissioner Altman and seconded by Commissioner Chappa to adjourn until Friday, December 30, 2022 at 9:30 a.m., subject to call of the Chair.

Ayes: All, Motion carried by a majority vote.

Thereupon the Board adjourned at 5:45 p.m.

DATE December 30, 2022

Copies of Submittal Letters



Northeast Michigan Council of Governments

80 Livingston Blvd Suite U-108 | PO Box 457 | Gaylord, MI 49734 | Voice: 989.705.3730 | Fax: 989.705.3729 | nemcog.org

December 18, 2023

Doug Baum, Executive Director Northeast Michigan Council of Governments (NEMCOG) dbaum@nemcog.org

Re: Presque Isle County Recreation Plan 2023-2027

Dear Mr. Baum,

Please find an attached final copy of the Recreation Plan which was adopted by the Presque Isle County Board of Commissioners on December 8, 2022. The plan will serve as a guide for improvements of recreational opportunities over the next five years.

Please do not hesitate to contact me with any questions you may have.

Sincerely,

Eric Szymanski Regional Planner

Northeast Michigan Council of Governments (NEMCOG)

Regional Cooperation Since 1968

Alcona * Alpena * Cheboygan * Crawford * Emmet * Montmorency * Oscoda * Otsego * Presque Isle

Equal Oppportunity

Employer



Northeast Michigan Council of Governments

80 Livingston Blvd Suite U-108 | PO Box 457 | Gaylord, MI 49734 | Voice: 989.705.3730 | Fax: 989.705.3729 | nemcog.org

December 18, 2023

James Zakshesky, Chair Presque Isle County Planning Commission Attn: Michael Libby, County Build & Zoning Dept pibuild@picounty.org

Re: Presque Isle County Recreation Plan 2023-2027

Dear Mr. Zakshesky & Mr. Libby,

Please find an attached final copy of the Recreation Plan which was adopted by the Presque Isle County Board of Commissioners on December 8, 2022. The plan will serve as a guide for improvements of recreational opportunities over the next five years.

Please do not hesitate to contact me with any questions you may have.

Sincerely,

Eric Szymanski Regional Planner

Northeast Michigan Council of Governments (NEMCOG)


Regional Cooperation Since 1968

Alcona * Alpena * Cheboygan * Crawford * Emmet * Montmorency * Oscoda * Otsego * Presque Isle

___ An

Equal Oppportunity Employer

Chapter 5



Goals & Objectives/Action Plan

Chapter 5 – Goals & Objectives/Action Plan

General Goal for Recreation in Presque Isle County

Ensure the preservation of recreational resources at a level that will meet the needs of permanent and seasonal residents and visitors.

Identified Objectives

- 1. Expand the County's role as a recreation provider by adopting and maintaining a Recreation Plan with updates at five-year intervals and by relying on citizen volunteer services and support.
- 2. Identify and apply for appropriate grant funding for recreation projects.
- 3. Maintain and improve the 40 Mile Point Lighthouse facilities, as existing and future needs require.
- 4. Maintain and improve Ocqueoc Outdoor Center as a place for outdoor recreation and education.
- 5. Encourage the expansion and connection of snowmobile/motorized trails and non-motorized trails within the County.
- 6. Promote tourism and economic growth through recreation facilities development and management.
- 7. Promote and facilitate activities for youth through MSUE 4-H programs.
- 8. Establish a working relationship with the DNR in the provision of outdoor recreational opportunities.
- 9. Install wayfinding signage to direct visitors to and within area recreational facilities.
- 10. Provide a balance of recreational amenities which cater to the aging population to increase the desirability of the community to retirees.
- 11. Provide recreational amenities oriented toward younger persons and families to increase the livability of the community, attract young families to the area and retain older youth.
- 12. Improve the overall local economy by enhancing the livability of the community to attract entrepreneurs and encourage the creation of new tourism-based jobs.
- 13. Improve the economy of the Presque Isle County area by marketing the area as part of a destination package that offers year-round tourism.
- 14. Support the US 23 Heritage Route Presque Isle County Team in their efforts to promote the area as a recreation destination.

15. Support the Pure Michigan Sunrise Coast campaign.

The action plan is presented below. Anticipated funding sources will be in the form of cash from the County general fund, non-profit organizations, private contributions, donated labor and materials, and several grant sources. MDNR grant sources include the Michigan Natural Resources Trust Fund, Recreation Passport Grants, and Land & Water Conservation Fund Grants. MDEQ grant sources include Clean Michigan Initiative and Coastal Management. MDOT funding for non-motorized transportation improvements is the Transportation Alternatives Program. Other appropriate grant programs will be explored as needed.

TABLE 5-1 Capital Improvements & Programs – Five Year Plan¹

40- Mile	40- Mile Point Lighthouse Park				
Year	Improvement or Program	Estimated Cost/Anticipated Funding Source			
2023-2027	 Continue renovations to Lighthouse with 40 Mile Point Lighthouse Society continuing operations. Continue "Night at the Lighthouse" in early Oct., and continue other special events On-site caretaker Signage (trees, flora, etc.) Conversion of Fog Signal Building to a museum. Virtual Video kiosk (with views of the interior) to be placed in Fog Signal Building to help meet ADA compliance. Handicap-accessible restroom entrance Pave from circle drive to in front of the lighthouse. 	 County funds, plus Society funds and inkind Society funds County funds County funds, society funds, in-kind, and grant programs including MDNR and historic grant sources. \$2,500 TBD \$10,000 \$10,000 \$9,000 			

¹ All costs are estimates only 2023. Actual costs may be less than or greater than the estimates. Projects may be implemented contingent upon the availability of grant funding and are not listed in any prioritized order.

_

Glawe School				
Improvement or Program	Estimated Cost/Anticipate d Funding Source			
 Continue artifact search 40 Mile Point Lighthouse Society to continue operations 	 Donations Society Funds 			
 Addition of a Bell Tower to Glawe School. Continue improvements, maintenance, and renovations by County with assistance from the 40 Mile Point Lighthouse Society. 	3. \$14,000 5. \$3,000			
	Improvement or Program 1. Continue artifact search 2. 40 Mile Point Lighthouse Society to continue operations 3. Addition of a Bell Tower to Glawe School. 4. Continue improvements, maintenance, and renovations by County with assistance from the 40 Mile Point Lighthouse			

Ocqueo	c Outdoor Center ²	
YEAR	PROJECT	EST. COST ³
	General Upgrades	
	 Inspect and upgrade/replace roofs as needed* 	\$70,000
	2. Control pest issues*	\$4,000
	Upgrade wiring*	\$30,000
	Repair and replace sidewalks*	\$12,000
	Update heating/cooling in all buildings*	\$40,000
	6. Turn log cabin into a heritage center with exhibits; pest control*	\$60,000
	Repair or replace septic tank/drain field*	\$25,000
27	8. Upgrade outdoor lighting	\$15,000
502	9. Construct open-air pavilion, fire circle, and install pit toilets*	\$50,000
2023-2027	10. Maintain and expand trail system to tie in with adjacent trails	\$10,000
023	11. Weatherproof buildings	\$10,000
7(12. Upgrade entrance ramps to meet building codes for accessibility	\$21,000
	13. Replace/enlarge entry awnings	\$5,000
	14. Renovate Counselor's Building	\$40,000
	15. Fishing platform	\$25,000
	16. New windows/screens	\$40,000
	17. Continue marketing campaign with ads, open house, letters,	\$10,000
	fundraising committee.	
	18. Repair entrance and perimeter fencing	\$5,000

² Projects denoted with an "*" are considered higher priority projects for the Ocqueoc Outdoor Center

³ Funding sources include MNRTF, Recreation Passport, & LWCF grants; local foundations/grants; donations; & in-kind services.

Ocqueoc Outdoor Center, Continued:				
YEAR	PROJECT	EST. COST		
	New Garage Craft Classroom			
2023-2027	 Outfit the woodworking shop with all necessary equipment and furnishings. 	\$3,500		
	Former Caretaker Residence*			
2023-2027	 Renovate building into a health station 	\$75,000		
	Bunkhouses			
2023-2027	Replace lights with caged lights	\$2,000		
	Archery & Shooting Range			
2023-2027	 Create a comprehensive plan to re-design and renovate the current archery and shooting range. 	\$7,000		

Non-Motori	Non-Motorized Trails				
YEAR	PROJECT	Estimated Cost and Anticipated Funding Source			
2023-2027	 Development of a trail on Rogers City Spur or a similar route connecting NEST to Rogers City Development of trail connecting Onaway to Onaway State Park and Black Mountain Recreation Area Development of trail or bike lane connecting Millersburg Historic Depot to Ocqueoc Falls Park Trailhead facility in Village of Posen (restrooms, parking, bathrooms, pavilion) Trailhead facility in Onaway (restrooms, parking, bathrooms, pavilion) North Eastern State Trail – trailside amenities including signs, benches, and overlooks – at scenic locations outside of communities. Trail loop and birding overlook of Duck Lake (in Posen and/or Krakow Township) Bench site and interpretive sign about Big Cut in Bismarck Township Promotional materials Trail development for horseback riders Trail from US 23 to Ocqueoc Outdoor Center Trail from Onaway to Allis Twp Park Trail from Allis Twp Park to High Country Pathway Extend Presque Isle Twp Trail to Besser Natural Area 	Township funds, county funds, city funds, in-kind, MDNR, MDOT, Top of MI Trails Council. Costs are to be determined per individual project scope.			

Motorized Trails				
YEAR	PROJECT	Estimated Cost and Anticipated Funding Source		
2023-2027	 Snowmobile trails into Posen Village Work with DNR and other local agencies to open roads in State facilities to snowmobiles. 	Township funds, county funds, village funds, in-kind, MDNR, MDOT, Snowmobile Associations 1-2 - TBD		

General Basis for Action

There are several issues pertinent to recreation planning in the County:

- 1. The area has a significantly older population. Individuals 65 years of age and older comprise an estimated 22.7% of the population of Presque Isle County, compared to the state average of 16.8%. The majority of in-migration is also due to the relocation of persons aged 60 or older. Therefore, thought must be given to planning for this large population group which has the time and desire for age-appropriate recreational activities.
- 2. It is estimated that just under one-third of the population (30.7%) of Presque Isle County is under the age of 45. Due to its rural nature, the county offers little in the way of commercial recreation for young people. An abundance of active recreational activities is needed.
- 3. Presque Isle County's estimated median household income as of 2020 is \$48,734 compared to that of the State average of \$59,234. Accordingly, to truly be accessible, recreation must also be affordable.
- 4. Natural beauty and history abound in Presque Isle County. It is important to those planning for its growth and development that effort be made to balance ecological concerns with tourism potential. The protection of natural resources and scenic areas must be a key element of the planning process.
- 5. The issue of improving the local economy by establishing the area as a premier recreation destination is of utmost importance. The loss of industrial jobs and the closing of businesses have forced communities to take a new look at employment and the future of jobs in northeast Michigan. The County sees an opportunity to re-make itself into a premier tourism destination by capitalizing on its location on Lake Huron. The attraction of visitors to coastal recreational amenities has the potential to create not only direct tourism-related jobs but also to increase sales at local establishments which serve those visitors (i.e. local motels, cottage rentals, watercraft rentals, restaurants, resorts, grocery stores, gas stations, etc.). In addition, the City strives to create a community with a defined sense of place and a high livability/quality of life factor which will attract young families who have the option of work mobility (telecommuters) or who have the potential to be entrepreneurs. This livability/quality of life factor will also help to retain youth who otherwise would leave the area upon reaching adulthood.

With these issues in mind, other factors to be considered in recreational planning for the County include:

1. Development of recreation opportunities that are appropriate to the area's major population groups. Both active and passive recreation opportunities require easy access to allow use by those with limited transportation and resources, including the elderly and youth of the area.

- 2. Development and maintenance of recreational opportunities for people with diverse incomes, including recreation available at a no-cost or low-cost basis, as well as appealing to upscale, urban visitors.
- 3. Maintenance and operation of existing and new recreational facilities in a manner that preserves their ecological and scenic value, with limited staff.

Basis For Capital Improvements

The following goals, objectives, and actions were developed directly from the input received at the public input sessions conducted as part of the 2022 Recreation Plan, as well as from current input received from the County Planning Commission, volunteer groups, and the online recreation survey.

40 Mile Point Lighthouse

GOAL: Presque Isle County Board of Commissioners and 40 Mile Point Lighthouse Society is committed to the historically correct restoration and continued operation of this site as a key recreation and tourism site in Presque Isle County and Northeast Michigan Region.

Objective 1: Restoration of the lighthouse

Action 1: Continue renovations to Lighthouse with the 40 Mile Point Lighthouse Society continuing operations

Action 2: Convert the Fog Signal building into a museum

Objective 2: Maintain operations

Action 1: 40 Mile Point Lighthouse Society to maintain operations

Objective 3: Provide disabled visitors with a lighthouse experience

Action 1: Handicap accessible entrance to outdoor restroom

Action 2: Virtual Video tour & Video Kiosk

Objective 4: Provide visitor experience

Action 1: Continue existing special programs and events, such as "Night at the Lighthouse" in October; Open House/Arts/Crafts Show in May; and Encampment/Rendezvous in July.

Action 2: Expand events

Action 3: Expand marketing

Action 4: Expand the paved area from circle drive to the front of the lighthouse.

Glawe School

GOAL: To preserve and promote the historical significance of this one-room schoolhouse from 1885.

Objective 1: Continue operations and efforts of the Glawe School (volunteer) Committee.

Action 1: Continue to secure donations and committee funds

Action 2: Continue photographs and artifacts search of the Glawe School and other one-room schoolhouses.

Action 3: Addition of bell tower.

<u>Basis for Action</u>: Due to historic restrictions, the lighthouse cannot be made completely ADA-accessible. Therefore, the Lighthouse Society would like to provide a unique experience to disable visitors by allowing them to view the interior of the lighthouse on a screen at a kiosk. In northeast Michigan, over 38% of residents are classified as having some type of disability. Furthermore, National Scenic Byways has reported that people interested in visiting historic sites make up 20% of travelers on scenic byways/heritage routes and they are, on average, 51 years of age. These facts, along with the high number of older resident visitors, make disabled access a priority.

Enhancing the availability and exhibits at the Glawe Schoolhouse would add to the variety of historical features for the public to visit and learn about at the 40-Mile Lighthouse Point site.

The 40 Mile Point Lighthouse and the Glawe School are popular tourism draws for the area and need to be maintained. The Michigan Economic Development Corporation reports that over 13% of visitors that visit coastal northeast Michigan stop at a historic site.

Ocqueoc Outdoor Recreation Center

<u>GOAL</u>: To provide a unique gathering place in a relaxed, natural environment for educational, recreational, and social activities. The preservation and improvement of this site is important not only for the operation of an outdoor recreational facility but because of its historical significance as a former CCC camp.

<u>Objective 1</u>: Have the Center open for public and private use from Spring through Fall, weather permitting.

Action 1: Add supplemental heating /cooling in all buildings

Action 2: Weatherproof buildings

Objective 2: Renovate the former caretaker's residence into a health station.

Action 1: Remodel residence into the health station

Objective 3: Create a "Heritage Center" museum emphasizing the New Deal CCC Era in the County.

- **Action 1:** Evaluate the scope of work needed to upgrade the log cabin building into a museum
- **Action 2:** Eliminate pests (bats and insect damage to the wood logs) in the log cabin building
 - Action 3: Create exhibits and signage

Objective 4: Continue to provide an educational facility for youth.

- **Action 1**: Host training programs for children in area schools
- **Action 2:** Advertise the availability of the Center's facilities
- **Action 3:** Work with youth groups and other volunteers to provide new equipment/facilities needed to enhance educational programming at the Center

Objective 5: Provide an upgraded facility to expand possible uses.

- **Action 1**: Schedule a work bee day in May to clean up the beach and camp
- **Action 2**: Maintain the existing maintenance positions
- Action 3: Upgrade outdoor lighting
- Action 4: Develop an open-air pavilion by the lakeside with fire pit and pit toilets
- **Action 5**: Develop a trail system that ties into adjacent trail systems (hike, bike, equestrian use)
- Action 6: Upgrade building entrance ramps to meet building codes for accessibility
- Action 7: Renovate the Counselor's building
- **Action 8**: Upgrade wiring in all buildings as needed

Action 9: Update heating/cooling in all buildings

Action 10: New fishing platform

Objective 6: Keep up on the maintenance of the facility.

Action 1: Maintain a list of maintenance tasks for each building

Action 2: Control pest issues

Action 3: Repair and replace sidewalks

Action 4: Inspect and replace roofs as needed

Action 5: Repair and expand entry awnings

Action 6: Re-build fire pit and seating by the lakeside

Action 7: New windows/screens

Action 8: Replace and or repair the septic tank/drain field

Action 9: Seasonal clean-up of lake & camp area

Action 10: Replace lights with caged lights in bunkhouses

Action 11: Repair fencing at the entrance and along the perimeter of the property

Objective 7: Increase knowledge of the facility to area residents and visitors.

Action 1: Place ads in local tourism guides

Action 2: Hold an open house for the public

Action 3: Direct mailings to target groups

Action 4: Continue the work of the fundraising committee

Action 5: Create Heritage Center/Museum

Action 6: Install interpretive and wayfinding signage

<u>Basis for Action</u>: The Ocqueoc Outdoor Center is a unique recreational and historic facility that is badly in need of repairs, maintenance, and upgrades. This facility has great potential for use by schools, the community, and private groups. If properly upgraded, it could serve as a regional draw for locals and visitors alike. Its unique setting, its history, and its proximity to many other recreational amenities only serve to reinforce its importance to the community.

Non-Motorized Trails

GOAL: Expand and promote the network of trail systems in the area.

Objective 1: Expand the non-motorized trail network.

- **Action 1**: Development of trail on Rogers City Spur or similar route connecting NEST to Rogers City
- **Action 2**: Development of trail connecting Onaway to Onaway State Park and Black Mountain Recreation Area
- **Action 3**: Development of trail or bike lane connecting Millersburg Historic Depot to Ocqueoc Falls Park.
- **Action 4**: Trail loop and birding overlook of Loon Lake (in Posen and/or Krakow Township)
- Action 5: Trail from US 23 to Ocqueoc Outdoor Center
- Action 6: Trail from Onaway to Allis Twp Park
- Action 7: Trail from Allis Twp Park to High Country Pathway
- Action 8: Extend Presque Isle Twp Trail to Besser Natural Area

Objective 2: Expand motorized trail networks.

- **Action 1:** Plan for snowmobile trails into Posen for access to businesses.
- **Action 2:** Work with DNR and other local agencies to open up new areas to snowmobilers

Objective 3: Provide trail amenities for trail users

- Action 1: Trailhead facility in Village of Posen (restrooms, parking, bathrooms, pavilion)
- **Action 2**: Trailhead facility in Onaway (restrooms, parking, bathrooms, pavilion)
- **Action 3**: North Eastern State Trail trailside amenities including signs, benches, and overlooks at scenic locations outside of communities.
- Action 4: Bench site and interpretive sign about Big Cut in Bismarck Township

Objective 4: Expand knowledge of area trail systems

- **Action 1**: Develop promotional materials
- **Action 2**: Continue to support US 23 Heritage Route efforts

Action 3: Support other regional marketing efforts

<u>Basis for Action</u>: Trails and ecotourism in Presque Isle County rival those in any other part of the country. There are over 700 miles of nonmotorized trails in Presque Isle, Alpena, and Alcona counties alone as well as over 250 "greenway" attractions. This area has a huge potential for visitor development due to its natural resources. Due to the economic struggles of the area (with an unemployment rate above 8% and in recent years as high as 18%) tourism development is greatly needed.

Snowmobiling in Presque Isle is a popular winter recreational activity and is important to the local economy. While the trail system is extensive through the west and central portions of the County, there is no connection to Rogers City or the east side of the County. Discussions are ongoing to open the "Posen spur" of the Alpena to Mackinaw City Rail-to-Trail facility. The MDNR and the Presque Isle Sno-Trails Club are instrumental in these actions. The Sno-Trails Club is also working to identify a trail north from Rogers City connecting to the Silver Creek Trail near the mouth of the Ocqueoc River. This *Recreation Plan* supports the expansion and linkage of the snowmobile system in Presque Isle County. These trails are not only used for wintertime snowmobiling but are available year-round for multiple uses.

This *Recreation Plan* supports the concept of a ten-mile trail system that would connect the Rogers City trail system to the Presque Isle Township trail system. The opening of the "Posen spur" would achieve half this goal. The remaining seven miles from Swan River to Old State Road in Thompson's Harbor State Park would need to be constructed, as well as a two-mile connector from Thompson's Harbor State Park to the existing trail on Grand Lake Road.

In summary, this *Recreation Plan* supports the goal of multi-purpose trail expansion and linkage throughout Presque Isle County.

US 23 Heritage Route

Following are the goals and objectives which are part of the 2015-2019 US 23 Corridor Management Plan. Presque Isle County fully supports the goals of the US 23 Heritage Route Management Council and Presque Isle County Team. Please refer to that plan for detailed strategies for each objective.

Goal for Attractions: Encourage the preservation, maintenance, improvement, and expansion of natural, recreational, historical, and cultural attractions along the US 23 Heritage Route.

Objective 1: Work with local communities to preserve, maintain, improve, and expand attractions along the route.

Goal for Highway Safety & Multimodal Transportation: Ensure that the US 23 Heritage Route remains safe and inviting for all modes of transportation.

Objective 1: Ensure that US 23 is an enjoyable driving experience for the automobile traveler.

Objective 2: Ensure that alternative forms of transportation are available along US 23.

Goal for Community Development: Encourage the communities along the US 23 Heritage Route to continue to improve their attractiveness.

Objective 1: Work with local communities to improve gateways, reduce blight, and investigate local mechanisms to implement improvements.

Goal for Forests, Open Space & Scenic Views: Encourage the preservation and enjoyment of the forests, open spaces, and scenic views along the US 23 Heritage Route.

Objective 1: Protect and preserve forests, open spaces, and scenic views along the route.

Objective 2: Facilitate the public's enjoyment of forests, open spaces, and scenic views along the route.

Goal for The Environment: Encourage the preservation of the natural environment along the US 23 Heritage Route, including air, water, native vegetation, wildlife, and wildlife habitat.

Objective 1: Ensure US 23 is a clean and beautiful highway.

<u>Objective 2:</u> Protect environmentally sensitive areas along the corridor.

Objective 3: Preserve and protect the native vegetation along the Route.

Objective 4: Protect wildlife and wildlife corridors along the Route.

Objective 5: Support educational activities on the natural environment that target both landowners and visitors.

Objective 6: Ensure good air quality in the coastal region.

Goal for Merchandising: Develop logo products to promote the route and provide income to the program.

Objective 1: Offer products for sale online and in local establishments.

Goal for Sponsorships: Utilize sponsorships to increase exposure to heritage sites and to generate revenue.

Objective 1: Implement Heritage Route Business Sponsorship and Corporate Sponsorship program.

Goal for Michigan Byways Program: Participate in the Michigan Byway Program to offer visitors unique corridor destinations in Michigan.

Objective 1: Work with MDOT to develop and maintain a comprehensive Statewide Michigan Byway program.

Goal for Events: Ensure the US 23 Heritage Route has a visible presence in events along the corridor.

Objective 1: Promote and take part in events along the corridor.

Goal for Outreach: Increase public awareness of the US 23 Heritage Route among the local communities and engage local organizations, businesses, youth, and other stakeholders in the program.

Objective 1: Utilize successful and adaptive public outreach methods to keep the program "fresh" in the eyes of the local communities and to engage local stakeholder groups to participate in all strategies contained within this plan.

Goal for Branding: Establish a well-recognized brand for the route and coastal area.

Objective 1: Ensure that the brand of the program is established and protected.

Goal for Finances: Develop a program income to implement the Corridor Management Plan.

Objective 1: Generate program income sufficient to provide full-time staffing and financial resources to implement other strategies of the Corridor Management Plan.

Goal for Services: Encourage tourism-related public sector attractions and private sector businesses to provide quality services to Heritage Route travelers.

Objective 1: Provide service support to private and public sector attractions.

Goal for Product Development: Provide visitors with quality information, guidance, and wayfinding along the US 23 Heritage Route.

- Objective 1: Develop interpretive information for the US 23 Heritage Route.
- Objective 2: Continue the "Stories of the Sunrise Coast".
- Objective 3: Develop guided and self-guided tours.
- Objective 4: Develop site signage and wayfinding signage along the US 23 Heritage Route.
 - <u>Objective 5:</u> Provide visitor information in a variety of formats.
 - Objective 6: Manage visitors, energy, products, and safety in a responsible manner.
 - Objective 7: Ensure visitor information is readily available across the State and along the Route.

Goal for the Website: Maintain and improve the US 23 Heritage Route website.

Objective 1: Ensure that the US 23 website meets the needs of the US 23 program & visitors.

Goal for Advertising: Engage in an advertising campaign in order to increase visitor awareness of the US 23 Heritage Route.

- Objective 1: Advertise to Target Markets.
- <u>Objective 2</u>: Engage in Cooperative Advertising.
- Objective 3: Advertise in print publications.
- Objective 4: Advertise on the ground.
- Objective 5: Advertise with television and radio using Pure Michigan.
- Objective 6: Issue media releases to travel and tourism journalists.
- Objective 7: Engage in Familiarization (FAM) tours to enable trade and media contacts and partners to experience the US 23 Heritage Route first-hand.
- Objective 8: Develop a PR Kit for the US 23 Heritage Route.
- Objective 9: Ensure the US 23 Heritage Route is represented at Trade and Consumer Shows.
- Objective 10: Engage in Direct Marketing, including mail and e-mail.

- <u>Objective 11:</u> Advertise on the Internet to reach target markets.
- Objective 12: Engage in effective social media to increase brand awareness.
- Objective 13: Use other online tools to increase brand awareness.

US 23 Heritage Route Projects Specifically for the Presque Isle County Team

- 1. Support the development of a connection and "gateway" from US-23 to:
 - a. The Ocqueoc "Chain of Lakes" water trail
 - b. The Black Mountain/ Black Lake State Park area
 - c. The Presque Isle State Harbor area
 - d. The Posen agribusiness area
- 2. Support the extension of the non-motorized pathway from Presque Isle Harbor to connect with Alpena. Support trail from Presque Isle to Rockport via the Negwegon, Rockport, and Thompson's Harbor (NRTH) Committee.
- 3. Support the development of a nature and geological features trail through the Presque Isle/Alpena County karst areas.
- 4. Grand Lake Township Park expansion and improvements.

Depression Era Sites

Presque Isle County is blessed with several sites where CCC and WPA construction activities occurred and now the County is the owner of the premier site, Ocqueoc Outdoor Recreation Center, formerly "Black Lake CCC Camp". This *Recreation Plan* supports the identification and promotion of these sites in promotional literature.

Appendix

Presque Isle County Lakes, Rivers, & Streams

Presque Isle County Lakes					
Lake	Location	Size in Acres	Description	Use	
Loon Lake	Allis T33N-R2E 10, 15	47	Natural, shallow, muck & mineral soils	Waterfowl, poor fishing	
Shoepac	Allis T33N-R2E 15, 22	45	Cold water, mostly mineral soils	Waterfowl, fair fishing (bass, BG, pike)	
Francis Lake	Allis T33N-R2E 15, 21, 22	30	Cold water, Tomahawk Creek runs through	Trout, some bass, BG, perch	
Little Tomahawk Lake	Allis T33N-R2E 22	22.5	Warm water, mineral & muck soils, Tomahawk Creek runts through	Bass, BG	
Big Tomahawk Lake	Allis T33N-R2E 22, 23, 27	40	Warm water	Bass	
Bear Den Lake	Allis T33N-R2E 32	29	Spring fed, drained by stream	Trout, pike	
Big Mud Lake	Allis T33N-R2E 34	69	Cold water	Waterfowl, pike, muskie	
Tomahawk Flooding	Allis T33N-R2E	900 when full	Cold water, mineral soils	Waterfowl, pike, muskie	
Gorman Lake (south)	Case T33N-R3E 1	31	Shallow, warm, muck & mineral soils	Waterfowl	
Kelsey Lake	Case T33N-R3E 14	30	Cold water	Bass, BG	
Rainy Lake	Case T33N-R3E 15, 16	182	Trout water	Trout, walleye, perch	
Bass Lake	Case T33N-R3E 17	20	Cold water	Bass, BG	
Healy Lake	Case T33N-R3E 23	28	Cold water	Trout, all species pan fish	
Lake Madeline	Case T33N-R3E 22	33	Cold water with warm shallows	Waterfowl, pike, trout	
Ella Lake	Bismarck T33N-R4E 3, 10	120	Spring fed	Waterfowl	
Drum Lake	Bismarck T33N-R4E 5, 8	95	Spring lake	Pike, BG	
Lake Ann	Bismarck T33N-R4E 5	26	Cold water	Pan fish	
Lake Louise	Bismarck T33N- & T34N- R4E 5, 32	40	Cold water	Pike, pan fish	
Lake Emma	Bismarck T33N-R4E 7, 18	183	Cold water	Bass, BG	
Lake May	Bismarck T33N-R4E 9, 16	161	Cold water	Pan fish, pike	
Sportsman's Flooding	Bismarck T33N-R4E 9, 16	96	Shallow, warm water	Waterfowl, pan fish	
Ferdelman Lake	Bismarck T33N-R4E 20, 21	33	Spring fed	Trout, bass, perch	
Clear Lake	Bismarck T33N-R4E 21	22	Shallow, warm water	Waterfowl, pan fish	
Elowsky Dam	Posen T33N-R6E 30, 31	51	Cold water, North Thunder Bay River	Trout	
Sunken Lake	Posen T33N-R6E 32, 33	50	Cold water, fluctuating water level	Pan fish	
Duck Lake	Posen T33N-R6E 36	48	Mostly muck bottom	Waterfowl, pan fish	
Clinton Lake	Krakow T33N-R7E 21	20	Mucky, shallow	Waterfowl	
Long Lake	Krakow T33N-R7E, Presque Isle T33N-R8E many sections	1,600 + 4,052 in Alpena Co.	Cold, spring fed, with deep areas	Bass, BG, perch, walleye, pike, whitefish	
Trapp Lake	Krakow T33N-R7E 33	25	Deep much & stony	Waterfowl, pan fish	

Presque Isle County Lakes, Continued

Lake	Location	Size in Acres	Description	Use
Mindack Lake	Krakow T33N-R7E 35	35 + 45 in Alpena Co.	Cold, spring fed	Pan fish
Grand Lake	Krakow T34N-R7E, Presque Isle T34N-R8E many sections	6,080	Shallow with some deep areas	Pike, walleye, pan fish
Upper Barnhart Lake	Case T34N-R3E 24	64	Deep, cold water	Pike, bass, BG
Lower Barnhart Lake	Case T34N-R3E 24	54	Deep, cold water	Pike, bass, BG
Gifford Lake	Case T34N-R3E 25	21	Mucky, deep water	Pan fish
Gorman Lake (north)	Case T34N-R3E 35, 36	42	Shallow, mucky	Waterfowl
McIntosh Lake	Case T34N-R3E 25		Shallow	Pan fish
Bullhead Lake	Bismarck T34N-R4E 19	40	Deep, mucky	BG, bass
Mud Lake	Bismarck T34N-R4E 19	35	Deep, mucky	BG, bass
Lake Nettie	Bismarck T34N-R4E 29, 30, 31, 32	278	Cold, spring fed	Pike, bass, BG, perch
Case Lake	Bismarck T34N-R4E 30	40	Shallow	Bass, BG, pike
Lost Lake	Bismarck T34N-R4E 32, 33	104	Deep, spring fed	Bass, BG
Klee's Pond	Bismarck T34N-R4E 12 & Belknap T34N-R5E 7	70	Spring fed	Trout, waterfowl
Little Trout Lake	Pulawski T34N-R6E 1, 2 & T35N-R6E 35, 36	105	Deep, mineral soils	Trout, waterfowl
Big Trout Lake	Pulawski T34N-R6E 2 & T35N-R6E 35	234	Deep	Trout, waterfowl
Penny Lake	Pulawski T34N-R6E 2, 3, 11	51	Shallow	Waterfowl
Lake Augusta	Pulawski T34N-R6E 25, 26, 35, 36	529	Deep, mineral & muck	Bass, BG, pike, perch
Lake Esau	Presque Isle T34N-R8E 27, 28	275	Deep, cold water	Trout
Lotus Lake	Presque Isle T34N-R8E 33	40	Private	
Black Lake	N. Allis T35N-R2E Bearinger T36N-R2E many sections	2,050 + 8,080 in Cheboygan Co.	Cold water	Bass, BG, walleye, perch, pike, muskie, sturgeon
Sportsman's Dam	Rogers T35N-R5E 17	80	Cold, spring fed	Trout
Swan Lake	Pulawski T35N-R6E 29	85	Shallow, filled with sediment	
Clear Lake	Bearinger T36N-R2E 1, 2, 11, 12	91	Deep, spring fed	Trout, bass, BG
Black Mallard Lake	Bearinger T36N- & T37N- R2E 2, 35, 36	65	Cold, spring fed	Trout, waterfowl
Lake Sixteen	Bearinger T36N-R2E 16	41	Shallow, mucky	Waterfowl
Orchard Lake	Bearinger T36N-R2E 24	35	Cold, spring fed	
Ocqueoc Lake	Ocqueoc T36N-R3E 19, 29, 30	132	Deep, cold water	Trout, BG, bass, perch

River/Stream	Location	Length	Description	Use
Tomahawk Creek	Allis (S) Twp flows into Black River	8.4 miles 10'-25' wide	Year-round flow, varies in cold temperature	Trout water, mostly on public land
Canada Creek	Allis (S) Twp flows into Black River	5.6 miles	Year-round flow, uniform, unpolluted	Trout water
Oxbow Creek	Allis (S) Twp flows into Canada Creek	4 miles + feeders	Cold, year-round flow	Trout water
West Branch Upper Rainy River	Case (S) Twp flows into Rainy Lake	7.4 miles	Year-round flow, clear, cold	Trout water
Healy Creek	Case (S) Twp flows into W. Br. Rainy R.	1.5 miles	Cold, year-round flow	Trout water
Rainy River	Case (N&S)Twp, Allis (N) Twp, North Allis Twp flows into Black Lake	34.4 miles	Flow varies considerably, during summer months, some pollution from livestock	Trout water
Ocqueoc River	Bismarck (N&S) Twp, Case (N) Twp, Ocqueoc (N&S) Twp flows into Lake Huron	32.1 miles	Flow quite uniform throughout year, some minor pollution Millersburg & above lakes	Trout water
Quinn Creek	Bismarck (N&S) Twp, Metz Twp flows into N. Br. Thunder Bay R.	32.1 miles	Flow varies during season, channel is heavily obstructed with brush, some sedimentation from livestock	Trout quality if cleaned up
North Branch Thunder Bay River	Metz Twp, Posen Twp flows into Alpena Co.	27 miles	Flow uniform except for periods of flooding, some sedimentation from livestock	Trout quality
Clinton Creek	Krakow Twp flows into Long Lake	4 miles	Very variable flow, may dry up during prolonged dry periods	Waterfowl
Monaghan Creek	Krakow Twp flows into Long Lake	6.5 miles	Variable flow, may dry up during prolonged dry periods	Waterfowl
Stony Creek	North Allis Twp, Allis (N) Twp flows into Cheboygan Co.	10 miles	Seasonal flow, may dry up during prolonged dry periods	
Little Rainy River	Allis (N) Twp flows into Rainy R.	7.5 miles	Flow fluctuates considerably, part will dry up during prolonged dry periods	
Black River	Allis (N&S) Twp flows into & out of Cheboygan Co.	3 miles	Uniform constant flow	Trout water
Fox Creek	Bismarck (N) Twp flows into Little Ocqueoc R.	3.5 miles	Constant flow, cold, spring fed	Trout water
Little Ocqueoc River	Bismarck (N) Twp, Moltke Twp, Ocqueoc (S) Twp flows into Ocqueoc R.	8 miles	Uniform flow, spring fed, clear, unpolluted	Trout water

Presque Isle County 2022-2023 Budget **Report**

10/14/2022 08:22 PM User: annmarie BUDGET REPORT FOR PRESQUE ISLE COUNTY

Page:

1/9

DB: Presque Isla	e		
GL NUMBER	DESCRIPTION	2022-23 ORIGINAL BUDGET	2022-23 AMENDED BUDGET
Fund: 101 GENERA			
ESTIMATED REVENU	ES		
Dept 000 101-000-403.000	CURRENT TAXES	4,388,375.70	4,388,375.70
101-000-403.010	DNR/BLL - COUNTY SHARE	27,000.00	27,000.00
101-000-403.020	CURRENT TAXES-INTEREST ON CO. SHAF	15,000.00	15,000.00
101-000-417.000	PERSONAL PROPERTY TAXES	3,000.00	3,000.00
101-000-424.000 101-000-425.000	SWAMP LAND TAX TRAILER PARK FEES	181,043.37 278.00	181,043.37 278.00
101-000-430.000	PAYMENT IN LIEU OF TAXES	1,200.00	1,200.00
101-000-439.000	MARIJUANA EXCISE TAX	112,906.88	112,906.88
101-000-476.000 101-000-476.100	COUNTY CLERKS FEES COMBINED TOWNSHIP LIQUOR LICENSES	400.00 6,350.00	400.00 6,350.00
101-000-477.000	DOG LICENSES	3,100.00	3,100.00
101-000-539.001	HOUSING ADMIN	3,000.00	3,000.00
101-000-540.000	COURT EQUITY FUND	40,000.00	40,000.00
101-000-541.000 101-000-541.010	PROBATE JUDGES SALARY PROBATE JUDGES STANDARDIZATION	125,000.00 45,724.00	125,000.00 45,724.00
101-000-542.000	DISTRICT JUDGES STANDARDIZATION	9,144.80	9,144.80
101-000-543.000	EMERGENCY SERVICES - CIVIL DEFENSE	25,000.00	25,000.00
101-000-544.000	SHERIFF'S ROAD PATROL	35,000.00	35,000.00
101-000-545.000 101-000-546.000	MARINE SUBSIDY CJO GRANT - PROBATE COURT	3,500.00 15,000.00	3,500.00 15,000.00
101-000-562.000	COOPERATIVE REIMBURSEMENT-PROSECU	28,300.00	28,300.00
101-000-568.000	SNOWMOBILE SAFETY	2,000.00	2,000.00
101-000-570.100 101-000-571.000	PROSECUTING ATTY. VICTIMS RIGHTS	21,000.00	21,000.00
101-000-571.000	CONVENTION TAX LOCAL COMMUNITY STABILIZATION SHAP	41,234.00 72,376.60	41,234.00 72,376.60
101-000-574.010	STATE REVENUE SHARING	289,880.00	289,880.00
101-000-575.000	STATE SURVEY & REMON ACT 345 GRANT	47,177.00	47,177.00
101-000-576.000 101-000-577.000	JUROR COMPENSATION REIMBURSEMENT STATE REIMB-FAMILY DIVISION	2,500.00 5,000.00	2,500.00 5,000.00
101-000-577.010	DRUG/ALCOHOL TREATMENT REIMBURSEM	500.00	500.00
101-000-590.000	TURNING POINT	200.00	200.00
101-000-602.000	10% BOND RETAINED	250.00	250.00
101-000-603.000 101-000-603.010	CIRCUIT COURT COSTS FINES AND COSTS-FAMILY DIVISION	4,000.00 200.00	4,000.00 200.00
101-000-603.030	MISC. COURT FEES-CIRCUIT COURT	250.00	250.00
101-000-603.040	OUIL/BDFEES/WAGES	1,000.00	1,000.00
101-000-603.050	WAIVER OF WAITING PERIOD FOR MARR	100.00	100.00
101-000-603.060 101-000-603.070	WEDDING CEREMONY FEE JUROR SHOW CAUSE FEE	200.00 100.00	200.00 100.00
101-000-603.090	CIRCUIT COURT COSTS - HAM	10,000.00	10,000.00
101-000-605.000	DISTRICT COURT COSTS	100,000.00	100,000.00
101-000-607.010	CRIME VICTIMS FUND-PROBATE COURT	25.00	25.00
101-000-608.000 101-000-609.000	CIVIL FEES CIRCUIT COURT FEES	25,000.00 3,500.00	25,000.00 3,500.00
101-000-611.000	PROBATE JUDGE SERVICES	13,500.00	13,500.00
101-000-612.000	CERTIFICATION OF DEEDS	4,000.00	4,000.00
101-000-614.000	ROD - CD REVENUE	15,000.00	15,000.00
101-000-615.000 101-000-620.000	RECORDING & COPY FEES-TREASURER TRANSFER TAX, REGISTER OF DEEDS	100.00 60,000.00	100.00 60,000.00
101-000-621.000	RECORDING FEES, REGISTER OF DEEDS	110,000.00	110,000.00
101-000-622.000	COUNTY SHARE OF REMONUMENTATION	200.00	200.00
101-000-623.000 101-000-625.000	GENETIC TESTING FEE-PROSECUTING AT COUNTY CLERK	100.00 20,000.00	100.00 20,000.00
101-000-626.000	PUBLIC GUARDIAN FEES	45,000.00	45,000.00
101-000-628.000	SHERIFF FEES	20,000.00	20,000.00
101-000-628.010	SHERIFF WORK PROGRAM	2,000.00	2,000.00
101-000-629.000 101-000-630.000	PRISONER HOUSING - SHERIFF DNA PROFILING-SHERIFF SHARE	6,500.00 100.00	6,500.00 100.00
101-000-631.000	PISTOL PERMITS-DUE SHERIFF	1,000.00	1,000.00
101-000-633.000	POLICE CONTRACT - CITY OF ONAWAY	25,000.00	25,000.00
101-000-655.000	FINES AND FORFEITS	2,000.00	2,000.00
101-000-656.020 101-000-666.000	BOND COSTS INTEREST ON CHECKING ACCOUNT-GENER	2,000.00 3,000.00	2,000.00 3,000.00
101-000-671.000	COURTHOUSE RENTALS - HEALTH DEPART	19,137.48	19,137.48
101-000-672.004	MSU COPIER REIMBURSEMENT	3,000.00	3,000.00
101-000-672.010	SOIL CONSERVATION UTILITY REIMBURS	500.00	500.00
101-000-673.000	SALE OF FIXED ASSETS	250.00	250.00
101-000-680.000 101-000-687.000	RETURNED CHECK PROCESSING FEE REFUNDS & REBATES	25.00 8,000.00	25.00 8,000.00
101-000-687.020	DISTRICT JUDGE INSURANCE REIMBURSI	100.00	100.00
101-000-687.050	REFUNDS & REBATES - G2G CREDIT CAF	2,500.00	2,500.00
101-000-689.000	CHILD CARE REIMBURSEMENT CHILD CARE INDIRECT COSTS REIMBURS	1,500.00 10,000.00	1,500.00
101-000-689.001		10.000.00	10,000.00
101-000-692.000	ATTORNEY FEES - PROBATE COURT	14,000.00	14,000.00

10/14/2022 08:22 PM BUDGET REPORT FOR PRESQUE ISLE COUNTY User: annmarie DB: Presque Isle		Page: 2/9	
		2022-23	2022-23
GL NUMBER	DESCRIPTION	ORIGINAL BUDGET	AMENDED BUDGET
Fund: 101 GENERA	2/30 - 30/30/20 (Quantino Add Au) - (Quantino)	(-1	
ESTIMATED REVENU Dept 000			
Totals for de	pt 000 -	6,258,327.83	6,258,327.83
TOTAL ESTIMATED	REVENUES	6,258,327.83	6,258,327.83
APPROPRIATIONS			
Dept 101 - BOARD 101-101-703.000	OF COMMISSIONERS REGULAR MEETINGS	17,000.00	17,000.00
101-101-703.020 101-101-728.000	COMMISSIONERS PAYROLL POSTAGE	13,000.00 70.00	13,000.00 70.00
101-101-729.000	PRINTING - NOTICES	200.00	200.00
101-101-730.000 101-101-801.000	OFFICE SUPPLIES AUDIT EXPENSE	400.00 17,500.00	400.00 17,500.00
101-101-805.000	DUES	13,500.00	13,500.00
101-101-806.000 101-101-807.000	LEGAL FEES CONSULTANT	23,000.00 15,000.00	23,000.00 15,000.00
101-101-812.000	TRAINING/REGISTRATION	700.00	700.00
101-101-820.000	COMPUTER SOFTWARE SUPPORT	1,000.00	1,000.00
101-101-862.000 101-101-863.000	OTHER TRAVEL COMMISSIONERS TRAVEL	800.00 3,700.00	800.00 3,700.00
101-101-901.000	ADVERTISING	150.00	150.00
101-101-979.000 Totals for dea	MACHINERY & EQUIPMENT pt 101 - BOARD OF COMMISSIONERS	1,500.00 107,520.00	1,500.00 107,520.00
Dept 103 - APPRO		10,,020,00	24,7,004,144
101-103-999.020	CHEBOYGAN HUMANE SOCIETY DUES	21,000.00	21,000.00
101-103-999.040 101-103-999.070	DISTRICT HEALTH DEPARTMENT #4 MENTAL HEALTH	121,600.00 50,200.00	121,600.00 50,200.00
101-103-999.090	NORTHERN SUBSTANCE ABUSE	22,800.00	22,800.00
101-103-999.290	H.U.N.T. DUES	8,000.00	8,000.00
	pt 103 - APPROPRIATIONS	223,600.00	223,600.00
101-104-999.030	AL FUND TRANSFERS COUNTY AIRPORT	20,000.00	20,000.00
101-104-999.040	Child Care Fund	80,000.00	80,000.00
101-104-999.060 101-104-999.070	Resource Recovery Law Library	20,000.00 2,500.00	20,000.00 2,500.00
101-104-999.120	County Development Commission	28,000.00	28,000.00
101-104-999.130 101-104-999.140	Straits Regional Ride Building & Zoning Dept.	2,500.00 15,000.00	2,500.00 15,000.00
101-104-999.150	Friend of the Court Dept.	25,000.00	25,000.00
101-104-999.180 101-104-999.260	CONSERVATION DISTRICT MIDC	12,500.00 75,488.00	12,500.00 75,488.00
	pt 104 - GENERAL FUND TRANSFERS	280, 988.00	280,988.00
Dept 131 - CIRCU	IIT COURT		
101-131-704.010 101-131-708.000	COURT RECORDER VISITING JUDGE	1,500.00 200.00	1,500.00 200.00
101-131-728.000	POSTAGE	1,200.00	1,200.00
101-131-730.000 101-131-800.000	OFFICE SUPPLIES CHEB. CIRCUIT CRT ADMIN REIMBURSEN	500.00 48,000.00	500.00 48,000.00
101-131-803.000	JURY FEES	10,000.00	10,000.00
101-131-806.010	ATTORNEY FEES	3,000.00	3,000.00
101-131-808.000 101-131-808.010	TRANSCRIPTS OUTSIDE COURT RECORDER FEES	500.00 9,000.00	500.00 9,000.00
101-131-812.000	TRAINING	100.00	100.00
101-131-817.000 101-131-820.000	TRIAL EXPENSES COMPUTER SOFTWARE SUPPORT	600.00 10,000.00	600.00 10,000.00
101-131-849.000	FORENSIC EXAM	500.00	500.00
101-131-862.000 101-131-901.000	TRAVEL ADVERTISING	550.00 200.00	550.00 200.00
101-131-979.000	MACHINERY & EQUIPMENT	500.00	500.00
Totals for dep	pt 131 - CIRCUIT COURT	86,350.00	86,350.00
Dept 132 - FAMIL 101-132-704.020	Y COURT OFFICE ASSISTANT	16,500.00	16,500.00
101-132-728.000	POSTAGE	3,000.00	3,000.00
101-132-730.000 101-132-800.000	OFFICE SUPPLIES JUVENILE TRANSPORTERS WAGES	500.00 5,000.00	500.00
101-132-800.000	ACCUTREND SERVICES	600.00	5,000.00 600.00
101-132-803.000	JURY FEES	950.00	1,270.00
101-132-806.000 101-132-808.000	ATTORNEY FEES TRANSCRIPTS	79,000.00 4,500.00	79,000.00 4,500.00
101-132-808.010	OUTSIDE RECORDER FEES	1,000.00	680.00
101-132-862.010	TRAVEL JUVENILE TRANSPORT	7,000.00	7,000.00 118,050.00
iorais Iol de	pt 132 - FAMILY COURT	118,050.00	118,050.00

Page:

3/9

10/14/2022 08:2	22 PM BUDGE	T REPORT FOR PRESQUE ISLE COUNTY	rage: 3/9
User: annmarie			
DB: Presque Isl	_e		
		2022-23	2022-23
		ORIGINAL	AMENDED
GL NUMBER	DESCRIPTION	BUDGET	BUDGET
Fund: 101 GENER	AL FIND		
APPROPRIATIONS	THE TOTAL		
Dept 136 - DIST	RICT COURT		
101-136-704.000	MAGISTRATE	46,000.00	46,000.00
101-136-704.010 101-136-704.020	COURT RECORDER COURT ADMINISTRATOR WAGES	2,500.00 49,200.00	2,500.00 49,200.00
101-136-704.030	ASSISTANT MAGISTRATE	34,500.00	34,500.00
101-136-704.040	ON-CALL WAGES	8,125.00	8,125.00
101-136-704.050 101-136-728.000	DATA ENTRY CLERK POSTAGE	32,100.00 4,600.00	32,100.00 4,600.00
101-136-730.000	OFFICE SUPPLIES	2,500.00	2,500.00
101-136-732.000	FREIGHT	150.00	150.00
101-136-800.000 101-136-803.000	DISTRICT JUDGE REIMBURSEM JURY FEES	ENT 12,250.00 5,000.00	12,250.00 5,000.00
101-136-805.000	DUES	400.00	400.00
101-136-808.000	TRANSCRIPTS	200.00	200.00
101-136-812.000 101-136-816.000	TRAINING SUBSCRIPTIONS	400.00 100.00	400.00 100.00
101-136-817.000	TRIAL EXPENSES	300.00	300.00
101-136-820.000	COMPUTER SOFTWARE SUPPORT	10,600.00	10,600.00
101-136-835.000	DRUG AND ALCOHOL TREATMEN		1,000.00 500.00
101-136-862.000 101-136-958.000	TRAVEL NOTARY FEE	500.00 80.00	80.00
101-136-978.000	BOOKS	4,500.00	4,500.00
101-136-979.000	MACHINERY & EQUIPMENT	3,000.00	3,000.00
Totals for de	ept 136 - DISTRICT COURT	218,005.00	218,005.00
Dept 145 - JURY	COMMISSION		
101-145-703.000	WAGES	1,800.00	1,800.00
101-145-728.000 101-145-730.000	POSTAGE OFFICE SUPPLIES	1,200.00 450.00	1,200.00 450.00
101-145-862.000	TRAVEL	100.00	100.00
101-145-941.000	RENT	64.00	64.00
Totals for de	ept 145 - JURY COMMISSION	3,614.00	3,614.00
Dept 148 - PROB.	ATE COURT		
101-148-703.000	PROBATE JUDGES WAGES	156,410.25	156,410.25
101-148-703.010	PUBLIC GUARDIAN SALARY	38,500.00	38,500.00
101-148-704.000 101-148-704.010	CLERKS WAGES OFFICE ASSISTANT	86,700.00 16,500.00	86,700.00 16,500.00
101-148-705.000	COURT RECORDER	3,000.00	3,000.00
101-148-728.000	POSTAGE	2,400.00	2,400.00
101-148-730.000 101-148-732.000	OFFICE SUPPLIES FREIGHT	2,400.00 50.00	2,400.00 50.00
101-148-803.000	JURY FEES	350.00	350.00
101-148-804.000	WITNESS FEES	200.00	200.00
101-148-805.000 101-148-806.000	DUES ATTORNEY FEES	1,550.00 2,400.00	1,550.00 2,400.00
101-148-807.000	CONSULTANT	2,000.00	2,000.00
101-148-808.000	TRANSCRIPTS	2,000.00	2,000.00
101-148-808.010 101-148-812.000	OUTSIDE COURT RECORDER FE TRAINING	ES 1,000.00 930.00	1,000.00 930.00
101-148-816.000	SUBSCRIPTIONS	369.00	369.00
101-148-817.000	TRIAL EXPENSE	50.00	50.00
101-148-820.000 101-148-840.000	COMPUTER SOFTWARE SUPPORT INSURANCE PREMIUM	16,500.00 420.00	16,500.00 420.00
101-148-862.000	TRAVEL	7,500.00	7,500.00
101-148-862.001	GUARDIAN AD LITEM TRAVEL	690.00	690.00
101-148-933.000	OFFICE EQUIPMENT MAINTENA	and the second s	100.00
101-148-978.000	OFFICE EQUIPMENT AND FURN	1,455.00 ITURE 800.00	1,455.00 800.00
101-148-984.000	COMPUTER SOFTWARE	300.00	300.00
Totals for de	ept 148 - PROBATE COURT	344,574.25	344,574.25
Dept. 151 - CIRC	UIT COURT PROB. DEPT.		
101-151-728.000	POSTAGE	125.00	125.00
101-151-730.000	OFFICE SUPPLIES	400.00	400.00
Totals for de	ept 151 - CIRCUIT COURT PROB	. DEPT. 525.00	525.00
Dept 215 - COUN	TY CLERK		
101-215-703.000	COUNTY CLERK WAGES	53,100.00	53,100.00
101-215-704.000	DEPUTY CLERKS WAGES	142,000.00	142,000.00
101-215-705.000 101-215-728.000	PARTTIME WAGES POSTAGE	9,100.00 1,700.00	9,100.00 1,700.00
101-215-730.000	OFFICE SUPPLIES	2,500.00	2,500.00
101-215-800.000	DIRECT DEPOSIT FEES	800.00	800.00
101-215-805.000 101-215-806.000	DUES LEGAL FEES	480.00 500.00	480.00 500.00
TOT 2TO-000.000	DECKE TEED	300.00	300.00

BUDGET REPORT FOR PRESQUE ISLE COUNTY

10/14/2022 08:22 PM

10/14/2022 08:22 User: annmarie DB: Presque Isle		REPORT FOR PRESQUE	ISLE COUNTY	Page: 4/9
GL NUMBER	DESCRIPTION		2022-23 ORIGINAL BUDGET	2022-23 AMENDED BUDGET
1	Early State-State Time and of self-state.		D0D0B1	
Fund: 101 GENERAL APPROPRIATIONS	L FUND			
Dept 215 - COUNTY			222 22	
101-215-812.000 101-215-816.000	TRAINING SUBSCRIPTIONS		200.00 38.00	200.00 38.00
101-215-820.000	COMPUTER SOFTWARE SUPPORT		12,000.00	12,000.00
101-215-862.000 101-215-901.000	TRAVEL ADVERTISING		500.00 100.00	500.00 100.00
101-215-941.000	RENT		270.00	270.00
101-215-980.000	OFFICE EQUIPMENT AND FURNIT	URE	600.00	600.00
0 0 000	t 215 - COUNTY CLERK		223,888.00	223,888.00
Dept 225 - EQUAL: 101-225-703.000	IZATION EQUALIZATION DIRECTOR WAGES		49,504.00	49,504.00
101-225-704.000	CLERKS WAGES	'	77,100.00	77,100.00
101-225-728.000	POSTAGE		1,000.00 1,000.00	1,000.00 1,000.00
101-225-730.000 101-225-732.000	OFFICE SUPPLIES FREIGHT		25.00	25.00
101-225-741.000	GAS AND OIL		1,500.00	1,500.00
101-225-805.000 101-225-812.000	DUES TRAINING		800.00 2,000.00	800.00 2,000.00
101-225-820.000	COMPUTER SOFTWARE SUPPORT		1,500.00	1,500.00
101-225-838.000 101-225-862.000	HEALTH SERVICES TRAVEL		150.00 1,200.00	150.00 1,200.00
101-225-901.000	ADVERTISING		300.00	300.00
101-225-934.000 101-225-980.000	VEHICLE MAINTENANCE OFFICE EQUIPMENT AND FURNIT	TIRE	1,500.00 700.00	1,500.00 700.00
101-225-999.000	TRANSFER TO VEH/EQUIP FUND		4,000.00	4,000.00
Totals for dep	t 225 - EQUALIZATION	12.	142,279.00	142,279.00
Dept 229 - PROSEC	CUTING ATTORNEY			
101-229-703.000 101-229-704.000	PROSECUTING ATTORNEY WAGES CLERKS WAGES		86,000.00 112,350.00	86,000.00 112,350.00
101-229-728.000	POSTAGE		1,100.00	1,100.00
101-229-730.000	OFFICE SUPPLIES	TTM	2,000.00	2,000.00
101-229-730.001 101-229-804.000	OFFICE SUPPLIES - CRIME VIC WITNESS FEES	TIM	700.00 3,000.00	700.00 3,000.00
101-229-805.000	DUES		4,500.00	4,500.00
101-229-806.000 101-229-807.000	LEGAL FEES MGT		400.00 7,000.00	400.00 7,000.00
101-229-807.020	CONTRACTED ASST PA		48,000.00	48,000.00
101-229-808.000 101-229-812.000	TRANSCRIPTS TRAINING		1,000.00 2,500.00	1,000.00 2,500.00
101-229-817.000	TRIAL EXPENSES		2,500.00	2,500.00
101-229-819.000 101-229-819.010	VICTIM/WITNESS EXPENSES DIRECT VICTIM EXPENSE - CRI	ME VICE	1,500.00 1,019.00	1,500.00 1,019.00
101-229-838.000	HEALTH SERVICES	V10.	300.00	300.00
101-229-862.000 101-229-862.001	TRAVEL - CRIME VICTIM		1,500.00 200.00	1,500.00 200.00
101-229-901.000	ADVERTISING		200.00	200.00
101-229-958.000 101-229-978.000	NOTARY FEE BOOKS		150.00 7,000.00	150.00 7.000.00
101-229-980.000	OFFICE EQUIPMENT AND FURNIT	URE	1,000.00	1,000.00
Totals for dep	t 229 - PROSECUTING ATTORNEY		283,919.00	283,919.00
Dept 236 - REGIST				
101-236-703.000 101-236-704.000	REGISTER OF DEEDS WAGES CLERKS WAGES		47,000.00 71,950.00	47,000.00 71,950.00
101-236-728.000	POSTAGE		400.00	400.00
101-236-730.000 101-236-732.000	OFFICE SUPPLIES FREIGHT		2,000.00 100.00	2,000.00 100.00
101-236-805.000	DUES		350.00	350.00
101-236-812.000 101-236-816.000	TRAINING SUBSCRIPTIONS		700.00 40.00	700.00 40.00
101-236-854.000	WEBSITE FEES		4,800.00	4,800.00
101-236-862.000	TRAVEL		1,000.00	1,000.00
101-236-901.000 101-236-978.000	ADVERTISING BOOK REPAIR		150.00 1,000.00	150.00 1,000.00
	t 236 - REGISTER OF DEEDS	-	129,490.00	129,490.00
Dept 242 - COUNTY	Y SURVEYOR			
101-242-703.000	COUNTY SURVEYOR WAGES	-	1,045.00	1,045.00
	t 242 - COUNTY SURVEYOR		1,045.00	1,045.00
Dept 245 - SURVEY			5 000 00	E 000 00
101-245-704.000 101-245-705.000	ADMINISTRATOR'S WAGES PER DIEM		5,000.00 2,000.00	5,000.00 2,000.00
101-245-730.000	OFFICE SUPPLIES		250.00	250.00

10/14/2022 08:22 User: annmarie DB: Presque Isle		T FOR PRESQUE ISLE COUNTY	Page: 5/9
		2022-23	2022-23
GL NUMBER	DESCRIPTION	ORIGINAL BUDGET	AMENDED BUDGET
Fund: 101 GENERA	L FUND		
APPROPRIATIONS Dept 245 - SURVE	Y & REMON.		
101-245-777.000	EQUIPMENT MAINTENANCE SUPPLIES	300.00	300.00 39,627.00
101-245-807.000 Totals for dep	RESEARCH & REMONUMENTATION ot 245 - SURVEY & REMON.	39,627.00 47,177.00	47,177.00
Dept 253 - COUNT	Y TREASURER		
101-253-703.000 101-253-704.000	COUNTY TREASURER WAGES DEPUTY TREASURER WAGES	52,000.00 78,600.00	52,000.00 78,600.00
101-253-809.000 101-253-824.000	DOG LICENSES	600.00	600.00
	BANKING CHARGES ot 253 - COUNTY TREASURER	1,200.00	1,200.00
Dept 257 - M.S.U	. EXTENSION SERVICE		
101-257-704.000 101-257-730.000	CLERKS WAGES OFFICE SUPPLIES	28,593.00 200.00	28,593.00 200.00
101-257-800.000	MOA CONTRACT	89,489.00	89,489.00
101-257-812.000 101-257-838.000	TRAINING HEALTH SERVICES	100.00 150.00	100.00 150.00
101-257-980.000	OFFICE EQUIPMENT AND FURNITURE ot 257 - M.S.U. EXTENSION SERVICE	200.00 118,732.00	200.00 118,732.00
Dept 262 - ELECT		110,752.00	110,732.00
101-262-703.000	PER DIEM	800.00	800.00
101-262-730.000 101-262-801.000	OFFICE SUPPLIES CONSULTANT/PROGRAMMING	15,000.00 15,000.00	15,000.00 15,000.00
101-262-862.000 101-262-901.000	TRAVEL ADVERTISING	200.00 2,200.00	200.00 2,200.00
	ot 262 - ELECTIONS	33,200.00	33,200.00
	HOUSE AND GROUNDS	20, 902 42	10 200 20
101-265-703.000 101-265-704.000	HEAD CUSTODIAN WAGES MAINT/CUSTODIAN WAGES	40,000.00 97,000.00	40,000.00 97,000.00
101-265-705.000 101-265-730.000	PARTTIME WAGES OFFICE SUPPLIES	21,000.00 100.00	21,000.00 100.00
101-265-732.000	FREIGHT	100.00	100.00
101-265-741.000 101-265-742.000	GAS AND OIL VEHICLE SUPPLIES	1,600.00 150.00	1,600.00 150.00
101-265-750.000 101-265-776.000	FLAGS BUILDING MAINTENANCE SUPPLIES	150.00 6,000.00	150.00 6,000.00
101-265-777.000 101-265-779.000	EQUIPMENT MAINTENANCE SUPPLIES CUSTODIAL SUPPLIES	2,000.00 6,000.00	2,000.00 6,000.00
101-265-828.000	GARBAGE PICK-UP	1,800.00	1,800.00
101-265-838.000 101-265-901.000	HEALTH SERVICES ADVERTISING	150.00 50.00	150.00 50.00
101-265-921.000 101-265-921.001	UTILITIES - NATURAL GAS UTILITIES - ELECTRICITY	14,000.00 34,000.00	14,000.00 34,000.00
101-265-921.002 101-265-931.000	UTILITIES - WATER BUILDING MAINTENANCE	5,000.00 30,000.00	5,000.00 30,000.00
101-265-932.000	EQUIPMENT MAINTENANCE	4,000.00	4,000.00
101-265-941.000 101-265-979.000	RENT MACHINERY AND EQUIPMENT	400.00 2,000.00	400.00 2,000.00
101-265-999.000	TRANSFER TO VEH/EQUIP FUND ot 265 - COURTHOUSE AND GROUNDS	7,000.00	7,000.00 272,500.00
Dept 275 - DRAIN		272,500.00	212,500.00
101-275-703.000	DRAIN COMMISSIONER WAGES	5,200.00	5,200.00
101-275-705.000 101-275-728.000	PER DIEM POSTAGE	200.00 25.00	200.00 25.00
101-275-730.000 101-275-805.000	OFFICE SUPPLIES DUES	100.00 150.00	100.00 150.00
101-275-812.000 101-275-854.000	TRAINING INTERNET SERVICE	400.00 300.00	400.00 300.00
101-275-862.000	TRAVEL	700.00	700.00
101-275-901.000 Totals for der	ADVERTISING ot 275 - DRAIN COMMISSIONER	100.00 7,175.00	7,175.00
Dept 301 - SHERI		7,210.00	7,140.00
101-301-703.000	SHERIFF WAGES	63,600.00	63,600.00
101-301-704.000 101-301-704.001	DEPUTY WAGES UNDERSHERIFF WAGES	537,600.00 60,100.00	537,600.00 60,100.00
101-301-709.000 101-301-709.001	OVERTIME & HOLIDAY PAY ONAWAY PATROL	55,000.00 25,000.00	55,000.00 25,000.00
101-301-728.000 101-301-730.000	POSTAGE OFFICE SUPPLIES	400.00 4,500.00	400.00 4,500.00
101-301-732.000	FREIGHT	1,000.00	1,000.00
101-301-741.000	GAS & OIL	30,000.00	30,000.00

Page:

6/9

User: annmarie	DODGET REPORT FOR FRE.	SQUE ISEE COUNTY	14ge. 0,5
DB: Presque Is	le		
		2022-23	2022-23
GL NUMBER	DESCRIPTION	ORIGINAL BUDGET	AMENDED BUDGET
Fund: 101 GENER	231 2000 2000 200 000 200 00000000000000	(616-61	
APPROPRIATIONS	AL FUND		
Dept 301 - SHER 101-301-742.000	IFF DEPARTMENT VEHICLE SUPPLIES	5,000.00	5,000.00
101-301-742.000	UNIFORMS	11,000.00	11,000.00
101-301-746.000 101-301-776.000	AMMUNITION	3,500.00 2,500.00	3,500.00
101-301-777.000	BUILDING MAINTENANCE SUPPLIES EQUIPMENT MAINTENANCE SUPPLIES	1,600.00	2,500.00 1,600.00
101-301-802.000 101-301-805.000	COMPUTER MAINTENANCE	9,000.00 2,000.00	9,000.00 2,000.00
101-301-812.000	DUES TRAINING	5,000.00	5,000.00
101-301-815.000 101-301-838.000	TOWING HEALTH SERVICES	500.00 400.00	500.00 400.00
101-301-853.000	CENTRAL DISPATCH	2,000.00	2,000.00
101-301-854.000 101-301-862.000	INTERNET SERVICE TRAVEL	2,500.00 2,500.00	2,500.00 2,500.00
101-301-901.000	ADVERTISING	300.00	300.00
101-301-931.000 101-301-932.000	BUILDING MAINTENANCE EQUIPMENT MAINTENANCE	10,000.00 1,500.00	10,000.00 1,500.00
101-301-932.000	OFFICE EQUIPMENT MAINTENANCE	750.00	750.00
101-301-934.000	VEHICLE MAINTENANCE MACHINERY & EQUIPMENT	15,000.00	15,000.00
101-301-979.000 101-301-979.010	TASER EQUIPMENT	10,000.00 3,500.00	10,000.00 3,500.00
101-301-980.000	OFFICE EQUIPMENT & FURNITURE	2,500.00	2,500.00
101-301-999.000 Totals for de	TRANSFER OF FUNDS ept 301 - SHERIFF DEPARTMENT	25,000.00 893,250.00	25,000.00 893,250.00
Dept 331 - MARI		1000000	
101-331-703.000	GRANT ADMIN WAGE	1,200.00	1,200.00
101-331-705.000 101-331-709.000	DEPUTY WAGES OVERTIME	7,000.00 500.00	7,000.00 500.00
101-331-741.000	GAS & OIL	1,000.00	1,000.00
101-331-743.000 101-331-777.000	UNIFORMS EQUIPMENT MAINTENANCE SUPPLIES	500.00 350.00	500.00 350.00
101-331-812.000	TRAINING/REGISTRATION EXP.	200.00	200.00
101-331-932.000 101-331-979.000	EQUIPMENT MAINTENANCE MACHINERY & EQUIPMENT	1,000.00 500.00	1,000.00 500.00
	ept 331 - MARINE SAFETY	12,250.00	12,250.00
Dept 332 - SNOW	MOBILE BUDGET		
101-332-704.000	DEPUTY WAGES	3,500.00	3,500.00
101-332-741.000 101-332-743.000	GAS & OIL UNIFORMS	750.00 600.00	750.00 600.00
101-332-777.000	EQUIPMENT MAINTENANCE SUPPLIES	600.00	600.00
101-332-812.000 101-332-932.000	TRAINING/REGISTRATION EXP. EQUIPMENT MAINTENANCE	275.00 1,000.00	275.00 1,000.00
101-332-979.000	MACHINERY AND EQUIPMENT	12,000.00	12,000.00
	ept 332 - SNOWMOBILE BUDGET	18,725.00	18,725.00
Dept 333 - ROAD 101-333-704.000	PATROL DEPUTY WAGES	47,000.00	47,000.00
	ept 333 - ROAD PATROL	47,000.00	47,000.00
Dept 351 - JAIL			
101-351-703.000	SHERIFF WORK PROGRAM COORDINATOR	15,000.00	15,000.00
101-351-704.000 101-351-704.002	CORRECTIONS/CLERKS WAGES F/T COOK	266,600.00 34,500.00	266,600.00 34,500.00
101-351-705.000	PARTTIME WAGES	15,000.00	15,000.00
101-351-709.000 101-351-728.000	OVERTIME & HOLIDAY PAY POSTAGE	32,000.00 250.00	32,000.00 250.00
101-351-730.000	OFFICE SUPPLIES	2,000.00	2,000.00
101-351-732.000 101-351-743.000	FREIGHT UNIFORMS	500.00 6,000.00	500.00 6,000.00
101-351-745.000 101-351-748.000	JAIL SUPPLIES KITCHEN SUPPLIES	17,000.00 3,000.00	17,000.00 3,000.00
101-351-749.000	FOOD	47,000.00	47,000.00
101-351-754.000	SHERIFF WORK CREW SUPPLIES	300.00 1,200.00	300.00
101-351-761.000 101-351-776.000	MEDICAL SUPPLIES BUILDING MAINTENANCE SUPPLIES	1,500.00	1,200.00 1,500.00
101-351-777.000	EQUIPMENT MAINTENANCE SUPPLIES	1,000.00	1,000.00
101-351-802.000 101-351-805.000	COMPUTER MAINTENANCE DUES	10,000.00 1,600.00	10,000.00 1,600.00
101-351-838.000	INMATE HEALTH SERVICES	65,500.00	65,500.00
101-351-838.001 101-351-854.000	NEW EMPLOYEE PHYSICAL INTERNET SERVICE	300.00 2,250.00	300.00 2,250.00
101-351-862.000 101-351-921.000	TRAVEL	500.00 25,000.00	500.00 25,000.00
101-351-921.000	UTILITIES BUILDING MAINTENANCE	6,000.00	6,000.00

BUDGET REPORT FOR PRESQUE ISLE COUNTY

10/14/2022 08:22 PM

10/14/2022 08:22 User: annmarie DB: Presque Isle		FOR PRESQUE ISLE COUNTY	Page: 7/9
GL NUMBER	DESCRIPTION	2022-23 ORIGINAL	2022-23 AMENDED
Secretary and secretary and	No. 25 South State State	BUDGET	BUDGET
Fund: 101 GENERA APPROPRIATIONS Dept 351 - JAIL	L FUND		
101-351-932.000 101-351-958.000	EQUIPMENT MAINTENANCE NOTARY CHARGES	1,500.00 300.00	1,500.00 300.00
101-351-960.000 101-351-979.000 101-351-980.000	PRISONER BOARDING MACHINERY & EQUIPMENT OFFICE EQUIPMENT & FURNITURE	10,000.00 5,500.00 2,000.00	10,000.00 5,500.00 2,000.00
Totals for dep	ot 351 - JAIL	573,300.00	573,300.00
Dept 426 - EMERG 101-426-703.000 101-426-704.000	DIRECTORS WAGES EMER. SERV. DIRECTOR ASSISTANT	31,200.00 1,000.00	31,200.00 1,000.00
101-426-728.000 101-426-730.000 101-426-732.000	POSTAGE OFFICE SUPPLIES FREIGHT	100.00 500.00 100.00	100.00 500.00 100.00
101-426-741.000	GAS & OIL	500.00	500.00
101-426-749.000 101-426-801.000	FOOD CodeRED Contract	500.00 9,888.00	500.00 9,888.00
101-426-805.000 101-426-862.000	DUES TRAVEL	70.00 3,500.00	70.00 3,500.00
101-426-979.000	MACHINERY & EQUIPMENT	150.00	150.00
Totals for dep	ot 426 - EMERGENCY SERVICES	47,508.00	47,508.00
Dept 605 - CONTA	GIOUS DISEASE OTHER SERVICES AND CHARGES	200.00	200.00
101-605-800.000 Totals for der	ot 605 - CONTAGIOUS DISEASE	200.00	200.00
Dept 648 - MEDIC		200.00	200.00
101-648-703.000	MEDICAL EXAMINER FEES	8,000.00	8,000.00
101-648-805.000 101-648-836.000	RETAINER FEE CONTRACTED SERVICES-TRANSPORT	5,000.00 1,000.00	5,000.00 1,000.00
101-648-837.000	AUTOPSY SERVICES	5,000.00	5,000.00
carry of scottons	ot 648 - MEDICAL EXAMINERS	19,000.00	19,000.00
Dept 670 - DEPT. 101-670-703.000	OF HUMAN SERVICES SALARY	3,000.00	3,000.00
101-670-725.000	PER DIEM	1,800.00	1,800.00
101-670-805.000 101-670-812.000	DUES TRAINING/REGISTRATION EXP.	950.00 800.00	950.00 800.00
101-670-862.000	TRAVEL	1,900.00	1,900.00
	ot 670 - DEPT. OF HUMAN SERVICES	8,450.00	8,450.00
Dept 682 - VETER 101-682-703.000	ANS COUNSELOR VETERANS COUNSELOR WAGES	14,400.00	14,400.00
101-682-750.000	FLAGS	3,500.00	3,500.00
101-682-805.000 101-682-812.000	DUES TRAINING	75.00 350.00	75.00 350.00
101-682-862.000	TRAVEL	400.00	400.00
	ot 682 - VETERANS COUNSELOR	18,725.00	18,725.00
Dept 690 - HOUSI: 101-690-704.000	NG COMMISSION CLERKS WAGES	3,000.00	3,000.00
Totals for dep	ot 690 - HOUSING COMMISSION	3,000.00	3,000.00
	LE POINT LIGHTHOUSE		
101-753-728.000 101-753-741.000	POSTAGE GAS & OIL	50.00 175.00	50.00 175.00
101-753-779.000	CUSTODIAL SUPPLIES	800.00	800.00
101-753-828.000 101-753-840.000	GARBAGE PICK-UP WATER SAMPLE TESTING	650.00 300.00	650.00 300.00
101-753-921.000 101-753-931.000	UTILITIES	3,600.00 2,000.00	3,600.00
101-753-931.000	BUILDING MAINTENANCE EQUIPMENT MAINTENANCE	300.00	2,000.00 300.00
101-753-935.000	GROUNDS MAINTENANCE	1,000.00	1,000.00
00000000000000000000000000000000000000	ot 753 - 40 MILE POINT LIGHTHOUSE	8,875.00	8,875.00
Dept 802 - PLAT 101-802-703.000	PER DIEM	60.00	60.00
	ot 802 - PLAT BOARD	60.00	60.00
Dept 851 - BONDS 101-851-908.000	AND INSURANCE PUBLIC OFFICIALS BONDS-TWP TREASUR	4,000.00	4,000.00
101-851-908.001	PUBLIC OFFICIALS BONDS -COUNTY OF	1,500.00 3,000.00	1,500.00 3,000.00
101-851-909.000 101-851-910.000	LIFE INSURANCE PREMIUMS SICK AND ACCIDENT PREMIUMS	10,500.00	10,500.00
101-851-911.000	PROPERTY & LIABILITY INSURANCE	105,000.00	105,000.00

10/14/2022 08:22 PM BUDGET REPORT FOR PRESQUE ISLE COUNTY User: annmarie DB: Presque Isle		Page: 8/9	
		2022-23	2022-23
GL NUMBER	DESCRIPTION	ORIGINAL BUDGET	AMENDED BUDGET
Fund: 101 GENERA	L FUND		
APPROPRIATIONS Dept 851 - BONDS	AND INSUBANCE		
101-851-911.001	WORKERS COMPENSATION INSURANCE	25,000.00	25,000.00
101-851-912.000	LIABILITY -DEDUCTIBLES ot 851 - BONDS AND INSURANCE	9,000.00 158,000.00	9,000.00 158,000.00
Dept 852 - HEALT		130,000.00	150,000.00
101-852-714.000	DENTAL INSURANCE PREMIUM	50,000.00	50,000.00
101-852-716.000 101-852-716.010	HOSPITALIZATION INSURANCE HRA PROCESSING FEES	610,000.00 4,800.00	610,000.00 4,800.00
101-852-726.000	HSA - EMPLOYER CONTRIBUTIONS	130,000.00	130,000.00
101-852-805.000 101-852-965.000	DUES PAYMENT IN LIEU OF HEALTH INS. PRI	500.00 68,000.00	500.00 68,000.00
Totals for dep	ot 852 - HEALTH INSURANCE	863,300.00	863,300.00
	YER'S SHARE OF SOCIAL SECURITY		
101-862-715.000	EMLOYER SOCIAL SECURITY	163,000.00	163,000.00
ADDITIONAL MANAGED WANTA	bt 862 - EMPLOYER'S SHARE OF SOCIAL	163,000.00	163,000.00
Dept 863 - EMPLO	YER'S SHARE OF MEDICARE EMPLOYER MEDICARE	32,000.00	32,000.00
Totals for dep	ot 863 - EMPLOYER'S SHARE OF MEDICAF	32,000.00	32,000.00
Dept 896 - COMMU	NICATIONS EXPENSE		
101-896-802.000 101-896-807.000	INTERNET CONSULT/ MAINT FEE CONSULTANT	1,100.00 20,000.00	1,100.00 20,000.00
101-896-852.000	TELEPHONE	23,000.00	23,000.00
101-896-854.000 101-896-855.000	INTERNET SERVICE VIRTUAL BACK-UP AGREEMENT	3,000.00 3,200.00	3,000.00 3,200.00
101-896-932.000	TELEPHONE MAINTENANCE	1,500.00	1,500.00
101-896-979.000 Totals for der	MACHINERY & EQUIPMENT ot 896 - COMMUNICATIONS EXPENSE	2,000.00 53,800.00	2,000.00 53,800.00
Dept 956 - RETIR			
101-956-718.000	RETIREMENT	550,000.00	550,000.00
Totals for dep	ot 956 - RETIREMENT	550,000.00	550,000.00
Dept 958 - DUPLI 101-958-730.000	CATING OFFICE SUPPLIES	5,000.00	5,000.00
101-958-828.000	RECYCLABLE PICKUP	2,700.00	2,700.00
Totals for dep	ot 958 - DUPLICATING	7,700.00	7,700.00
TOTAL APPROPRIA	rions	6,253,174.25	6,253,174.25
NET OF REVENUES/A	PPROPRIATIONS - FUND 101	5,153.58	5,153.58
BEGINNING	FUND BALANCE		
ENDING FUR	ND BALANCE		
ESTIMATED REVENU	& RECREATION-40 MILE POINT ES		
Dept 000 208-000-671.000	RENTAL - FOG SIGNAL BUILDING	600.00	600.00
Totals for dep		600.00	600.00
TOTAL ESTIMATED		600.00	600.00
	PPROPRIATIONS - FUND 208 FUND BALANCE	600.00	600.00
ENDING FUN Fund: 508 OCQUEO ESTIMATED REVENU	ND BALANCE C OUTDOOR REC. FUND		
Dept 000 508-000-671.000	RENTALS-OCQUEOC OUTDOOR RECREATION	10,000.00	10,000.00
Totals for dep	200 mg - 200	10,000.00	10,000.00
TOTAL ESTIMATED	REVENUES	10,000.00	10,000.00
APPROPRIATIONS		control (a) • Application of Application (a) and application (a)	**************************************
Dept 000	DARDERT WAS SEC	4 500 00	4 500 00
508-000-707.000 508-000-741.000	PARTTIME WAGES GAS AND OIL	4,500.00 250.00	4,500.00 250.00
508-000-776.000 508-000-778.000	BUILDING MAINTENANCE SUPPLIES GROUNDS MAINTENANCE SUPPLIES	6,000.00 150.00	6,000.00 150.00
508-000-779.000	CUSTODIAL SUPPLIES	700.00	700.00
508-000-828.000	GARBAGE PICK-UP	1,000.00	1,000.00

State of Michigan Strategic Fund Historical Preservation Office



GRETCHEN WHITMER
GOVERNOR

STATE OF MICHIGAN
MICHIGAN STRATEGIC FUND
STATE HISTORIC PRESERVATION OFFICE

MARK A. BURTON

Tuesday, April 13, 2021

Ms. Mary Ann Heidemann Friends of the Ocqueoc Outdoor Center 7449 US 23 North Rogers City, Michigan 49779

Dear Ms. Heidemann,

I am pleased to inform you that the Keeper of the National Register has listed Camp Black Lake (Ocqueoc Outdoor Center), 7142 Ocqueoc Lake Road, Ocqueoc Township, Presque Isle County, Michigan, in the National Register of Historic Places. The property was listed on April 6, 2021. For your reference, the National Register Reference Number for this property is 100006365, and the State Historic Preservation Office (SHPO) Site number is P47984.

The National Register of Historic Places is the official list of the nation's historic places worthy of preservation. Authorized by the National Historic Preservation Act of 1966, as amended, the National Register of Historic Places is part of a national program to coordinate and support public and private efforts to identify, document, and protect America's historic and archeological resources. Nominations of properties to the National Register are made by the State Historic Preservation Officer. In Michigan, the SHPO is part of the Michigan Strategic Fund. Information on SHPO, the National Register, and related programs can be found at michigan.gov/shpo.

Listing in the National Register does not place any legal restrictions on, or make requirements of, a property or a property owner. Listing in the National Register not only documents historic properties, it allows for consideration in the planning of federal or federally assisted projects; provides eligibility for federal tax benefits; qualifies properties for federal assistance for historic preservation, when funds are available; serves as a catalyst for economic development; and promotes heritage education and tourism. Additionally, funding programs and organizations may require or look favorably upon National Register designation.

The SHPO works with property owners, government agencies, and others to identify and preserve Michigan's historic and significant above- and below-ground properties. We facilitate investment in communities throughout the state by assisting our partners in identifying historic buildings and places, all significant parts of the state's economic, cultural, and social centers.

I invite you to contact our office with any questions you may have. Questions about this listing or the National Register program may be addressed to Todd A. Walsh, National Register Coordinator, at WalshT@michigan.gov or (517) 335-9854.

Thank you for your support in preserving Michigan's unique heritage.

Sincerely,


Martha MacFarlane-Faes

Deputy State Historic Preservation Officer

MICHIGAN
SHPO
STATE HISTORIC
PRESERVATION OFFICE

300 NORTH WASHINGTON SQUARE • LANSING, MICHIGAN 48913 michigan.gov/shpo • (517) 335-9840

Preservation Office of Michigan National Registry – State of Michigan Preservation Office



Upon nomination by the State Historic Preservation Officer of Michigan, the Keeper of the National Register, National Park Service, United States Department of the Interior has entered

Camp Black Lake

7142 OCQUEOC LAKE ROAD
OCQUEOC TOWNSHIP, PRESQUE ISLE COUNTY, MICHIGAN

in the

National Register of Historic Places

Mark A. Rodman State Historic Preservation Officer TUEBOR COMB PICE

APRIL 6, 2021

Date of Listing

Presque Isle County - Michigan State University 4-H Extension Community Garden Improvements

Sunrise Side Community Garden Budget 2022-2023						
Project Expenses:	Lake Huron Forever	CFNEM Grant	First Fed Legacy Foundations & Kiwanis Club of Rogers City	Jesse Chappa Building		Total
Non Employee Expenses						
City of Rogers City-DPW Labor (Sign placement, installation)	\$ -				\$	-
Professional Consultant (Otsego Conservation District, 1-day						
workshop including travel)	\$ 300.00				\$	300.00
Social Media Development (Facebook Page, manage)	\$ 300.00				\$	300.00
Marketing/Advertising						
8 1/2" x 11" trifold-Information brochure (#500 qty @ .50						
each)	\$ 250.00				\$	250.00
Materials/Supplies						
Rainbarrels @ \$120 each x 20 Barrels	\$ 2,400.00				5	2,400.00
Composter	\$ 299.00				s	299.00
Paint Supplies	\$ 500.00				\$	500.00
Metal Signage - 3 qty @ \$300	\$ 900.00				\$	900.00
Wood Framing 3 @ 100	\$ 300.00				\$	300.00
Native tree planting (Hardwoods)						
London Plain - 5' - 6' @ \$140	\$ 140.00				\$	140.00
Hackberry - @ \$150	\$ 150.00				\$	150.00
Tulip Tree - @ \$160	\$ 160.00				\$	160.00
Red Oak - @ \$90	\$ 90.00				\$	90.00
Kentucky Coffee - @ \$140	\$ 140.00				\$	140.00
Native Plants						
Sungarden Plantings 48 qts	\$ 225.00				\$	225.00
Butterfly Garden Plantings qts	\$ 225.00				\$	225.00
Shade Garden Plantings 48 qts	\$ 225.00				\$	225.00
Pollinator Garden Plantings 48 qts	\$ 225.00				\$	225.00
Fruit Trees						
Apple Tree x 2	\$ 140.00				\$	140.00
Peach Tree @ 1	\$ 140.00				\$	140.00
Pear Tree @ 1	\$ 140.00				\$	140.00
Cherry Tree @ 1	\$ 140.00				\$	140.00
Elderberry Bush @ \$70	\$ 70.00				\$	70.00
Instruments for Interactive Sound Garden			\$ 1,500.00		\$	1,500.00
Site prep and Foundation for Pergola				\$ 5,000.00	\$	5,000.00
					-	
Pergola/Education Space		\$ 3,000.00			\$	3,000.00

Post Completion Self-Certification Reports (MDNR)



Michigan Department of Natural Resources - Grants Management

PUBLIC OUTDOOR RECREATION GRANT POST-COMPLETION SELF-CERTIFICATION REPORT This information required under authority of Part 19, PA 451 of 1994, as amended;

the Land and Water Conservation Fund Act of 1965, 78 St.	at. 897 (1964); and Part 715, of PA 45	1 of 1994, as amend	ed.
GRANT TYPE: ☐ MICHIGAN NATURAL RESOURCES TO (Please select one) ☐ LAND AND WATER CONSERVATION FOR THE CONSERVATIO		HIGAN İNITIATIVE N PASSPORT	BOND FUND
GRANTEE: Presque Isle County			
PROJECT NUMBER: <u>26-00293</u> P	ROJECT TYPE: Developmen	nt	* ***
PROJECT TITLE: Presque Isle County Park (4)	0-Mile Point Lighthou	ise)	
PROJECT SCOPE: Parking, picnic area, toile	t facilities, renovat	ion, & more	9
TO BE COMPLETED BY LOCAL GOVERNMENT AGENCY (GRA			
Name of Agency (Grantee)	Contact Person	Title	1-
Presque Isle County	Ann Marie Main	County Cle	erk
Address 151 East Huron Avenue	Telephone 989-734-3288		
City, State, ZIP	Email		***
Roger City, Michigan, 49779	piclerk@picounty.org		
SITE DEVELOPMENT		**************	
Any change(s) in the facility type, site layout, or recreation a lf yes, please describe change(s).	ctivities provided?		⊠Yes □No
The site has received additional facilities	including a shed, chic	cken coop, a	nd garden
area.			
Has any portion of the project site been converted to a use of describe what portion and describe use (This would include buildings)	other than outdoor recreation? e cell towers and any non-recr	if yes, please reation	∐Yes ⊠No
Are any of the facilities obsolete? If yes, please explain.			□Yes ⊠No
SITE QUALITY			
Is there a park entry sign which identifies the property or fac If yes, please provide a photograph of the sign If no, please		a?	⊠Yes □No
Are the facilities and the site being properly maintained?	f no, please explain		⊠Yes □No
Is vandalism a problem at this site? If yes, explain the measure	s being taken to prevent or minir	nize vandalism.	∐Yes ⊠No

PR1944 (Rev 07/07/2014)

Appendix A-111

Page 1

s maintenance scheduled on a regular basis? If yes, give schedule. If no, please explain. The property has an onsite caretaker.	⊠Yes □No
ENERAL	
s a Program Recognition plaque permanently displayed at the site? If yes, please provide a photograph (Not required for Bond Fund Grants)	□Yes □No □N/A
s any segment of the general public restricted from using the site or facilities? i.e. resident only, league only, boaters only, etc.) If yes, please explain.	⊠Yes □No
The lightkeeper's house is a two-story duplex. One side of the lightkee	per's
house is occupied year-round by a caretaker.	
s a fee charged for use of the site or facilities? If yes, please provide fee structure.	∐Yes ⊠No
What are the hours and seasons for availability of the site?	
The park is open year-round. Closed Monday, Tue-Sat 10am-4pm Sunday 12p	от-4рт

Page 2

PR1944 (Rev 07/07/2014)

PR1944 (Rev 07/07/2014)

POST COMPLETION SELF-CERTIFICATION REPORT - CONT'D

CERTIFICATION		
I do hereby certify that I am duly elected, appointed and and answers provided herein are true and accurate to th		
Ann Marie Main Please print	Grantee Authorized Signature	01-09-2023 Date
Laura A. Rhode	Laura a. Mode Witness Signature	01-09-2023 Date

Send completed report to: POST COMPLETION GRANT INSPECTION REPORTS

GRANTS MANAGEMENT

MICHIGAN DEPARTMENT OF NATURAL RESOURCES

PO BOX 30425

LANSING MI 48909-7925

Page 3



Michigan Department of Natural Resources - Grants Management

PUBLIC OUTDOOR RECREATION GRANT

POST-COMPLETION SELF-CERTIFICATION REPORT
This information required under authority of Part 19, PA 451 of 1994, as amended; the Land and Water Conservation Fund Act of 1965, 78 Stat. 897 (1964); and Part 715, of PA 451 of 1994, as amended.

GRANT TYPE: ☐ MICHIGAN NATURAL RESOURCES TR (Please select one) ☐ LAND AND WATER CONSERVATION F	UND RECREATION PASSPORT	BOND FUND
GRANTEE: Forty Mile Point Lighthouse	- Presque Isle County	
PROJECT NUMBER: BF 89-202 PI	ROJECT TYPE: Development	
PROJECT TITLE: Forty Mile Point Lighthouse		
PROJECT SCOPE: Modern restrooms, museum ren	novation, bathhouse roof, & more	3
TO BE COMPLETED BY LOCAL GOVERNMENT AGENCY (GRA		
Name of Agency (Grantee) Presque Isle County	Contact Person Title Ann Marie Main County Cle	rk
Address	Теlерhопе	
151 East Huron Avenue	989-734-3288	
City, State, ZIP	Email	
Roger City, Michigan, 49779	piclerk@picounty.org	
SITE DEVELOPMENT		
Any change(s) in the facility type, site layout, or recreation as If yes, please describe change(s).	ctivities provided?	⊠Yes □No
The site has received additional facilities	including a storage shed, chicken	coop and
garden area.		
Has any portion of the project site been converted to a use of describe what portion and describe use. (This would include buildings)		□Yes ⊠No
Are any of the facilities obsolete? If yes, please explain.		∐Yes ⊠No
		20
SITE QUALITY		6
Is there a park entry sign which identifies the property or faci If yes, please provide a photograph of the sign. If no, please		⊠Yes □No
Are the facilities and the site being properly maintained? If	no, please explain	⊠Yes □No
Is vandalism a problem at this site? If yes, explain the measures	being taken to prevent or minimize vandalism	□Yes ⊠No

Appendix A-114

Page 1

PR1944 (Rev 07/07/2014)

Post Completion Self-Certification Report - Cont'd	
Is maintenance scheduled on a regular basis? If yes, give schedule. If no, please explain. The property has an onsite caretaker.	⊠Yes □No
GENERAL	
Is a Program Recognition plaque permanently displayed at the site? If yes, please provide a photograph. (Not required for Bond Fund Grants)	□Yes □No ⊠N/A
Is any segment of the general public restricted from using the site or facilities? (i.e. resident only, league only, boaters only, etc.) If yes, please explain.	⊠Yes □No
The lightkeeper's house is a two-story duplex. One side of the lightkeep	per's
house is occupied year-round by a caretaker.	
Is a fee charged for use of the site or facilities? If yes, please provide fee structure.	∐Yes ⊠No
What are the hours and seasons for availability of the site?	
The park is open year-round. Closed Monday, Tue-Sat 10am-4pm Sunday 12pm	n-4pm.
All improvements appeared to be functional and in good working condition.	

Page 2 PR1944 (Rev 07/07/2014)

POST COMPLETION SELF-CERTIFICATION REPORT - CONT'D

CERTIFICATION	1. All	
I do hereby certify that I am duly elected, appointed and/o and answers provided herein are true and accurate to the		
Ann Marie Main Please print	Grantée Authorized Signature	01-09-2023 Date
Laura A Rhode Please print	Rawa a. Ilhode Witness Signature	01-09-2023 Date

POST COMPLETION GRANT INSPECTION REPORTS Send completed report to:

GRANTS MANAGEMENT

MICHIGAN DEPARTMENT OF NATURAL RESOURCES

PO BOX 30425 LANSING MI 48909-7925

PR1944 (Rev 07/07/2014) Page 3



Michigan Department of Natural Resources - Grants Management

PUBLIC OUTDOOR RECREATION GRANT POST-COMPLETION SELF-CERTIFICATION REPORT

This information required under authority of Part 19, PA 451 of 1994, as amended; the Land and Water Conservation Fund Act of 1965, 78 Stat. 897 (1964); and Part 715, of PA 451 of 1994, as amended

GRANT TYPE: MICHIGAN NATURAL RESOURCES TR (Please select one) LAND AND WATER CONSERVATION F		E BOND FUND
GRANTEE: Presque Isle County		
PROJECT NUMBER: TF 10-035	ROJECT TYPE; Development	
PROJECT TITLE: Millersburg Northeastern Mic	chigan Trailhead	-
PROJECT SCOPE: Pavilion, walkways, interpre		e
TO BE COMPLETED BY LOCAL GOVERNMENT AGENCY (GRAName of Agency (Grantee)	ANTEE) Contact Person Title	
Presque Isle County	Ann Marie Main County Cle	erk
Address 151 East Huron Avenue	Telephone 989-734-3288	
City, State, ZIP	Email	5 CO. C. S. S. S. S. S.
Roger City, Michigan, 49779	piclerk@picounty.org	
SITE DEVELOPMENT		
Any change(s) in the facility type, site layout, or recreation a lf yes, please describe change(s).	ctivities provided?	□Yes ⊠No
Has any portion of the project site been converted to a use of describe what portion and describe use. (This would include buildings.)	other than outdoor recreation? If yes, please e cell towers and any non-recreation	∐Yes ⊠No
Are any of the facilities obsolete? If yes, please explain.		□Yes ⊠No
SITE QUALITY		
Is there a park entry sign which identifies the property or facilifyes, please provide a photograph of the sign of		⊠Yes ∐No
Are the facilities and the site being properly maintained? If	no, please explain	⊠Yes □No
Is vandalism a problem at this site? If yes, explain the measures	s being taken to prevent or minimize vandalism.	□Yes ⊠No

Appendix A-117

Page 1

PR1944 (Rev 07/07/2014)

POST COMPLETION SELF-CERTIFICATION REPORT - CONT'D	
Is maintenance scheduled on a regular basis? If yes, give schedule. If no, please explain. Village of Millersburg maintains the grounds including mowing, snow removed.	⊠Yes □No oval, janitorial
services, ice rink preparation for winter and general repair services.	
GENERAL	
Is a Program Recognition plaque permanently displayed at the site? If yes, please provide a photograph. (Not required for Bond Fund Grants)	⊠Yes □No □N/A
Is any segment of the general public restricted from using the site or facilities? (i.e resident only, league only, boaters only, etc.) If yes, please explain.	∐Yes ⊠No
is a fee charged for use of the site or facilities? If yes, please provide fee structure.	∐Yes ⊠No
What are the hours and seasons for availability of the site? The facility is open year-round 24/7	

PR1944 (Rev 07/07/2014)

Appendix A-118

Page 2

POST COMPLETION SELF-CERTIFICATION REPORT - CONT'D

CERTIFICATION		
I do hereby certify that I am duly elected, appointed and/ and answers provided herein are true and accurate to th	or authonzed by the Grantee named above e best of my personal knowledge, informatio	and that the information on and belief.
Ann Marie Main Please print	Uniter of Marie Grantee Authorized Signature	01-09-2023
Laura A. Rhode	Rawa a . Mode Witness Signeture	01-09-2023 Date

Send completed report to:

POST COMPLETION GRANT INSPECTION REPORTS

GRANTS MANAGEMENT
MICHIGAN DEPARTMENT OF NATURAL RESOURCES

PO BOX 30425

LANSING MI 48909-7925



Michigan Department of Natural Resources - Grants Management

PUBLIC OUTDOOR RECREATION GRANT POST-COMPLETION SELF-CERTIFICATION REPORT

This information required under authority of Part 19, PA 451 of 1994, as amended; the Land and Water Conservation Fund Act of 1965, 78 Stat. 897 (1964), and Part 715, of PA 451 of 1994, as amended.

GRANT TYPE: ☐ MICHIGAN NATURAL RESOURCES TO (Please select one) ☐ LAND AND WATER CONSERVATION FOR		HERECOMPANY SOUND MANAGEMENT TO THE OWNER OF THE OWNER OW
GRANTEE: Presque Isle County	W MANUAL CONTRACTOR	
PROJECT NUMBER: RP 17-0054 P	ROJECT TYPE: Development	
PROJECT TITLE: Ocqueoc Outdoor Center/Camp	Black Lake	
PROJECT SCOPE: Renovation of the historic	garage for a workshop & m	nore
TO BE COMPLETED BY LOCAL GOVERNMENT AGENCY (GR. Name of Agency (Grantee)	ANTEE) Contact Person Title	9
Presque Isle County		unty Clerk
Address	Telephone	
151 East Huron Avenue	989-734-3288	
City, State, ZIP	Email	
Roger City, Michigan, 49779	piclerk@picounty.org	
SITE DEVELOPMENT		
Any change(s) in the facility type, site layout, or recreation a If yes, please describe change(s).	ctivities provided?	□Yes ⊠No
in you, ploade decorbe orange(o).		
		·
The state of the s		7 100
Has any portion of the project site been converted to a use of describe what portion and describe use. (This would include buildings.)		
Are any of the facilities obsolete? If yes, please explain		□Yes ⊠No
		8 B B B B B B B B B B B B B B B B B B B
SITE QUALITY		
Is there a park entry sign which identifies the property or fac If yes, please provide a photograph of the sign If no, please		⊠Yes □No
Are the facilities and the site being properly maintained?	no plagge explain	⊠Yes □No
The the facilities and the site being properly maintained?	no, picase expiaiti.	► Nates □IAO
Is vandalism a problem at this site? If yes, explain the measures	being taken to prevent or minimize va	andalism. ☐Yes ⊠No
	· · · · · · · · · · · · · · · · · · ·	

Appendix A-120

PR1944 (Rev 07/07/2014)

Is a Program Recognition plaque permanently displayed at the site? If yes, please provide a photograph. (Not required for Bond Fund Grants) Is any segment of the general public restricted from using the site or facilities? (i.e. resident only, league only, boaters only, etc.) If yes, please explain. Is a fee charged for use of the site or facilities? If yes, please provide fee structure. Fees are charged for summer camps, recreational events, weddings, etc. Fees vary based on the time, and facilities rented. What are the hours and seasons for availability of the site? The Ocqueoc Center is open 24/7 with the exception of special event activities.	'es
Is a Program Recognition plaque permanently displayed at the site? If yes, please provide a photograph. (Not required for Bond Fund Grants) Is any segment of the general public restricted from using the site or facilities? (I e. resident only, league only, boaters only, etc.) If yes, please explain. Is a fee charged for use of the site or facilities? If yes, please provide fee structure. Fees are charged for summer camps, recreational events, weddings, etc. Fees vary based on the time, and facilities rented. What are the hours and seasons for availability of the site? The Ocqueoc Center is open 24/7 with the exception of special event activities.	□Yes ⊠No
(i.e. resident only, league only, boaters only, etc.) If yes, please explain. Is a fee charged for use of the site or facilities? If yes, please provide fee structure. Fees are charged for summer camps, recreational events, weddings, etc. Fees vary based on the time, and facilities rented. What are the hours and seasons for availability of the site? The Ocqueoc Center is open 24/7 with the exception of special event activiti	
Fees are charged for summer camps, recreational events, weddings, etc. Fees vary based on the time, and facilities rented. What are the hours and seasons for availability of the site? The Ocqueoc Center is open 24/7 with the exception of special event activiti	⊠Yes ∐No
What are the hours and seasons for availability of the site? The Ocqueoc Center is open 24/7 with the exception of special event activiti	
The Ocqueoc Center is open 24/7 with the exception of special event activiti	
	.es.

Page 2 PR1944 (Rev 07/07/2014)

POST COMPLETION SELF-CERTIFICATION REPORT - CONT'D

CERTIFICATION	W 450 W 10.00 P	
I do hereby certify that I am duly elected, appointed and/ and answers provided herein are true and accurate to th	or authorized by the Grantee named abo e best of my personal knowledge, informa	ve and that the information ation and belief.
Ann Marie Main Please print	Charles Authorized Signature	: 6/-10-202 3
Laura A. Rhode Please print	Laura a. Mode Witness Signature	1- 10-23 Date

Send completed report to: POST COMPLETION GRANT INSPECTION REPORTS

GRANTS MANAGEMENT

MICHIGAN DEPARTMENT OF NATURAL RESOURCES

PO BOX 30425

LANSING MI 48909-7925

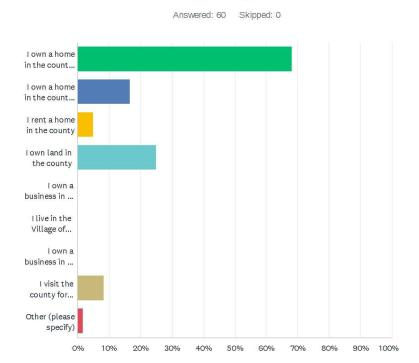
Appendix A-122

Page 3

Presque Isle County Recreation Plan Survey Results

Presque Isle County/Village of Posen Master Plan and Presque Isle County Recreation Plan Survey 2022

Q1 Please indicate your property interest in Presque Isle County (markall that apply):



ANSWER CHOICES		RESPONSES	
I own a hor	me in the county and reside there	68.33%	41
I own a hor	me in the county but do not reside there	16.67%	10
I rent a hor	me in the county	5.00%	3
I own land	in the county	25.00%	15
I own a bus	siness in the county	0.00%	0
I live in the	e Village of Posen	0.00%	0
I own a bus	siness in the Village of Posen	0.00%	0
I visit the o	county for recreational purposes	8.33%	5
Other (plea	ase specify)	1.67%	1
Total Resp	ondents: 60		
#	OTHER (PLEASE SPECIFY)	DATE	

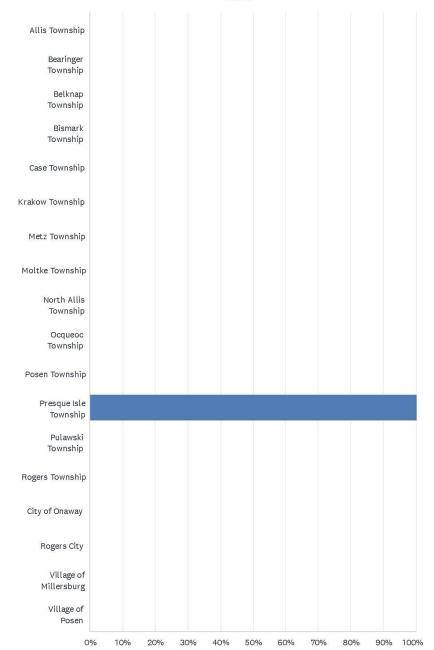
1/57

1	I own a home and reside seasonally	4/19/2022 8:20 PM
---	------------------------------------	-------------------

Q2 Please select which community you reside in.

Answered: 60 Skipped: 0



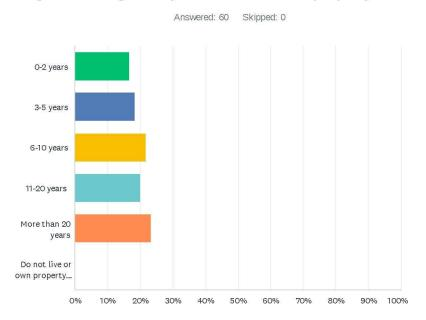


4/57

ANSWE	ER CHOICES	RESPONSES	
Allis To	wnship	0.00%	0
Bearinge	er Township	0.00%	0
Belknap	Township	0.00%	0
Bismark	(Township	0.00%	0
Case To	ownship	0.00%	0
Krakow	Township	0.00%	0
Metz To	ownship	0.00%	0
Moltke ⁻	Township	0.00%	0
North Al	llis Township	0.00%	0
Ocqueo	c Township	0.00%	0
Posen T	ownship	0.00%	0
Presque	e Isle Township	100.00%	60
Pulawsk	ki Township	0.00%	0
Rogers	Township	0.00%	0
City of C	Onaway	0.00%	0
Rogers	City	0.00%	0
Village of Millersburg		0.00%	0
Village of Posen		0.00%	0
TOTAL			60
#	OTHER (PLEASE SPECIFY)	DA	TE
	There are no responses.		

5 / 57

Q3 How long have you lived or owned property here?

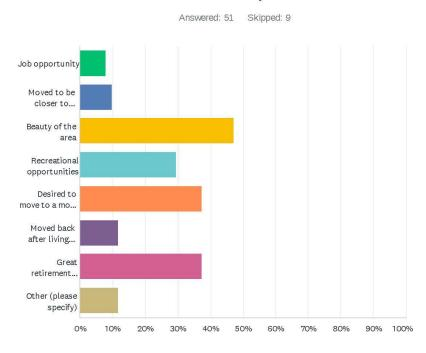


ANSWER CHOICES	RESPONSES	
0-2 years	16.67%	10
3-5 years	18.33%	11
6-10 years	21.67%	13
11-20 years	20.00%	12
More than 20 years	23.33%	14
Do not live or own property here	0.00%	0
TOTAL		60

4/19/2022 5:45 PM

Presque Isle County/Village of Posen Master Plan and Presque Isle County Recreation Plan Survey 2022

Q4 If you are not originally from here, what made you move to Presque Isle County?



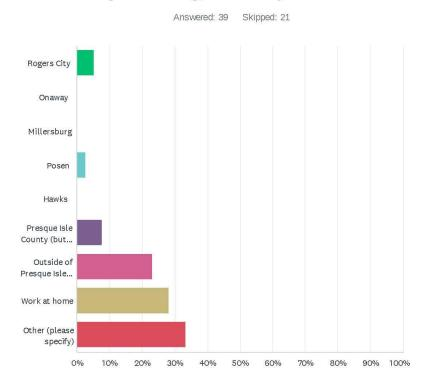
ANSWER CHOICES RESPONSE		ONSES
Job opp	ortunity 7.84%	4
Moved t	to be closer to family 9.80%	5
Beauty	of the area 47.069	6 24
Recreat	ional opportunities 29.419	6 15
Desired	to move to a more rural area 37.259	6 19
Moved back after living elsewhere 11.769		6
Great re	stirement destination 37.259	6 19
Other (p	please specify) 11.769	6
Total Re	espondents: 51	
#	OTHER (PLEASE SPECIFY)	DATE
1	Grandfather started here in the 1920s, camping, trapping etc	4/22/2022 11:33 AM
2	Was originally from here and lived here as a child but moved back to be closer to my fami	lv. 4/19/2022 7:30 PM

3

Summer home

4	Also had family cottage on Long Lake for several generations	4/19/2022 5:43 PM
5	Family homestead property	4/19/2022 5:34 PM
6	Less people	4/19/2022 5:30 PM

Q5 If working, where to you work?



ANSWER CHOICES	RESPONSES	
Rogers City	5.13%	2
Onaway	0.00%	0
Millersburg	0.00%	0
Posen	2.56%	1
Hawks	0.00%	0
Presque Isle County (but outside a city/village)	7.69%	3
Outside of Presque Isle County	23.08%	9
Work at home	28.21%	11
Other (please specify)	33.33%	13
TOTAL		39

OTHER (PLEASE SPECIFY)

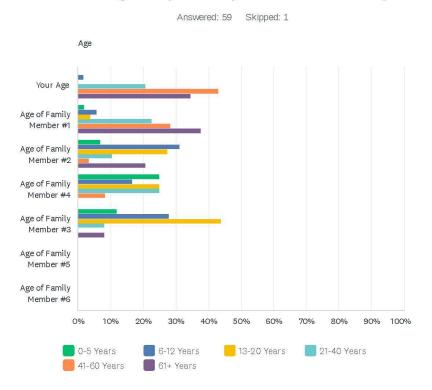
Alpena, Michigan

4/20/2022 12:13 PM

9 / 57

2	Retired	4/20/2022 9:51 AM
3	Alpena	4/20/2022 8:12 AM
4	RETIRED	4/19/2022 9:13 PM
5	Alpena	4/19/2022 7:54 PM
6	Columbus Ohio	4/19/2022 7:42 PM
7	Detroit	4/19/2022 7:01 PM
8	Retired	4/19/2022 5:50 PM
9	Retired	4/19/2022 5:43 PM
10	City Hall	4/19/2022 5:37 PM
11	Alpena	4/19/2022 5:36 PM
12	retired	4/19/2022 5:31 PM
13	Retired	4/19/2022 5:30 PM

Q6 What are the ages of you and your household family members?

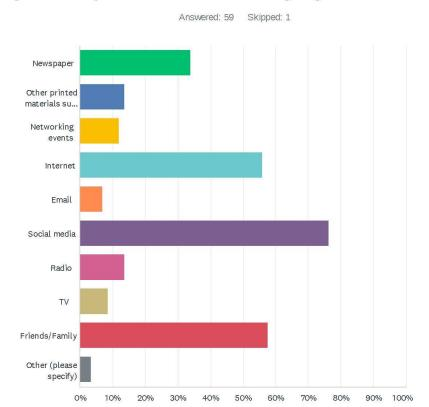


Age							
	0-5 YEARS	6-12 YEARS	13-20 YEARS	21-40 YEARS	41-60 YEARS	61+ YEARS	TOTAL
Your Age	0.00%	1.72% 1	0.00%	20.69% 12	43.10% 25	34.48% 20	58
Age of Family Member #1	1.89% 1	5.66% 3	3.77% 2	22.64% 12	28.30% 15	37.74% 20	53
Age of Family Member #2	6.90% 2	31.03% 9	27.59% 8	10.34% 3	3.45%	20.69% 6	29
Age of Family Member #4	25.00% 3	16.67% 2	25.00% 3	25.00% 3	8.33% 1	0.00%	12
Age of Family Member #3	12.00% 3	28.00% 7	44.00% 11	8.00% 2	0.00%	8.00% 2	25
Age of Family Member #5	0.00%	0.00%	0.00%	0.00%	0.00%	0.00%	0
Age of Family Member #6	0.00%	0.00%	0.00%	0.00%	0.00%	0.00%	0

Appendix A-133

11/57

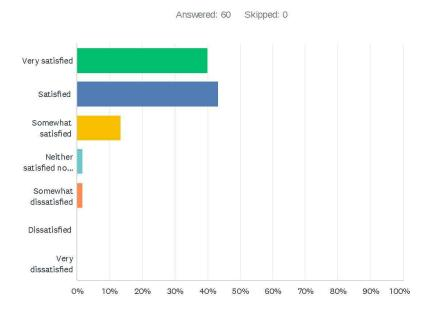
Q7 How do you find out about what's going on in the county?



ANSWER CHOICES	RESPONSES	
Newspaper	33.90%	20
Other printed materials such as flyers and brochures	13.56%	8
Networking events	11.86%	7
Internet	55.93%	33
Email	6.78%	4
Social media	76.27%	45
Radio	13.56%	8
TV	8.47%	5
Friends/Family	57.63%	34
Other (please specify)	3.39%	2
Total Respondents: 59		

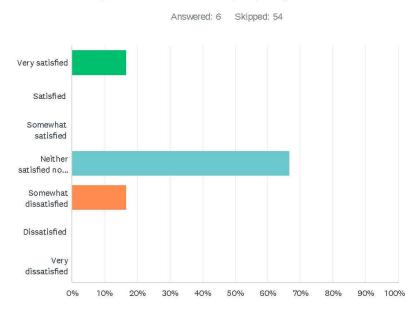
#	OTHER (PLEASE SPECIFY)	DATE
1	Presque Isle Happenings	4/22/2022 12:19 PM
2	Live there in summer	4/19/2022 5:35 PM

Q8 Generally speaking, how satisfied are you with Presque Isle County as a place to live, own property, or visit?



ANSWER CHOICES	RESPONSES	
Very satisfied	40.00%	24
Satisfied	43.33%	26
Somewhat satisfied	13.33%	8
Neither satisfied nor dissatisfied	1.67%	1
Somewhat dissatisfied	1.67%	1
Dissatisfied	0.00%	0
Very dissatisfied	0.00%	0
TOTAL		60

Q9 If you live in the Village of Posen, how satisfied are you with Posen as a place to live, own property, or visit?



ANSWER CHOICES	RESPONSES	
Very satisfied	16.67%	1
Satisfied	0.00%	0
Somewhat satisfied	0.00%	0
Neither satisfied nor dissatisfied	66.67%	4
Somewhat dissatisfied	16.67%	1
Dissatisfied	0.00%	0
Very dissatisfied	0.00%	0
TOTAL		6

Q10 What makes Presque Isle County a great place to live, own property, or visit?

Answered: 39 Skipped: 21

#	RESPONSES	DATE
1	No crowds. Beautiful lakes and lots of woods	4/23/2022 9:15 AM
2	Not a city, quiet people keep to themselves, no crime etc.	4/22/2022 12:19 PM
3	It's very quiet. Although, over the last 15+ years there have been just too many people. Not good people either. Too noisy, obnoxious, rude and have caught some of these newer people trespassing.	4/22/2022 11:33 AM
4	Rural	4/21/2022 10:59 PM
5	The natural beauty of the area is the main attraction. The rural environment is a plus as well. Considering I was born and raised in the area always draws me back.	4/21/2022 10:46 AM
6	The Lakes	4/21/2022 10:28 AM
7	Grand Lake	4/21/2022 8:35 AM
8	Relatively unspoiled, natural beauty. Uncrowded and relative lack of too many tourists in summer.	4/20/2022 12:43 PM
9	Peace and quiet and beauty	4/20/2022 12:32 PM
10	Long lake, grand lake, huron lake.	4/20/2022 12:13 PM
11	Love the country living and small town feel Presque Isle has to offer.	4/20/2022 11:20 AM
12	Hiking, water and tranquility	4/20/2022 11:11 AM
13	Access to lake with clean water	4/20/2022 8:12 AM
14	Grand Lake, the summers, not a ton of people	4/20/2022 8:02 AM
15	Nature	4/20/2022 7:56 AM
16	The amazing lakes and recreational areas for families to visit and enjoy the great outdoors.	4/19/2022 9:42 PM
17	PEACEFUL, BEAUTY OF AREA,, NOT OVERLY CROWDED	4/19/2022 9:13 PM
18	Natural beauty, not overcrowded and busy	4/19/2022 8:20 PM
19	Relative slow pace of life yet ripe with growth opportunity	4/19/2022 8:15 PM
20	privacy and my wooded lots around me, small town feel, close community	4/19/2022 8:06 PM
21	Quiet, small town living with a beautiful setting. I don't want the trappings of large populations, I lived there all my life	4/19/2022 7:46 PM
22	All of the natural areas. The peace and quiet. The friendly residents.	4/19/2022 7:30 PM
23	It's not crowded but still close enough to resources in Alpena or Gaylord. It also has a lot of untouched natural beauty	4/19/2022 7:01 PM
24	The View and prayers of ORV trail addition to help businesses grow and gain access to many areas like alpena via snowmobile or ATV over 50in	4/19/2022 6:46 PM
25	Nature, quiet, amenities, history	4/19/2022 6:46 PM
26	Clean air. Peace and quiet. Wildlife. Great Lakes History.	4/19/2022 6:41 PM
27	Not too busy. Good hiking and biking, Friendly people	4/19/2022 6:14 PM

16/57

28	People, nature, rural areas	4/19/2022 6:11 PM
29	Rural, low population, relatively low cost	4/19/2022 6:10 PM
30	Friendly people, less crime, beautiful surroundings, and it's home.	4/19/2022 5:50 PM
31	No hustle and bustle. A place to come and relax!	4/19/2022 5:45 PM
32	Beautiful lakes, parks and trails. Could use some more restaurants missing the Portage in Presque Isle Harbor	4/19/2022 5:43 PM
33	The water, land	4/19/2022 5:37 PM
34	It's home. Peaceful, Beautiful, love all 4 seasons, clear clean lakes, sunrises & sunsets, far but not to far from night life (baseball, football, concerts).	4/19/2022 5:37 PM
35	Family	4/19/2022 5:35 PM
36	#1: remote location and lack of development #2: nature #3: history	4/19/2022 5:34 PM
37	secluded, very beautiful, great things to do	4/19/2022 5:31 PM
38	Less people too many people came during covid	4/19/2022 5:30 PM
39	lake Huron and the rural area	4/19/2022 5:28 PM

Q11 If you are a resident of the Village of Posen, what makes Posen a great place to live, own property, or visit?

Answered: 5 Skipped: 55

#	RESPONSES	DATE
1	It's not a great place. Town is full of hateful people.	4/22/2022 11:33 AM
2	N/A	4/21/2022 10:28 AM
3	N/A	4/20/2022 11:20 AM
4	n/a	4/19/2022 8:06 PM
5	I'm not	4/19/2022 6:46 PM

Q12 What are some problems you feel need to be addressed in Presque Isle County

Answered: 43 Skipped: 17

#	RESPONSES	DATE
1	Cell signals in piha internet/fiber	5/1/2022 8:32 PM
2	We need more bike and walking paths	4/24/2022 10:46 AM
3	Presque Isle Harbor should be operated by an entity that cares about attracting boaters. It needs a restaurant and the DNR is not the appropriate landlord	4/23/2022 9:15 AM
4	Wifi internet needs to be updated. Unlike Cherry Capital getting our hopes up and not following through with it.	4/22/2022 12:19 PM
5	Obnoxious people. Trash dumping. Trespassing. Too much building up.	4/22/2022 11:33 AM
6	roads and recycling	4/21/2022 10:59 PM
7	More recreational/entertainment options, another golf course, reliable businesses with reliable hours, events to showcase current businesses and natural attractions	4/21/2022 10:46 AM
8	Stocking of Grand Lake More trails	4/21/2022 10:28 AM
9	Enforcement of County and Township building and zoning ordinances.	4/20/2022 12:43 PM
10	Roads and a more central hub.	4/20/2022 12:32 PM
11	Trash on us 23	4/20/2022 12:13 PM
12	Zoning and recycling.	4/20/2022 11:20 AM
13	Water taste, and billing	4/20/2022 11:11 AM
14	Availability to reliable, fast, cheap internet	4/20/2022 8:12 AM
15	Summer recycling is always overflowing, still Other than the lake, park, and library story time there is nothing for my kids to do. Especially in winter, unless going into Alpena	4/20/2022 8:02 AM
16	Recycling issues, apartment availability, junk in peoples yards	4/20/2022 7:56 AM
17	Lack of proper communication to those who own properties on changes occurring around them.	4/19/2022 9:42 PM
18	TAXES ARE HIGH PI HARBOR WATER CO CHARGES WHAT THEY WANT FOR WATER WE DO NOT USE	4/19/2022 9:13 PM
19	Roads, job growth/opportunities to support young families, quality education options for kids, high speed internet	4/19/2022 8:20 PM
20	More housing and speed limit enforcement	4/19/2022 8:15 PM
21	Stop cutting trees down and widening the roads so much. Keep the natural beauty. Our area stands out because it hasn't been commercialized. That's what makes it so special here.	4/19/2022 8:11 PM
22	638 Road work, recycling pickup service	4/19/2022 8:06 PM
23	Snow plowing in the Grand Lake area. Over cutting of roadside trees, takes away from the natural beauty. Access to trails for ORVs.	4/19/2022 7:54 PM
24	Short term rentals, development issues that impact our lifestyle.	4/19/2022 7:46 PM
25	Broadband/fiber internet in ALL of Presque Isle Township.	4/19/2022 7:30 PM
26	Ensuring clean water	4/19/2022 7:01 PM
27	Crooked politicians clear as day, writing on the wall yet it continues on	4/19/2022 6:46 PM

19/57

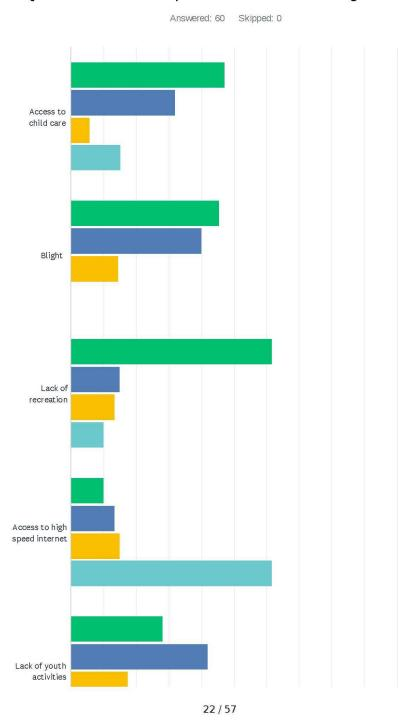
28	Improper handling as an association	4/19/2022 6:46 PM
29	Speed limits in small communities. Leash law enforcement.	4/19/2022 6:41 PM
30	More shopping	4/19/2022 6:14 PM
31	Maybe some camping areas in Thompson harbor state park. Keep Presque Isle township from being developed with condos	4/19/2022 6:11 PM
32	We need more snowmobile trails, and more areas open to snowmobile use. ORV trails may be a possibility as well.	4/19/2022 6:10 PM
33	Lack of rental housing. Lack of full-time jobs.	4/19/2022 5:50 PM
34	Internet services and better cell phone service in Presque Isle Association.	4/19/2022 5:45 PM
35	Restaurants on the "off season " as well as the closing of The Portage Restaurant on Presque Isle Harbor. Government and DNR Control and cost issues. Can this be helped somehow?	4/19/2022 5:43 PM
36	Night life activities, more restaurants	4/19/2022 5:37 PM
37	Missing modern infrastructure such as natural gas and high speed internet	4/19/2022 5:36 PM
38	Traffic	4/19/2022 5:35 PM
39	I am concerned about piecemeal decisions being made in relation to development.	4/19/2022 5:34 PM
40	we need less restrictions on orv trails, need to keep drama down in the development	4/19/2022 5:31 PM
41	Dogs, trespassing. Litter on beaches. Noisy in summer	4/19/2022 5:30 PM
42	transparency at the township level	4/19/2022 5:28 PM
43	Housinggood paying jobs, activities for teens, access to medical care.	4/19/2022 5:09 PM

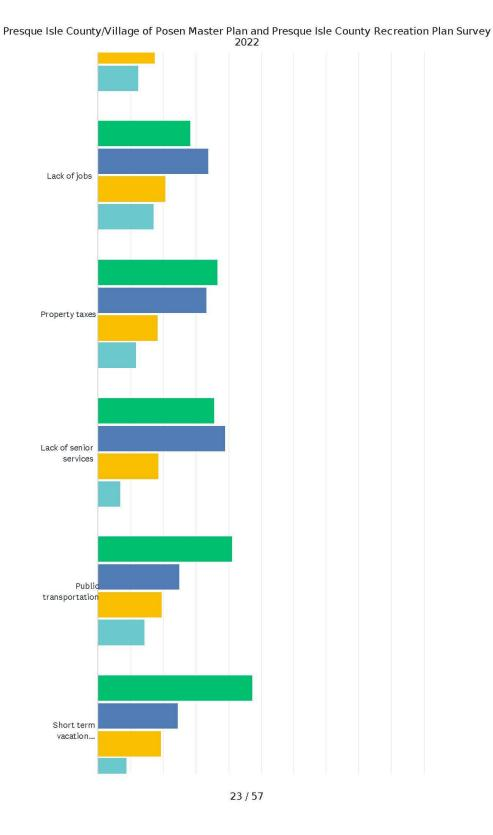
Q13 If you are a resident of the Village of Posen, what are some problems you feel need to be addressed in Posen?

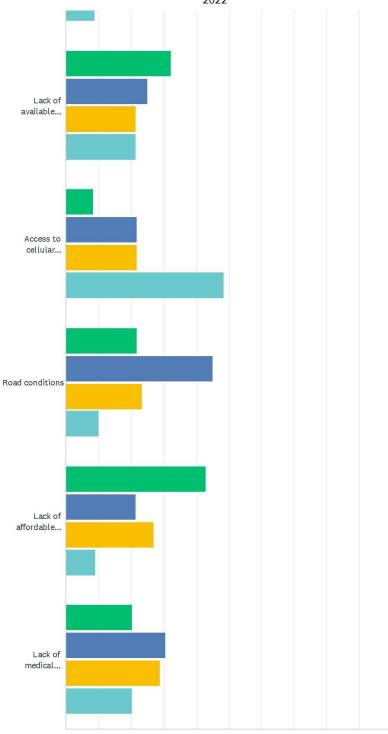
Answered: 4 Skipped: 56

#	RESPONSES	DATE
1	N/A	4/22/2022 11:33 AM
2	N/A	4/20/2022 11:20 AM
3	n/a	4/19/2022 8:06 PM
4	Not a resident	4/19/2022 6:46 PM

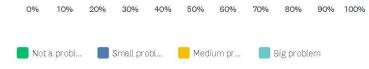
Q14 How much of a problem are the following issues?







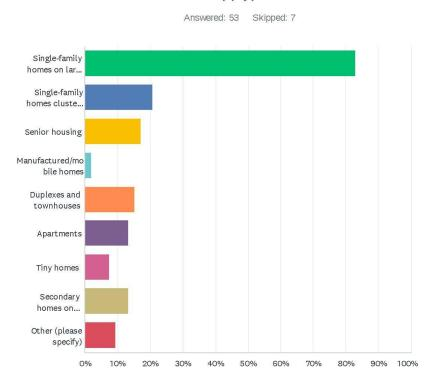
24 / 57



	NOT A PROBLEM	SMALL PROBLEM	MEDIUM PROBLEM	BIG PROBLEM	TOTAL
Access to child care	47.17% 25	32.08% 17	5.66% 3	15.09% 8	53
Blight	45.45% 25	40.00% 22	14.55% 8	0.00%	55
Lack of recreation	61.67% 37	15.00% 9	13.33% 8	10.00%	60
Access to high speed internet	10.00% 6	13.33% 8	15.00% 9	61.67% 37	60
Lack of youth activities	28.07% 16	42.11% 24	17.54% 10	12.28% 7	57
Lack of jobs	28.30% 15	33.96% 18	20.75% 11	16.98% 9	53
Property taxes	36.67% 22	33.33% 20	18.33% 11	11.67% 7	60
Lack of senior services	35.59% 21	38.98% 23	18.64% 11	6.78%	59
Public transportation	41.07% 23	25.00% 14	19.64% 11	14.29%	56
Short term vacation rentals (i.e. VRBO, Air B & B, etc.)	47.37% 27	24.56% 14	19.30% 11	8.77% 5	57
Lack of available housing	32.14% 18	25.00% 14	21.43% 12	21.43% 12	56
Access to cellular service	8.33% 5	21.67% 13	21.67% 13	48.33% 29	60
Road conditions	21.67% 13	45.00% 27	23.33% 14	10.00%	60
Lack of affordable housing	42.86% 24	21.43% 12	26.79% 15	8.93% 5	56
Lack of medical services	20.34%	30.51% 18	28.81% 17	20.34%	59

#	OTHER (PLEASE SPECIFY)	DATE
1	would prefer to minimalize these types of properties or charge more taxes to those who do this	4/22/2022 11:33 AM
2	Rental properties should be limited so local housing not impacted by destruction of non residents	4/19/2022 7:01 PM
3	Don't want them	4/19/2022 6:46 PM
4	Not needed	4/19/2022 6:46 PM
5	We don't want them here! And if they are heretax the heck out of these places!	4/19/2022 5:09 PM

Q15 What kind of residential growth would you like to see? (check all that apply)



ANSWE	ER CHOICES	RESPONSES	
Single-f	amily homes on large residential lots	83.02%	44
Single-f	amily homes clustered together, leaving open space undeveloped	20.75%	11
Senior I	housing	16.98%	9
Manufa	ctured/mobile homes	1.89%	1
Duplex	es and townhouses	15.09%	8
Apartme	ents	13.21%	7
Tiny ho	mes	7.55%	4
Second	lary homes on property	13.21%	7
Other (p	olease specify)	9.43%	5
Total Re	espondents: 53		
#	OTHER (PLEASE SPECIFY)	DATE	

26/57

1	No growth necessary	4/23/2022 9:15 AM
2	none	4/22/2022 11:33 AM
3	The area is fine and growing slowly but steadily. No apartments of condos or senior centers. This place does not have the infrastructure for places like this and it will ruin the area.	4/19/2022 8:11 PM
4	Condos on the waterfront	4/19/2022 5:43 PM
5	No more building	4/19/2022 5:30 PM

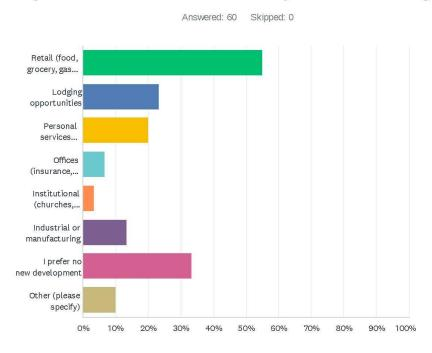
27 / 57

4/21/2022 10:59 PM

4/19/2022 7:01 PM

Presque Isle County/Village of Posen Master Plan and Presque Isle County Recreation Plan Survey 2022

Q16 What commercial services do you feel are missing?



ANSWE	RCHOICES	RESPONSES	
Retail (fo	ood, grocery, gas, etc)	55.00%	33
Lodging	opportunities	23.33%	14
Personal	services (repair shops, barber/beauty shops, etc)	20.00%	12
Offices (insurance, medical, etc)	6.67%	4
Institutio	nal (churches, adult foster care, child care, etc)	3.33%	2
Industria	or manufacturing	13.33%	8
I prefer n	o new development	33.33%	20
Other (pl	ease specify)	10.00%	6
Total Res	spondents: 60		
#	OTHER (PLEASE SPECIFY)	DATE	
1	Restaurant at the Presque Isle Harbor	4/23/2022 9:15 AM	

28 / 57

Presque Isle is a bedroom community and is close enough to Alpena and Gaylord for grocery,

2

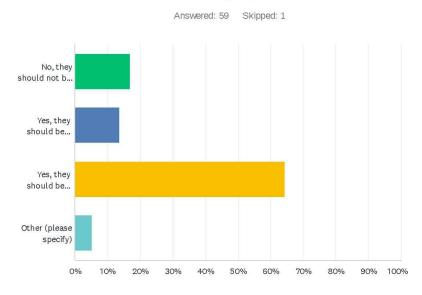
3

Recycling

gas, and other services

4	Small business spaces	4/19/2022 6:46 PM
5	Quality Restaurants	4/19/2022 5:43 PM
6	I know that's not very realistic but it's honestly how I feel	4/19/2022 5:34 PM

Q17 Do you feel that Short Term Vacation Rental Homes should be allowed in Presque Isle County? (i.e. VRBO, Air B&B, etc.)



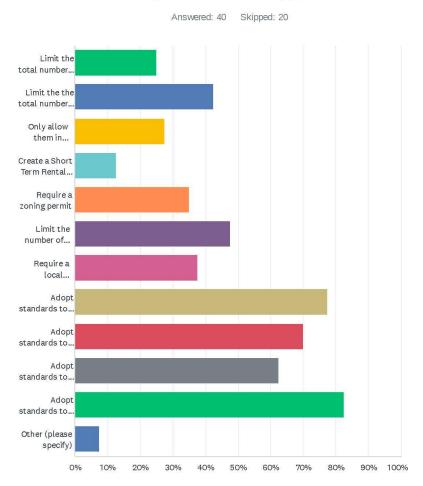
ANSWER CHOICES	RESPONSES	
No, they should not be allowed	16.95%	10
Yes, they should be allowed with NO regulation	13.56%	8
Yes, they should be allowed with regulation	64.41%	38
Other (please specify)	5.08%	3
TOTAL		59

#	OTHER (PLEASE SPECIFY)	DATE
1	Define short term? 2 weeks or more not an issue shorter is an issue	4/20/2022 12:32 PM
2	More information needed to decide	4/19/2022 8:20 PM
3	Tax them!!!	4/19/2022 5:09 PM

A-153

Presque Isle County/Village of Posen Master Plan and Presque Isle County Recreation Plan Survey 2022

Q18 If you answered the previous question that Short Term Vacation Rental Homes should be allowed WITH regulation, what type of regulation do you feel should apply?

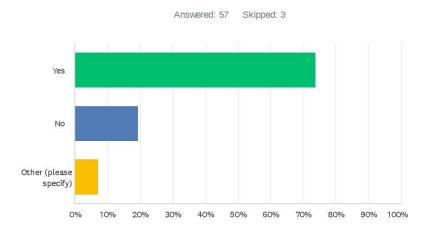


Appendix

ANSWE	R CHOICES	RESPONSE	ES
Limit the total number allowed in the county		25.00%	10
Limit the total number allowed per township		42.50%	17
Only allo	w them in specific zoning districts	27.50%	11
Create a	Short Term Rental Vacation Home overlay district and only allow them there	12.50%	5
Require	a zoning permit	35.00%	14
Limit the	number of guests at each Short Term Vacation Rental Home	47.50%	19
Require	a local management agent to be available	37.50%	15
Adopt st	andards to regulate noise	77.50%	31
Adopt st	andards to regulate trespassing problems	70.00%	28
Adopt standards to regulate parking issues		62.50%	25
Adopt st	andards to regulate trash issues	82.50%	33
Other (p	ease specify)	7.50%	3
Total Re	spondents: 40		
#	OTHER (PLEASE SPECIFY)	DATE	
1	None	4/21/2022 10:28	AM
2	Not a good idea	4/19/2022 6:46 F	PM
3	Regulation but if townships can't enforce what would be the point. Make these business owners pay for the mad cash they are making!	4/19/2022 5:09 F	PM

32 / 57

Q19 Are you satisfied with road/bridge maintenance, road construction, and road conditions in the County?



ANSWER CHOICES	RESPONSES	
Yes	73.68%	42
No	19.30%	11
Other (please specify)	7.02%	4
TOTAL		57

4/20/2022 12:32 PM
4/20/2022 12.32 PM
Rd 4/20/2022 8:02 AM
4/19/2022 7:01 PM
4/19/2022 5:37 PM

Q20 Are there road segments you'd like to see improved? Please list:

Answered: 20 Skipped: 40

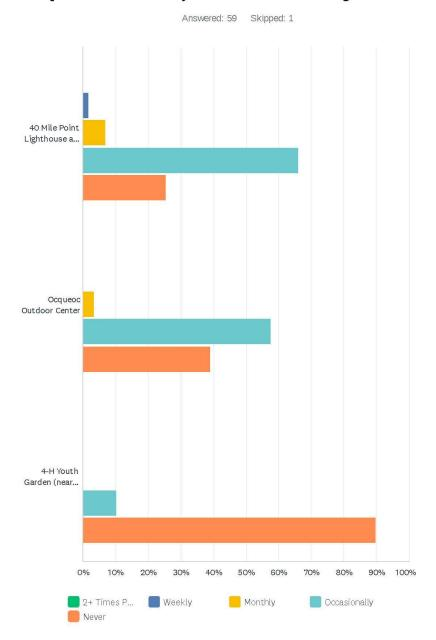
ANSWE	R CHOICES	RESPONSES		
1		100.00%		20
2		50.00%		10
3		10.00%		2
4		5.00%		1
5		0.00%		0
6		0.00%		0
#	1		DATE	
1	S 6th street, Rogers City		4/25/2022 11:21 AM	
2	638 over the Little Trout river		4/24/2022 10:46 AM	
3	Kauffman rd behind lake esau needs better winter plowin	g	4/21/2022 10:59 PM	
4	Lake street		4/20/2022 12:32 PM	
5	E grand lake road		4/20/2022 12:13 PM	
6	Children at play signs posted at 9495 E Grand Lk. They to be posted before a child's life is taken.	fly down this whole road and it needs	4/20/2022 11:20 AM	
7	E-638 from substation to E Grnad Lake Rd		4/20/2022 8:02 AM	
8	Highland Pines Rd		4/20/2022 7:56 AM	
9	HWY 638 AT Grand Lake Rd		4/19/2022 9:13 PM	
10	638		4/19/2022 8:06 PM	
11	638 between grand lake road and highland		4/19/2022 7:49 PM	
12	Finish the rest of 638 in Presque Isle Township		4/19/2022 7:30 PM	
13	638		4/19/2022 6:16 PM	
14	Snow plowing everywhere		4/19/2022 6:10 PM	
15	Grand Lake Rd needs some attention		4/19/2022 5:43 PM	
16	I don't like how the county cuts the wildflowers on the rul	ral roads	4/19/2022 5:34 PM	
17	lake street		4/19/2022 5:31 PM	
18	638		4/19/2022 5:30 PM	
19	638		4/19/2022 5:28 PM	
20	Presque aisle Harbor Roads are getting really bad.		4/19/2022 5:09 PM	
#	2		DATE	
1	PI township roads need improvement. 638 and grand lake	e rd	4/21/2022 10:59 PM	
2	Old State Rd.		4/20/2022 11:20 AM	
3	McCreery Dr.		4/20/2022 7:56 AM	

34 / 57

4	Grand Lake Hwy (especially near St Casimir Church)	4/19/2022 7:30 PM
5	Grand Lake rd	4/19/2022 6:16 PM
6	Roads in Presque Isle Township	4/19/2022 6:10 PM
7	I don't like the rural roads being widened	4/19/2022 5:34 PM
8	garner street	4/19/2022 5:31 PM
9	E Grand Lake	4/19/2022 5:30 PM
10	A section of Grand Lake Rd. Was chipped coated last yearit's worse now than before it was chipped sealed.	4/19/2022 5:09 PM
#	3	DATE
1	638	4/20/2022 11:20 AM
2	A bike bloats south similar to the bike path that runs north to 40 mile lighthouse.	4/19/2022 5:09 PM
#	4	DATE
1	Bike path from RC to 638 E. Would be amazing!	4/19/2022 5:09 PM
#	5	DATE
	There are no responses.	
#	6	DATE
	There are no responses.	

35 / 57

Q21 How often do you utilize the following facilities?

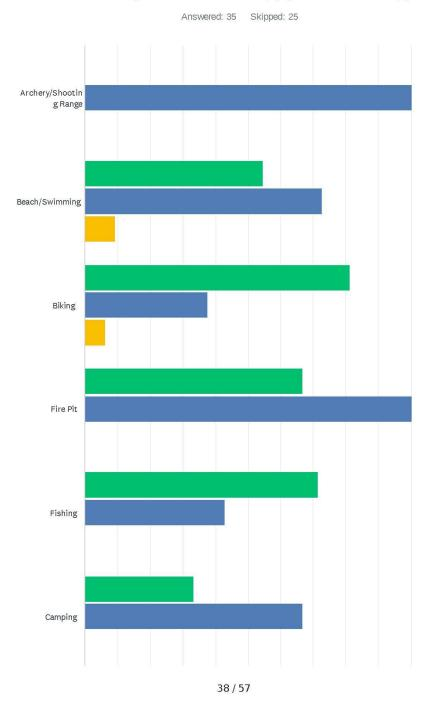


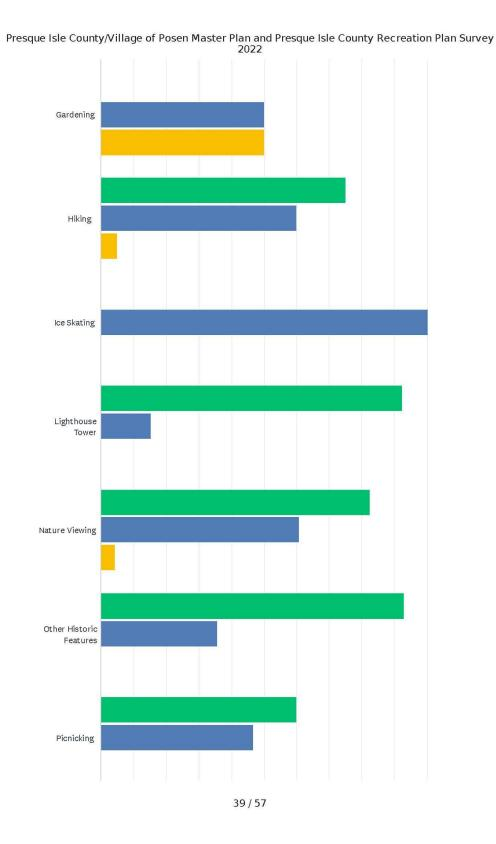
36 / 57

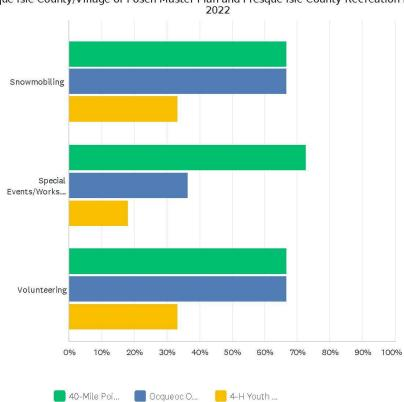
	2+ TIMES PER WEEK	WEEKLY	MONTHLY	OCCASIONALLY	NEVER	TOTAL
40 Mile Point Lighthouse and Glawe School	0.00% 0	1.69% 1	6.78% 4	66.10% 39	25.42% 15	59
Ocqueoc Outdoor Center	0.00%	0.00%	3.39% 2	57.63% 34	38.98% 23	59
4-H Youth Garden (near Presque Isle County Bldg)	0.00%	0.00%	0.00%	10.17%	89.83% 53	59

37 / 57

Q22 What activities do you participate in at the following recreational facilities? (Not all activities apply to each facility)







Presque Isle County/Village of Posen Master Plan and Presque Isle County Recreation Plan Survey 2022

Archery/Shooting Range 0.00% 0 100.00% 2 Beach/Swimming 54.55% 6 72.73% 8	0.00% 0 9.09% 1	2
TO A CONTROL OF THE PROPERTY O		
	1	11
Biking 81.25% 37.50% 13 6	6.25% 1	16
Fire Pit 66.67% 100.00% 2 3	0.00% 0	3
Fishing 71.43% 42.86% 5 3	0.00%	7
Camping 33.33% 66.67% 1 2	0.00%	3
Gardening 0.00% 50.00% 0 1	50.00%	2
Hiking 75.00% 60.00% 15 12	5.00% 1	20
Ice Skating 0.00% 100.00% 0 1	0.00%	1
Lighthouse Tower 92.31% 15.38% 12 2	0.00%	13
Nature Viewing 82.61% 60.87% 19 14	4.35% 1	23
Other Historic 92.86% 35.71% Features 13 5	0.00%	14
Picnicking 60.00% 46.67% 9 7	0.00%	15
Snowmobiling 66.67% 66.67% 2 2	33.33% 1	3
Special 72.73% 36.36% Events/Workshops 8 4	18.18%	11
Volunteering 66.67% 66.67% 2 2	33.33%	3

#	OTHER (PLEASE SPECIFY)	DATE
1	New Presque Isle Lighthouse, PIHA Clubhouse.	4/22/2022 12:21 PM
2	Presque Isle lighthouse Thompson state park belle bay grand lake lake esau Presque Isle harbor trails	4/20/2022 8:19 AM
3	I was not aware of these facilities until this survey, but would like to do ALL these things.	4/19/2022 7:03 PM

41/57

Q23 What improvements do you feel are needed at the 40-Mile Point Lighthouse/Glawe School?

Answered: 9 Skipped: 51

#	RESPONSES	DATE
1	More parking	4/21/2022 10:48 AM
2	None	4/20/2022 12:45 PM
3	Never go there so I don't know	4/20/2022 11:22 AM
4	Walking trails with shafe	4/20/2022 8:20 AM
5	Protecting the eroding hillside in front of the lighthouse.	4/19/2022 9:45 PM
6	No clue	4/19/2022 6:48 PM
7	Lovely place to visit!	4/19/2022 5:50 PM
8	orv trails	4/19/2022 5:33 PM
9	It's fine	4/19/2022 5:32 PM

Q24 What improvements do you feel are needed at the Ocqueoc Outdoor Center?

Answered: 9 Skipped: 51

#	RESPONSES	DATE
1	More advertising to the community	4/20/2022 12:17 PM
2	Spray for Poison Ivy and clear trails more.	4/20/2022 11:22 AM
3	Signage	4/20/2022 8:20 AM
4	I've never been.	4/19/2022 9:45 PM
5	No clue	4/19/2022 6:48 PM
6	Advertising on 68 displayed	4/19/2022 5:50 PM
7	Never been there.	4/19/2022 5:50 PM
8	orv trails	4/19/2022 5:33 PM
9	It's fine	4/19/2022 5:32 PM

Q25 What improvements do you feel are needed at the 4-H Youth Garden?

Answered: 8 Skipped: 52

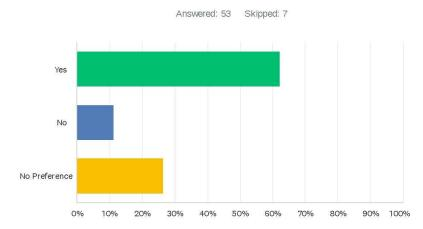
#	RESPONSES	DATE
1	More advertising to the community	4/20/2022 12:17 PM
2	More is better.	4/20/2022 11:22 AM
3	Did not know of this	4/20/2022 7:58 AM
4	I've never been.	4/19/2022 9:45 PM
5	No clue	4/19/2022 6:48 PM
6	Looking forward to seeing this, never knew of it.	4/19/2022 5:50 PM
7	Never seen it.	4/19/2022 5:50 PM
8	orv trails	4/19/2022 5:33 PM

Q26 What recreational opportunities are missing in the County?

Answered: 19 Skipped: 41

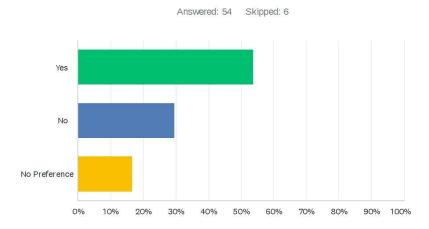
#	RESPONSES	DATE
1	A Public Shooting Range	4/24/2022 10:48 AM
2	Cross country ski	4/21/2022 11:01 PM
3	More events	4/21/2022 10:48 AM
4	Make a small parking lot and add better access to kayak the Grand Lake outlet. More hiking and 4 wheeler trails	4/21/2022 10:31 AM
5	Rentals	4/20/2022 12:17 PM
6	Four wheeling trails	4/20/2022 11:22 AM
7	Snowmobile trail to connect Presque Isle to the main trails	4/20/2022 9:54 AM
8	Hiking, snow shoeing, bike trails on southern end, family friendly kids activities	4/20/2022 8:20 AM
9	Childrens activities. Especially indoor for during winter	4/20/2022 8:03 AM
10	Connected snowmobile trails, biking trails	4/20/2022 7:58 AM
11	There are so many available that it keeps us busy.	4/19/2022 9:45 PM
12	Access to trails from the Grand Lake area.	4/19/2022 7:59 PM
13	Snow mobile trails	4/19/2022 7:43 PM
14	Orv trails over 50 inch	4/19/2022 6:48 PM
15	Snowmobile & ORV trails, open new areas to snowmobile trails and use, such as Thompson's harbor in specific areas	4/19/2022 6:13 PM
16	Photography workshops, dark sky viewing spots	4/19/2022 5:50 PM
17	Equipment rentals	4/19/2022 5:35 PM
18	orv trails	4/19/2022 5:33 PM
19	Trail systems to connect Presque Isle Township to the rest of the County for ATV, snowmobiles, biking etc.	4/19/2022 5:12 PM

Q27 Do you think that the non-motorized trail network and trail amenities should be expanded and promoted more in Presque Isle County?



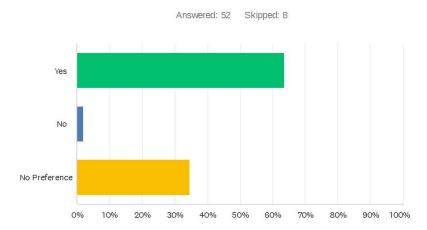
ANSWER CHOICES	RESPONSES	
Yes	62.26%	33
No	11.32%	6
No Preference	26.42%	14
TOTAL		53

Q28 Do you think that the motorized trail network and trail amenities should be expanded and promoted more in Presque Isle County?



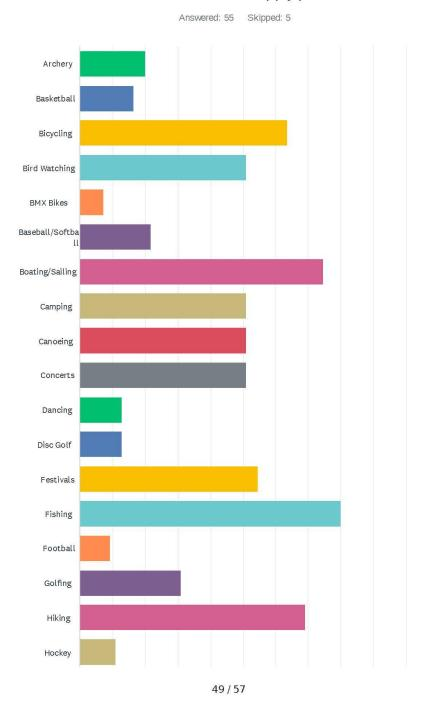
ANSWER CHOICES	RESPONSES	
Yes	53.70%	29
No	29.63%	16
No Preference	16.67%	9
TOTAL		54

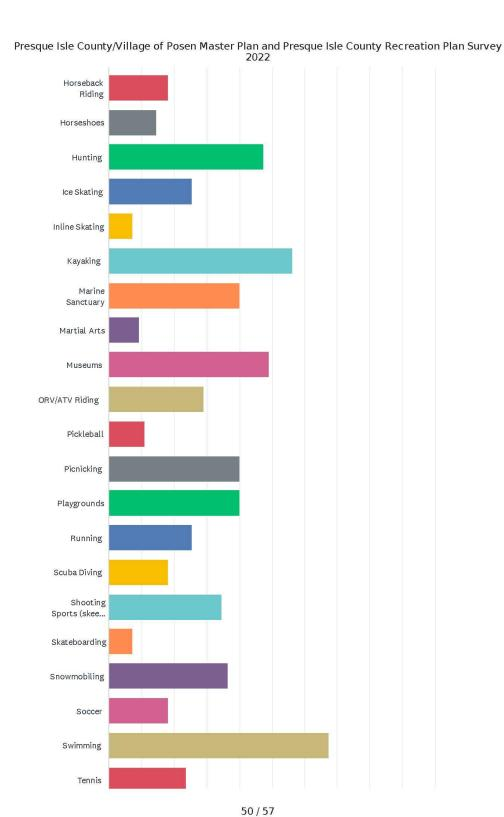
Q29 Would you support the development of a new public park in Ocqueoc Township to showcase the Karst topography and area where the Ocqueoc River goes underground?

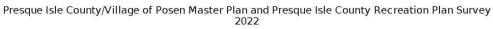


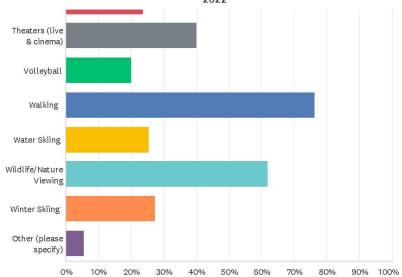
ANSWER CHOICES	RESPONSES	
Yes	63.46%	33
No	1.92%	1
No Preference	34.62%	18
TOTAL		52

Q30 What recreational activities do you and/or your family enjoy? (Please check all that apply.)









51/57

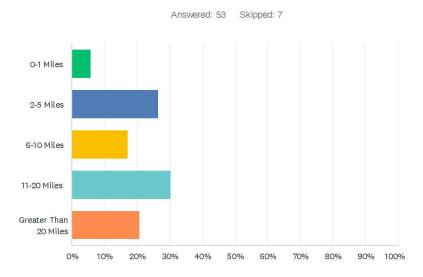
Presque Isle County/Village of Posen Master Plan and Presque Isle County Recreation Plan Survey 2022

ANSWER CHOICES	RESPONSES	
Archery	20.00%	11
Basketball	16.36%	9
Bicycling	63.64%	35
Bird Watching	50.91%	28
BMX Bikes	7.27%	4
Baseball/Softball	21.82%	12
Boating/Sailing	74.55%	41
Camping	50.91%	28
Canoeing	50.91%	28
Concerts	50.91%	28
Dancing	12.73%	7
Disc Golf	12.73%	7
Festivals	54.55%	30
Fishing	80.00%	44
Football	9.09%	5
Golfing	30.91%	17
Hiking	69.09%	38
Hockey	10.91%	6
Horseback Riding	18.18%	10
Horseshoes	14.55%	8
Hunting	47.27%	26
Ice Skating	25.45%	14
Inline Skating	7.27%	4
Kayaking	56,36%	31
Marine Sanctuary	40.00%	22
Martial Arts	9.09%	5
Museums	49.09%	27
ORV/ATV Riding	29.09%	16
Pickleball	10.91%	6
Picnicking	40.00%	22
Playgrounds	40.00%	22
Running	25.45%	14

Scuba Diving	18.18%	10
Shooting Sports (skeet, targets)	34.55%	19
Skateboarding	7.27%	4
Snowmobiling	36.36%	20
Soccer	18.18%	10
Swimming	67.27%	37
Tennis	23.64%	13
Theaters (live & cinema)	40.00%	22
Volleyball	20.00%	11
Walking	76.36%	42
Water Skiing	25.45%	14
Wildlife/Nature Viewing	61.82%	34
Winter Skiing	27.27%	15
Other (please specify)	5.45%	3
Total Respondents: 55		

#	OTHER (PLEASE SPECIFY)	DATE
1	Snowshoeing	4/20/2022 8:24 AM
2	bowling	4/19/2022 9:20 PM
3	With roads being resurfacedactivities like in-line skating are eliminated because it's too rough to skate on. Sad.	4/19/2022 5:14 PM

Q31 How far do you typically travel to use recreational facilities in Presque Isle County?



ANSWER CHOICES	RESPONSES	
0-1 Miles	5.66%	3
2-5 Miles	26.42%	14
6-10 Miles	16.98%	9
11-20 Miles	30.19%	16
Greater Than 20 Miles	20.75%	11
TOTAL		53

Q32 What other recreational facilities (State-owned, local government, schools, or privately owned) do you or your family utilize in Presque Isle County?

Answered: 23 Skipped: 37

#	RESPONSES	DATE
1	Parks and playgrounds	4/25/2022 11:23 AM
2	PIHA clubhouse just worried if maintenance isn't up to code. Pool is moldy cracking needs work .	4/22/2022 12:28 PM
3	Presque Isle Harbor Association amenities and Hoeft State Park	4/21/2022 10:50 AM
4	Shooting range, photography	4/20/2022 12:48 PM
5	Bedder, lighthouse parks	4/20/2022 12:35 PM
6	Presque Isle New and Old Lighthouses, Presque Isle Harbor, and Presque Isle Harbor Association clubhouse, beach houses, and Crystal point.	4/20/2022 11:24 AM
7	Pi lighthouse, Thompson harbor and state park, grand lake, belle bay, to kport	4/20/2022 8:24 AM
8	Presque Isle Harbor Association Club House and trails; Presque Isle Lighthouse Parks; Besser Bell; Old State Road Sand Dunes; Outlet Fishing; Rockport;	4/19/2022 9:50 PM
9	piha clubhouse	4/19/2022 9:20 PM
10	State park, boat ramps, beaches	4/19/2022 8:24 PM
11	Old and new Presque Isle light	4/19/2022 8:16 PM
12	Presque Isle Harbor Association facilities	4/19/2022 7:45 PM
13	Presque Isle Harbor, Thompson's Harbor State Park, Rockport State Park, Hoeft State Park, PIHA amenities, Herman Vogler Conservation Area, UAW Black Lake Center	4/19/2022 7:39 PM
14	Light house	4/19/2022 6:50 PM
15	Thompson Harbor State park.	4/19/2022 6:45 PM
16	Snowmobile trails, parks, beaches	4/19/2022 6:15 PM
17	Grandkids come to visit in the summer so more activities then parks, lakes, lighthouse and museums	4/19/2022 5:54 PM
18	Presque Isle Lighthouse, Thompson Harbor, Vogler park, Seagull Point and Quarter Mile.	4/19/2022 5:52 PM
19	Presque Isle Harbor Association amenities	4/19/2022 5:48 PM
20	PIHA	4/19/2022 5:45 PM
21	concerts in the parks, boat racing at the fireside, 4th of july fireworks	4/19/2022 5:38 PM
22	Thompson Harbor	4/19/2022 5:31 PM
23	Hoeft State Park	4/19/2022 5:14 PM

Q33 What recreational activities do you leave Presque Isle County for?

Answered: 22 Skipped: 38

#	RESPONSES	DATE
1	Shopping	4/25/2022 11:23 AM
2	Shopping	4/22/2022 12:28 PM
3	Golf, fishing, snowmobiling	4/21/2022 10:50 AM
4	Downhill and XC-skiing, sailing, hiking	4/20/2022 12:48 PM
5	Four wheeling and snowmobiling	4/20/2022 11:24 AM
6	Snowmobiling and ATV riding	4/20/2022 9:55 AM
7	Camping	4/20/2022 8:24 AM
8	Everything not on a lake. Soccer, swim lessons, school, hockey, downhill skiing, snowboarding, river tubing	4/20/2022 8:05 AM
9	None when we are up for the summer everything we want to do is there.	4/19/2022 9:50 PM
10	casinos	4/19/2022 9:20 PM
11	Shopping, dining out	4/19/2022 8:24 PM
12	Downhill skiing	4/19/2022 7:45 PM
13	Camping	4/19/2022 7:39 PM
14	ORV TRAILS TO RIDE EITH OUR FAMILY. TRAVELING TO ROSCOMMON OR ST HELEN UNFORTUNATELY	4/19/2022 6:50 PM
15	Movies, dinner, music, festivals,	4/19/2022 6:50 PM
16	Snowmobiling, beaches, movies, concerts	4/19/2022 6:15 PM
17	Detroit Tigers Baseball, etc	4/19/2022 5:54 PM
18	Concerts, art shows, festivals.	4/19/2022 5:52 PM
19	Shopping!	4/19/2022 5:48 PM
20	Shopping	4/19/2022 5:45 PM
21	orv trails in the u.p., camping in state parks, concerts	4/19/2022 5:38 PM
22	Movies, shopping-retail, chain restaurants such as Olive Garden	4/19/2022 5:14 PM

Q34 Please use this space to make any additional comments to help plan for the future of Presque Isle County and the Village of Posen:

Answered: 9 Skipped: 51

#	RESPONSES	DATE
1	The Presque Isle Harbor needs a restsurant to attract boaters and for local residents. The building that is vacant should be torn down and the lot sold to a private individual or the township	4/23/2022 9:22 AM
2	Maybe a grocery store on 23 by dollar general. We have to drive to Roger City or Alpena. Gas prices are making things hard.	4/22/2022 12:31 PM
3	Gym	4/21/2022 11:02 PM
4	I am hoping that in years to come the place my family has called paradise for six generations already remains just as beautiful as it is today. I hope the amount of development planned is purposeful and does not continue to destroy natural areas where their could be species of nature that could become extinct. I also hope that the desire is not to make the area a tourist trap full of crazy shops and more accommodations like I feel some are trying to make it become right now. The beauty of the area is in the nature and peaceful setting where one can get away from the hustle of everyday life and breathe fresh air. I hope that remains for my kids to enjoy for many years to come and for many more generations of our family to come as well.	4/19/2022 9:56 PM
5	There is a COMPLETE lack of speed limit enforcement on the east side of grand Lake. Locals, non residents, and lafarge employees disregard speed limits on east grand lake Rd. Living on a 35mph curve I have repeatedly had people pass me because they can't stop when I pull out. It's 35mph on a blind curve for a reason. I have a small child and in a year and a half I've seen one or two county police cars. They could sit in my driveway and write tickets all day.	4/19/2022 8:21 PM
6	Limit Multifamily homes in Presque Isle Township. No apartment buildings or condos on the lakes.	4/19/2022 7:40 PM
7	Orv over 50in and snowmobile access to woodys or near presque isle development PLEASE	4/19/2022 6:50 PM
8	More publicly owned property needs to be opened up to motorized trail usage instead of closed off from it, especially snowmobile use. Snowmobiles ride on snow and don't disturb the ground or living organisms on the ground. Presque Isle county has many areas that should be opened up to snowmobile use so more people can enjoy the beauty of these areas without disturbing them.	4/19/2022 6:18 PM
9	utilize the power lines and thompson harbor for onv and snowmobile trails	4/19/2022 5:42 PM