# Regional Tourism

# HERITAGE ROUTE

# NEMCOG

Northeast Michigan Council of Governments

# Pure Michigan Byways

A collection of corridors having one or more of the following unique qualities:

> Cultural Historic Archaeological Natural

Recreational

Scenic








....rebranded Pure Michigan Byways in 2014

....Administered by MDOT

....Staffed by the Regional Planning Agencies



# Recreational Routes

- 1 US 23 Heritage Route 200 miles from Standish to Mackinaw City
- M-35 Hidden Coast Highway
  64 miles between Gladstone and Menominee.
- M-1: Woodward Ave
  27 miles through Detroit Metro Area
  All American Road & National Scenic Byway
- M-15: Pathway to Family Fun 85 miles from Clarkston to Bay City
- M-179 Chief Noonday Trail
  19 Miles (located south of Grand Rapids)
- 6 1-69 80 miles from Indiana border to Battle Creek area
- River Road National Scenic Byway 20 miles along the Au Sable River



# Scenic Routes

M-119 Tunnel of Trees
13 miles Harbor Springs to Cross Village

M-22/M-204/M-109 Leelanau Scenic Heritage Route

64 miles around the Leelanau Peninsula

M-37: Old Mission Peninsula Scenic Heritage Route

18 miles from Traverse City to the tip of the Old Mission Peninsula.

US 41 Copper Country Trail
47 miles from Houghton to Copper Harbor

M-123 Tahquamenon Scenic Heritage Route 62 miles loop through Paradise to Newberry




# Historic Routes



- 2 M-125: Monroe Historic Route 7 miles within City of Monroe
- M-25: Bay City Historic Route
  2 Miles in Bay City
- 1-94 Business Route: Marshall's Territorial Road
- US 2: Iron County Heritage Trail
  16 miles from Iron River to Crystal Falls

# Road Signage

# Old Signs



# New Signs



Nope, the example shown is not our Byway!

# US 23 Heritage Route designation







# Welcome to Heritage 23

200 Miles of Linear Corridor 366 Miles of Coastline 6 Counties

45 Municipalities

3,703 Square Miles of County-Wide Area

6,274 miles of Rivers & Streams

113,582 acres of Inland Lakes

753,000 Acres of Public Land

4,300 Square Miles of National Marine Sanctuary

200+ Shipwrecks

(Yellow dots = assets mapped)









Water Trails:
Huron Blueways
Inland Waterway
Thunder Bay River
Au Sable River





# Land Trails: Miles of hiking, biking, skiing, ORV, horse, and snowmobile trails.



# Land & Wildlife

# Rockport Recreation Area



Parks & Campgrounds

# Air

# From Sunrise to Dark Skies...







# PARTNERSHIPS

### Partners....

Cheboygan County Community Development Office

Cheboygan County Commissioners

MSU Extension

Mackinaw City Chamber of Commerce

Mackinaw Area Historical Society

Cheboygan Historical Museum

PH Hoeft State Park

Presque Isle Co Hist. Museum

Presque Isle Co Dev Commission

40-Mile Point Light

Mackinaw City
Rogers City Area Chamber of Commerce

Presque Isle County Library

City of Rogers City

Thunder Bay National Marine Sanctuary

Alcona County Historical Society

Great Lakes Lighthouse Keepers Association

City of Alpena

Alpena Township Sanborn Township

Senator Moolenaar's Office

Alpena County Commissioner's

Alpena CVB

Alpena DDA

Target Alpena

Alpena County Library

Alpena Township

Alcona County Road Commission

Friends of Rockport

Michigan Arts & Culture Northeast

Friends of Negwegon

Sunrise Side Wine & Hops Trail

Bicycling Advocates

Alcona County Commissioners

City of Harrisville

Sunrise Coastal Coalition

Oscoda/AuSable Chamber

Alabaster Township

losco County Road Commission

Tawas City

Michigan Sunrise Tours

Oscoda Township City of East Tawas

Tawas Area Chamber

Oscoda Wurtsmith Airport

City of AuGres

**losco County Commissioners** 

Hale Area Association

Oscoda DDA

Oscoda CVB

AuSable Township

Michigan Sea Grant

Whitney Township

Baldwin Township

Standish Depot

Saginaw-Chippewa Indian Tribe

Modern Craft Winery

Arenac County Commissioners

Michigan DNR

**US Forest Service** 

River Road Scenic Byway


Besser Museum for Northeast MI

# Management Council

- Rep from each municipality
- CVB/Chamber reps
- MDOT
- MDNR
- US Forest Service/River Road Byway
- Thunder Bay National Marine Sanctuary
- Sunrise Coastal Coalition
- Saginaw-Chippewa Indian Tribe
- Michigan Sea Grant
- Museum reps
- Private tourism reps

# Management Plan

# US 23 Heritage Route





### Location

- 1-1 Location
- 1-2 Jurisdictional Boundaries
- 1-3 Corridor Management Boundaries
- 1-3 Major Roads



### Byway Committees

- 2-1 US 23 Management Council
- 2-3 County Heritage Route Teams



### Inventory & Assessment

- 3-1 Corridor Inventory
- 3-2 Land Uses
- 3-10 Traffic & Safety Analysis
- 3-13 Intrinsic Quality Summary 3-19 Cheboygan County Inventory
- 3-49 Alcona County Inventory 3-57 Io sco County Inventory 3-65 Arenac County Inventory

3-29 Presque Isle County Inventory

3-40 Alpena County Inventory



### Public Outreach & Engagement

- 4-1 History of the Planning Process
- 4-3 General Public Outreach



### Goals, Objectives & Strategies

- 5-2 Attractions 5-11 Outreach
- 5-3 Highway Safety & Multimodal Trans. 5-12 Branding
- 5-4 Community Development 5-13 Finances
- 5-5 Porests, Open Space & Scenic Views 5-15 Services
- 5-6 The Environment 5-16 Product Development
- 5-8 Merchandising 5-21 Website
- 5-9 Sponsorships 5-25 Advertising
- 5-10 Michigan Byways Program
- 5-32 County Team Projects App. 5-A 5-10 Events
  - 5-35 South Bay Corridor Plan App. 5-B
    - 5-48 Profile of a NE Mich Tourist App. 5-C




- 6-1 History of US 23 6-17 Alcona County
- 6-5 Cheboygan County 6-21 Iosco County
- 6-9 Presque Isle County 6-25 Arenac County
- 6-13 Alpena County

# Tying us all Together











"Wow! We look like a Region!"

# Tying us all Together

### Outside of brochure...

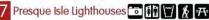
Featured Attractions...

### Presque Isle State Harbor



Presque Isle offers the only natural harbor on Lake Huron with a new marina offering water, restrooms, showers, diesel, electricity, pump-out, gasoline, launch, fishing pier, dog run, grills, and the Portage Restaurant. The Old Presque Isle Lighthouse is a short walk up the path. The Presque

Isle Harbor Wooden Boat Show is held on the 3rd Saturday in June each year! presqueisleharborwoodenboatshow.com midnrreservations.com







The Old Presque Isle Lighthouse was built in 1840: hand-hewn stone steps lead to the top of the tower for a panoramic view of the Lake Huron shoreline and the harbor. The New Presque Isle Lighthouse, with a tower height of 109 feet, is the tallest lighthouse on the Great Lakes with a hundred-acre New Presque park, picnic area, and museum. The light Isle Light was first lit in 1871 and is still operational. presqueislelighthouses.org





A designated Dark Sky Preserve!

Situated along 7.5 miles of Lake Huron shoreline, this undeveloped park provides a rustic retreat for hikers exploring the park's six miles of trails. Hike in late May and June to see beautiful spring wildflower blooms. The

rare dwarf lake iris may be seen in late May along the trails and on the shoreline just west of Observatory Point. Thompson's Harbor now has 2 rustic cabins. michigan.gov/thompsonsharbor

### larbor View/Quarry View



At Quarry View, stand at the observation deck and overlook the world's largest open pit limestone quarry or watch the ships being loaded at nearby Harbor View, one of the few places in Michigan where observers can get such a close-up view.





magnificent, heavily wooded 300-acre lakefront park has a mile of sandy Lake Huron shoreline, 143 camp sites, a mini-cabin, and a day-use area with swimming, playground and picnic facilities. Bike into Rogers City on the Huron Sunrise Trail. michigan.gov/hoeft





This massive boulder of Engodine dolomite, measuring 20' X 8' X 6', was deposited along the shore when the last glacier receded from the Great Lakes. The Native Americans believed it was sacred and were known to

make sacrifices at the rock whenever they passed up or down the lake.

### Glawe School



Glawe School was built in 1885 by Christian Glawe. The one-room school house, located in 40 Mile Point Lighthouse Park, is open Saturday and Sunday from 12:00 pm to 4:00 pm in the summer. If the flag is up, the school is open!





The 1896 lighthouse features a restored bunkhouse gift shop, the Calcite Pilothouse, picnic area, and beach. Open Memorial Day weekend through mid-October. The entrance to the park is located approximately 100 yards north of the Lighthouse Park sign on US 23. Bike from Rogers City to the lighthouse on the Huron Sunrise Trail! 40milepointlighthouse.org

### Ocqueoc Falls



The largest falls in the lower peninsula. Ocqueoc (intepreted as "crooked river or water") has two falls - the upper and lower approximately 300' apart, Ocqueoc River is one of the few rivers in Michigan that runs from south to north. Rustic camping available

at the Ocqueoc Falls State Forest Campground. Hike, ski or mountain bike the 6-mile Bicentennial Pathway, fish, or enjoy the wildlife in this beautiful park. michigan.gov/ocqueocfalls

### Black Mountain Forest Recreation Area





### Rogers City Marina



beautiful harbor invites sailboats and cruisers



into a state-of-the-art facility. A port of entry, which makes for a great jumping off point to the North Channel, the harbor is home for 92 seasonal and 34 transient slips. An extended

breakwall assures smooth dockage for boats coming in off Lake Huron. The breakwall extension has a fishing platform for anglers wishing to try their luck. Adjacent to the marina is Lakeside Park with its playground and swimming beach. Restaurants and shopping just a few blocks away. rogerscity.com

### Presque Isle County Historical Museum



The world's largest limestone quarry, the giant ships of the Bradley fleet, Native Americans, frontier pioneers, lumberjacks and lumber barons, the Bertram Sisters' Millinery Shoope, and a 1900s school room are just a few of the exhibits that document the rich history of the county.

Free admission. Open Tuesday-Saturday, May - September, from 12-4 p.m.

thebradleyhouse.com

### 29 Great Lakes Lore Maritime Museum



The Great Lakes Lore Maritime Museum specializes in memories, not just artifacts. The generations of men and women who risked life itself to sail these waters are enshrined and remembered here as are their uniforms, personal possessions, navigational and other maritime tools. Step

into four centuries of fascinating Great Lakes history. 367 N. 3rd Street.

### Seagull Point Park



Seagul Point is a favorite place to watch sunsets. The park features an extensive network of nature trails, a mile of unspoiled beach, low dunes and woodlands, and a nice view of the shoreline back to Rogers City and beyond.

### Herman Vogler Conservation Area



On the banks of the Trout River, this 270-acre park features picnic areas and family fishing in addition to 7 miles of hiking, biking, and ski paths that connect to the Huron Sunrise Trail.

### **Huron Sunrise Trail**



Winding through woods with a spur to the Herman Vogler Conservation Area and north along Lake Huron from Rogers City, the Huron Sunrise Trail is one of northern Michigan's most beautiful. The all-asphalt trail ends at 40-Mile Point Light for an 8 mile ride.

### Check out our video series featuring ... The Spirit of Ocqueoc Falls

Also featuring: Shipwreck Alley, Tuttle Marsh, and Historic Mill Creek!

### Tourism Information

Rogers City Chamber of Commerce erscity.com

1-800-622-4148 1-989-734-2535 **Up North Trails** 

5,300 miles of trails in Northern MI uonorthtrails.org

**Sunrise Coast Birding Trail** 145-mile birding trail sunrisecoastbirding.org

**ARTrail** 200-mile arts & culture trail artownmichigan.org

Chamber of Commerce

onawaychamber.com 1-989-733-2874

Michigan DNR


michigan.gov/dnr

Onaway

Funding for this brochure was made possible through: MI Department of Transportation Technical assistance and brochure design provided by: Northeast MI Council of Governments Video funding was provided by Michigan DEQ Coastal Zone Management Program. **BROCHURE COMMODITY CODE 8014-0745** 

 $\mathcal{R}$ ogers  $\mathcal{C}$ ity - $\mathcal{P}$ resque  $\mathcal{I}$ sle







# Tying us all Together

### Inside of brochure...





# Pure MI Campaign



# Featured Destination....Sunrise Coast

### "Back to the Water"

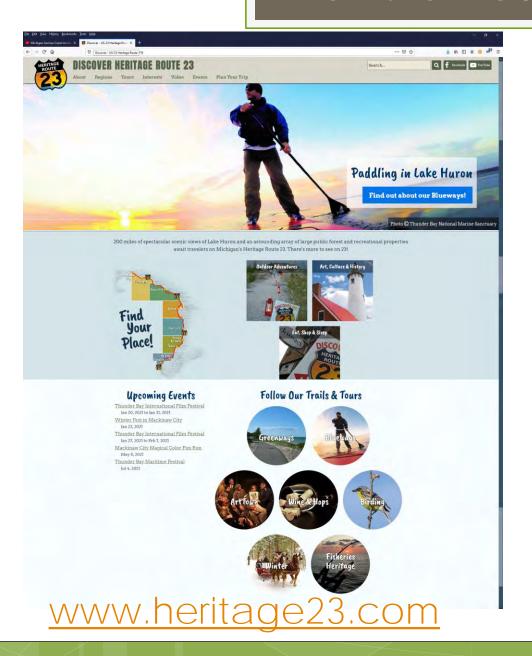


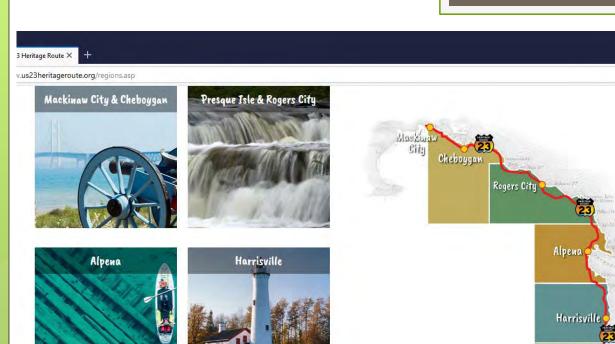
http://youtu.be/lcT5WnlRKqY

# "Different Direction"




http://youtu.be/hEl6g/MV497Y





Since launch, 1.5 million pageviews and 593,046 users



In winter, there are around 150 people per day Oscoda Au Sable using the site. In Tawas Au Gres Standish summer, between 300 to 1,000 people per day use the site



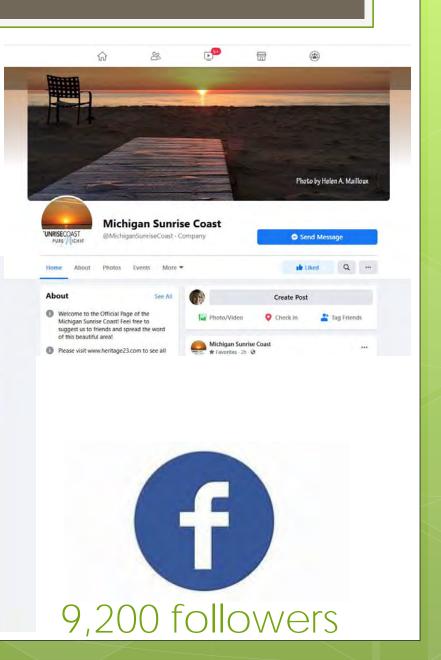


# Total Attractions Appearing on Website: 2,309



### P 分 Heritage Route 23 Organization Send Message Photos Events More \* About **Create Post** 1 200-mile Pure Michigan Byway along the Tag Friends Photo/Video O Check in Sunrise Coast of Michigan! 1 200 miles of spectacular scenic views of Lake Huron and an astounding array of × Post Hidden large public forest and recreational This post is now hidden from your timeline. properties await travelers on the ... See Heritage Route 23 1,802 people like this including 12 of your 1,936 people follow this 12-DAY VIRTUAL FILM FESTIVAL http://www.us23heritageroute.org/ Send Message Organization **Suggest Edits** Does this Page have a phone number? THUNDER BAY Unsure INTERNATIONAL FILM FESTIVAL **Photos** See All GREAT LAKES. GREAT FILMS JANUARY 20-31, 2021 FOR TICKETS:

# Social Media




# Programs with websites embedded in US 23



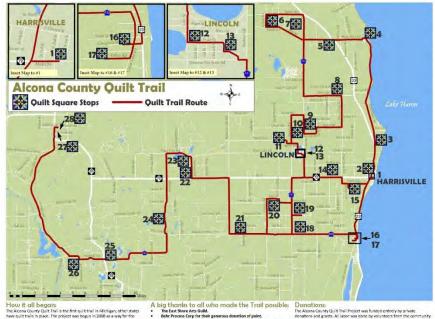




# Historic Depot in Standish Heritage Route Welcome Center







The National Quilting Association for a grant to purchase materials

The Harrisville Lady Lions.

Everyone who donated time, materials, and money to the project.

Printing: Community Foundation for Northeast Michigan, Alcona

The Harrisville Lady Lions.

have quilt trails in place. The project was begun in 2008 as a way for the

community to share its unique history with visitors. A committee was formed

and construction of quilt square blocks began. Fight blocks were mounted during the summer of 2008 in the eastern half of Alcona County. Twenty more were put up in 2009 to create a trail that encompasses every township in

Hollyhock Quilt Shop

TO INJUNCE VALUE STOP

30.1E Main St, downtown bearrivallie 989-724-7788 Mon-St; 10.5
hothpitodajuth-toppe@termail.com

1786, and is one of only floor original buildings in town that have
survived easy fress. The structure has also been a pharmacy with soci foundary, an appliance story, and a further refishier. The floor floor
book, the "Goodwony look" refishes the flooring's buliness hastory.

SO1 N. State St. (US 23), Harrisville, MI 48740

and the state st. (Us. 23), Natrikullik, Mill 487401
This home was built in 1907, and the building that is now the garage (where their block is mounted) was originally built as a stake in 1908. Their block, the "Mill Wheel", was chosen as their property crosses the old mill pond. The state-owned waterway is a tributary that feeds into Lake fluron.

LSGA Labeshore Dr. Hartrystills, MH 40749 989-724-5241
House Open 74 agr., L46 pin., Scharfe No. Hartrystills, MH 40749 989-724-5241
House Open 74 agr., L46 pin., Scharfe No. Hart Laber Day,
Ther Star & Sun, 12-5 pin., Hart Oct. 15; then closed till sgring.
Located on what used to be the main years do along the Last Hurs Shoreline, this

place has long been a watering spot for native Americans, trappers, explorers and logging teams, 75 years ago, Cedarbrook became the first licensed fish farm in Michigan; it's been owned by Jerry and Michelle Kahn for 38 years. Their Quilt Trail block depicts their customer – a child in overalls with a fishing pole.

Alcong Township Black River Park
Located south of the intersection of Lakeshore Dr. and Black River Rd.
This park is a popular recreation area for locals and visitors alike. Their Quilt
Trail block signifies the annual "Black River Bridge Walk" which takes place
on Labor Day every year - significantly sonder than the larger up-north onel

Benghauser farm

10 48725

Benghauser has the statement of 48725

Benghauser has the statement of 48725

Benghauser has the statement of the s

Spruce Presbyterian Church

Organization of the Management of the


onations and grants. All labor was done by volunteers from the community,

If you've enjoyed visiting our Quilt Trail, please consider making a donation

resources - the land, the water, and the people who live and work here. The Alcona County Quilt Trail Project, 4299 M-72, Harrisville, MI 48740

so that we can continue to help Alcona County promote its won

# Bike Tour Maps





- 0.35 ml Turn north on Lake Street. Harrisville Depot (Historical Marker 1) located on the west end of Dock Street.
- 0.15 ml Turn left on Washington Street.
- 6.3 mi Turn right on US23 and travel north.
- Turn left at Shaw Rd. Old Stone Church (Historical Marker 11) located at the corner of Shaw Rd and Poor Farm Rd.
- 5.5 mi Turn left on Poor Farm Rd. Travel south. Traffic can appear unexpectedly along this
- Turn left onto Walker Rd. Travel east to US Airport is located on the south side of the road near the intersection with Mill Creek Rd...
- 0.9 mi Turn right onto US23 back to Harrisville.
- Turn left onto Church Street, Methodist Church (Historical Marker 5) on the southwest corner of US 23 and Church Street, Turn left onto Lake Street back to the trailhead at the Harbor.

### A Quilt Trail Panel

Discover Heritage Route 23....your Pathway to the Sunrise Coast! www.heritage23.org

### Trovel the "Old Stone Church Route"... Historical Marker: Harrisville Depot

Built in 1901 for the Detroit and Mackinac Railway Company, this cut stone depot was a busy place any day of the week with the bustling lumber business in and around Hantsville. Daily trains arrived or departed to destinations such as Distroit or Cheboygan. As the lumber business diminished and automobile use increased, rail travel became less and less common. The last passenger train left the station on March 31, 1951. Mail and freight service continued through the early 1960's, after which the building was used for occasional storage by the railroad. This depot is one of the few remaining in northern Michigan.

### Historical Marker: Old Stone Church

In 1880 the Forwship of Alona had 187 houses, 4 schools, 2 Churches, a lighthouse, and 3 post offices. Preshyperians living there but their own white frame thurt, the first. Preshyperian Dundro 6 Alona in 1886, the Church building was moved two miles west to the present size in Haynes flowship. In June 1924, sports from a roof fire z, a neighboring farmforce set the church ablate. Warry of the interior features were seved, but the building was tough destroyed. Vediumers reduct the church with stones found on surrounding farmland, it was reopened on lune 6, 1934. In 1969, the church became the present nondenominational community church.

### 5 Historical Marker: United Methodist Church

The first Sunday School and Church in Alcona County was Methodist, with Rev. Joseph P. Merchant walking the Fluron Shore, from settlement to settlement, from Tawas to Alpena. He settled in Harrisville with his family in 1861. He formed membership classes that met in a house with no chimney and two small slide windows on the bank at the foot of what became Church Street. When the town built a new schoolhouse on the Court House Square, that building was used by the Methodists. The present church, was built in 1867. Membership included such early family names as Conklin, Colwell, LaChapelle, Rutson and Van Buskirk. By 1899, the congregation numbered 140. The stained glass windows date from 1924.

### Before You Ride

- Water is only available at trailhead. Bring your own water on the trip.
- Cell phone reception varies and does not exist along some route segments.
- All county roads have gravel shoulder. US 23 has paved shoulder.
- Be predictable and operate like a vehicle.
- Always wear an approved helmet
- Ride with traffic.
- Be mindful of other traffic.
- Wear appropriate dothing.
- Use lights at night.

# Alabaster Trail & Arboretum

### Trees of the Alabaster Native Tree Arboretum

Fagus grandifolia

American Beech American Elm Autumn Olive Balsam Fir Basswood / Linden Big Tooth Aspen Black Cherry Box Elder Common Apple Cottonwood E.White Cedar/Arborvitae Green Ash Hop-hornbeam Larch / Tamarack Northern Pin Oak Oak

Quaking Aspen
Red Maple
Red Oak
Red Pine
Scotch Pine
Serviceberry
Sugar Maple
White Ash
White (Paper) Birch
White Pine

Oak hybrid

Ulmus americana Fraxinus sp. Elaeagnus umbellata Abies balsamea Tilia americana Populus grandidentata Prunus serotina Acer negundo Malus pumila Populus deltoides Thuia occidentalis Fraxinus pennsylvanica Ostrya virginiana Larix Iaricina Quercus ellipsoidalis Quercus ellipsoidalis Quercus ellipsoidalisXrubra Populus tremuloides Acer rubrum Quercus rubra Pinus resinosa Pinus sylvestris Amelanchier sp. Acer saccharum Fraxinus americana

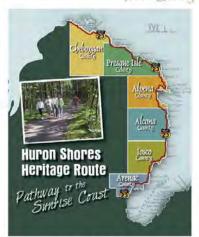
Brochure designed by the Northeast Michigan Council of Governments as part of the US 23 Heritage Route Program www.nemcog.org

Betula papyrifera

Pinus strobus

# Discover Heritage Route 23 www.heritage23.org

losco County



PURE ICHIGAN'

200 miles of spectacular scenic views of Lake Huron and an astounding array of large public forest and recreational properties await travelers on the Huron Shores Heritage Route. Beginning in Standish and winding up the Lake Huron coastline, the Huron Shores Heritage Route offers some of the most extensive and significant recreational, ecological, historical and cultural sites in Michigan's Lower Peninsula. The northern Lake Huron shoreline boasts water, forests, wetlands, lighthouses, parks, trails, museums, small towns, culture, attractions, golf, dining, and many other hidden treasures. And the adventures aren't just on the coast ... connecting to the Heritage Route in Oscoda is the River Road National Scenic Byway....which winds along the mighty AuSable River through the Huron National Forest. Coastal and inland discoveries await...discover US 23 ... your pathway to the Sunrise Coast!



Logo and tree identification signs appear on trail

Tree
identification
will be
interactive
online



# Greenways and Blueways



Enhanced US 23 website by providing interactive trail maps

### **Water Trails**

Name Difficulty

Miles

**Water Access Points** 

Waypoints

**Nearby Points of Interest** 

### **Land Trails**

Name

Uses allowed

Difficulty

Miles

**Trailhead** 

Terrain

Camping

**Restrooms** 

Water


Grooming method (skiing)
Nearby Points of Interest





# Winter Promotion...

- Video: "Silence"
- Map Guide
- Winter tour on web



YouTube

Our latest documentary "Silence" was nominated for an Emmy Award for Best Commercial Campaign



The short-film promoted winter tourism in the region.

# Other Videos



Uploads PLAY ALL



Discover Northeast Michigan! Welcome home.

338 views • 11 months ago



Presque Isle County, Michigan

852 views • 1 year ago



Oscoda County, Michigan

1K views • 1 year ago



Ogemaw County, Michigan

80 views · 1 year ago



Montmorency County, Michigan

119 views • 1 year ago



Cheboygan County, Michigan

172 views • 1 year ago



Alcona County, Michigan

1K views • 1 year ago



losco County, Michigan

362 views • 1 year ago



Alpena County, Michigan

216 views • 1 year ago



Roscommon County Quality of Life

676 views • 1 year ago



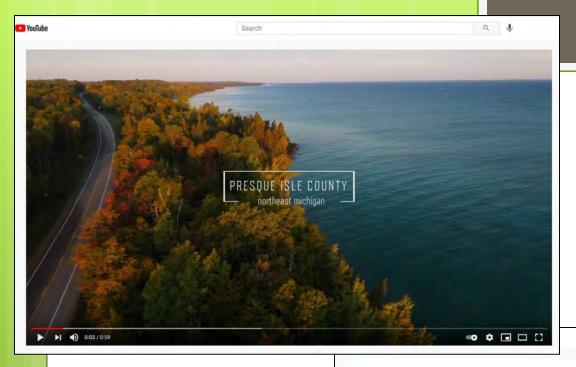
Crawford County, Michigan

480 views • 1 year ago



Otsego County, Michigan

171 views • 1 year ago




# Other Videos





Search







### **Official Sunrise Coast Birding Trail Hotspots**

### 1. Shareline Park - Au Sable River Mout

### MPLA

### MP & >

### 10. Negwegon State Park

### 11. Partridge Point

### 21. See Gull Point

### DP A

### 即P开入\$率

### mP 开 及 家

### 如P开发性\$




























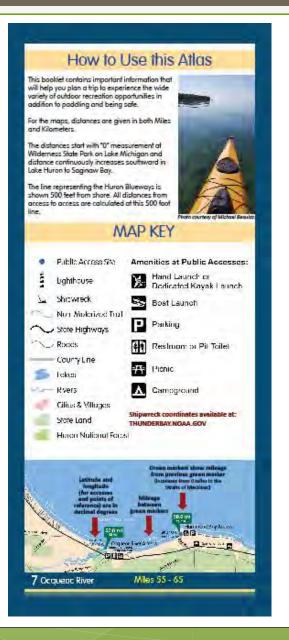


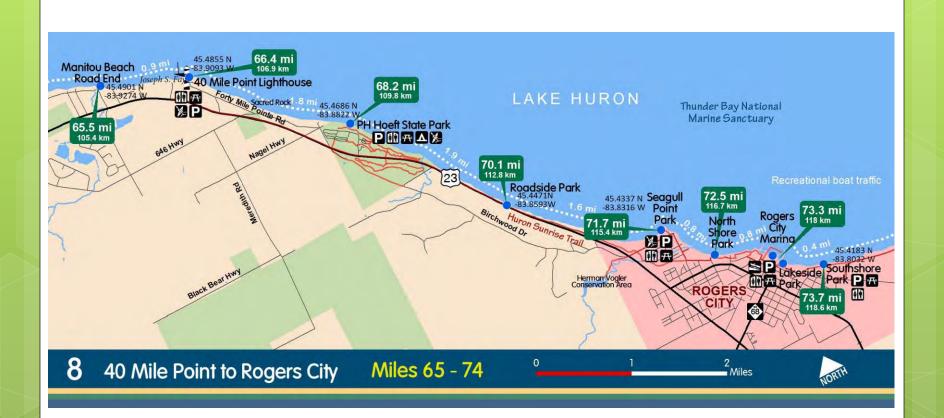












### **Our Trails Take You Farther!**

18. Reid Lake Foot Travel Area



























Non-Motorized

. MAP GUIDE.















### Take a step back in time....along Heritage Route 23















e & Glawe School







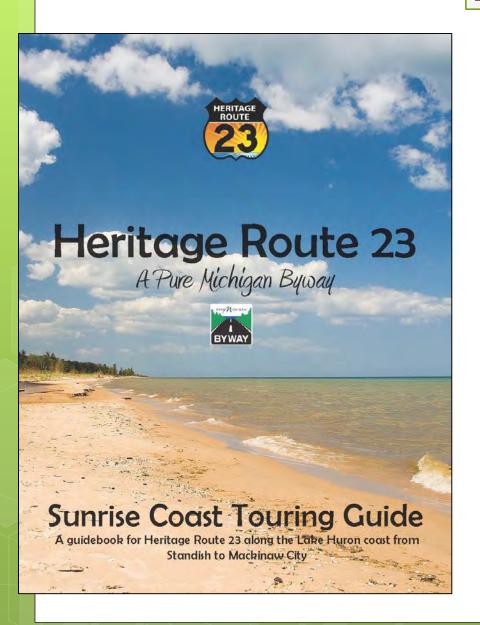












### Special Highlight

### Standish Historic Depot & US 23 Welcome Center

The Standish Historic Depot is often a traveler's first stop along the Sunrise Coast, so we want to highlight this historic gem which has been renovated into a Welcome Center for the US 23 Heritage Route!

Between 1860 and 1910, the Michigan Central Railroad (MCRR) decided to replace many of its Michigan depots. The MCRR extolled the wirtues of its new stations in an 1890 publication: The buildings that strike the traveler most forcibly, however, are the new railroad stations. their manifest beauty and appropriateness, their admirable construction, and convenient arrangement for the purpose of their use. makes them models of roilroad architecture . . . all [the buildings] are thoroughly harmonious, and suggest the cornfort, the convenience, and even the cay prettines to be found in the internal arrangement, furnishing, and decoration. The Standish Depot, constructed in 1889, was one of these new stations.\*

### Early history

The origined depot was built in 1871 (outh of M-69) just affer the Laming, Jackson and Saginaw Railroad finished a new line north of Bay City to Wells. The City of Standish was picted around the railroad was the key to the community growth and success. After the MCRR leased the line in 1871, it has the standard of the community of the community



new lines across the state, reaching Mackinaw City ten years later. With Detroit now linked to most of the Lower Peninsula, the MCRR could focus on improving the passenger experience. When the citizens of Standish asked for a new depot, MCRR told them they would receive a completely new structure if they supplied the stone. Local farmers answered the call and brought wagen loads of large field stones to the site. Site grading was finished for a grand total of \$1,000, and construction began in May of 1889. The entire building was finished the week of October 13, 1889. A newspaper article proclaimed the new Depot "a filted daily."

### Depot a great community asset

The Depot was more than a transportation hub. The area in front of the Depot 4he "Depot Park"- served as a community gathering place. In the 1910's a wood bandstand was moved to the grounds. A Bay City Times article from 1892 stated: "The MCRR have done much, and are continuing the good work, to make Standish the largest, liveliest, and best town on their road north of Bay City; and have spent more than \$10,000 there in the past year, their stone passenger depot alone costing \$5,000."

### Designers and builders

The architect for the Standish Depot was probably Frederick Spier of the well-known Detroit firm of Spier and Rohns. This firm designed many Michigan depots including Dester and Niles, and a number of imposing Detroit Londmarks like the Chamber of Commerce Building. The Standish Depot is a modest yet fashlonable example of the Richardsonian Romanesque style, popularized by the famous histed Henry Hobbon Richardson of Botton. Detroit contractors Nelson J. Rogers and Robert M. Adams were in charge of the construction. Adams and Rogers built the Dester Depot in late 1890's, so they were afreedy familiar with Spier and Rohns designs. A year after the Standish Depot was finished, Rogers callaborated with another contractor to build a twin depot in Lawton.

### End of the rail era

In the 1880's a total of eight trains stopped daily; by 1929 the number had dropped to four. Over time, the road in front of the Depot served more traffic than the railroad. In the 1940's the Flether Oil Company built a gas station in front of the Depot, bringing the number of gas stations along "Casoline Alley" to seventeen. The Standish Depot served passengers until the 1960's and freight traffic mutil 1972. The Depot was home to a variety of enterprises in later years, including a real estate office, but all of the occupants left the building features largely intact. Due to its fine condition, the important role it played in the history of Standish, and the architecture of the building itself, the Depot was listed on the National Register of Historic Places in 1991.

Today the depot has been restored and contains railroad and local memorabilia. The depot serves as the southern Welcome Center for the US 23 Heritage Route!



### **Presque Isle County**

Rogers City

GQuarry View/Harbor View



Harbor View provides an excellent vantage point of the largest open pit mine in the world as well as the large Circat Lakes freighters that are loaded with limestone at its docks. The park includes interpretive signage and a viewing platform. The limestone operation also can be witnessed a few miles south, on Business US 23, at the Quarry View turnout. From US 23, take Business 23. To access Interber View, take Park Dr. Goldite Rd, then to Harbor View.

97 Ocqueoc Falls 🕂 🖺 🛦 🗻 🥻 🗹 🕬 🚾

Ocqueor Falls is the largest waterfall in Michigan's Lower Peninsula and the only universallyaccessible waterfall in the United States. After hiking the trail, take a swim in the falls! Ocqueor provides approximately six miles of hiking, bilking, and cross-country sking opportunities with three marked loops and groomed trails. At this site, you can see where the Ocqueor River has cut a channel through the limestone bedrock that underlays the entire region. During spawning season, you can see the salmon swim through these underground channels. Located on M-68 upproximately 20 miles was of Rogers City: michigandric.com/parksandtrails.

This magnificent, wooded 340-acre lakefront park has a mile of sandy Lake Huron shoreline, 126 camp sites, a modern lodge and mini-cabin open year round, and a day-use area with swimming, playground and pixnic facilities. Trails are groomed for cross country skiing. Bike into town on the Huron Suarise Trail! Located On 18 33. michigan gov/hoeft

99 40 Mile Point Lighthouse & Glawe School

40 Mile Point Lighthouse



40 Mile Point Lighthouse was completed in 1896. The tower houses a working 1872 Henri-LePaute 4th Order Freinell lens installed in 1919 with a characteristic of three seconds on and three seconds off. The gift shop is a wood framed building that was build to house the work crew during construction of the lighthouse from and later served as a barn for the Reper's horse. Various keepers from the Lighthouse Service and the Coast Caude and tended the lighthouse from 1897 to 1968. The lighthouse is to in the Notional Register of Historic Places and is a Michigan Historical Marker (local site number 286). Visitors may climb the lighthouse tower, tour the museum and gift shop, step aboard the restored steamer Calcite pilothouse, tour the Claws School (a one-room schoolhouse built in 1885) and visit the loseph S. Foy shipweds on the beach (depending on the water height, about 180 feet of the side is on the beach). Divers can visit the bottom of the shipwesh about 100 yards off the beach. There is FREE admission to the all structures in the parts 1989-734-4907. The entrance is 1701 yards north of the Lighthouse Park sign on US 23 apps. 7 miles north of Reger City Bike from Regers City be Alphouse on the Huron Sauries 1701

South Shore Park/Fossil Park

The entire family will enjoy digging for fossis! Bring your digging tools and a bucket. Free to the public and great fun for the entire family! The Rogers City area has fossis dating back to the Devonian Period over 359 million years ago. This area was once a shallow inland tropical sea with the flora and fauna of the ancient coral reef. The fossil park is located along the scenic shores of Lake Huron. Concession booth located on the premises. From US 23. take Park Dr. they turn left on Calative Road. reagers/tux.com/south-share-park

🔭 Lakeside Park/Rogers City Marina 🛮 🛬 🚓 🚵 🛃 🕏

A beautiful harbor invites sailboats and cruisers into a state-of-the-art facility. A port of entry, which makes for a great jumping off point to the North Channel, the harbor is home for 92 seasonal and 34 transient slips. An extended breakwall assures smooth dockage for boats coming in off Lake Huron. The breakwall extension has a fishing platform for anglers wishing to try their luck. Adjacent to the marina is Lakeside Park with its playground and swimming beach. Restaurants and shopping are just a few blocks away. Located on Lake St. rogerstify.com

Presque Isle County Historical Museum



The world's largest limestone quarry, ships of the Bradley fleet, Native Americans, frontier pioneers, lumberjacks, lumber barons, the Bertram Sisters' Millinery Shappe, and 1900's school room are just a few of the exhibits that document the rich history of the area. Free admission! 170 W Midnigan Ame in Respect City, thebradleyhouse.org

Great Lakes Lore Maritime Museum




The Great Lakes Lore Maritime Museum specializes in memories, not just artifacts. The generations of men and women who risked life itself to sail the waters are remembered here as are their uniforms, personal possessions, novigational and other maritime tools. Step into four centuries of fascinating Great Lakes history. 367 N. 3rd Sci (Business Route 23), allmm.com

🕡 👍 Herman Vogler Conservation Area 开 🕼 基 🥻 🛣 🗞 🕉

On the banks of the Trout River, this 270-acre park features picnic areas and ramily fishing in addition to seven miles of hiking, biking, and ski paths that connect to the Huron Sunrise Trail. Take US 23 to Birdhwood Dr. rogerscity.com/herman-vogler-conservation-area

🚺 💽 Huron Sunrise Trail 🥻 🎻 🗞 📸

The Huron Sumise Trail is an II-mile paved trail suitable for bilbing, roller blading, or walking. This trail connects Rogers City to Hoeft State Park, 40 Mile Point Lighthouse, and miles of unspoiled Lake Huron shoreline. It follows the Lake Huron shoreline from the Rogers City to Forty-Mile Point Lighthouse, with a one-mile spur into the Herman Vogler Recreation Area. Winding through upland hardwoods, lakestore dunes, parks and streams, the Huron Sunrise Trail is one of northern Michigan's most beautiful. Trail can be accessed at lakesite parks in Rogers City at P.H. Hoeft State Park, or at 40 Mile Point Lighthouse.





### TOP ADVENTURES LEGEND

Š.	Natural Beauty	
*	Hiking, Trekking and Mountain Climbing	
	National and State Parks and Recreation Areas	

Sand Dunes or Mountains Island Experiences

Lakes, Rivers and

Beaches

Indian Country

Wildlife and Bird Watching

Photography

& Bicycling

Boating, Canoeing, Kayaking and Rafting

Camping Fishing.


Winter Sports Family Fun Wine and Cuisine

Theatre, Arts, Culture and Hentage

Sports, Festivals and Events Museums and Galleries

Breweries







### SUNRISE COAST

### **Sunrise Coast**

Sparkling lakes, majestic Lake Huron, mysterious shipwrecks, historic lighthouses, pristine beaches... treasures to be found along Michigan's 200-mile Sunrise Coast.

The Lake Huron Shores Good Roads Association was formed in 1913 to finish the Huron Shores Highway, now US-23, that linked Bay City and Mackinaw City. A promotional effort enlisted local people, businesses, and donations to construct this rural route. By June 20, 1913 a nationally acclaimed through-route had been completed. All along it are scenic views of Lake Huron, 6,000 miles of crystal clear rivers and streams, and more than 3,000 water bodies await travelers along the Sunrise Coast (US-23). Begin your journey at a historic train depot in Standish and wind your way up the Lake Huron coast to the majestic Mackinac Bridge at the Straits of Mackinac, where the sparkling blue-green waters of Lake Huron and Lake Michigan flow together. Gems nestled along the

Sunrise Coast include 16 lighthouses, hundreds of miles of fiking, biking, sking, horseback riding, and motor trails, unique museums, true up north small towns, cottages, live performances, wine tasting, and fine dining.

The adventures continue beyond the coast. Connecting to US-23 yway in Oscoda is the River Road National Scenic Byway, which winds along the mighty AuSable River through the Huron National Forest. (For more information on the River Road Byway, see page 12.) Coastal and inland discoveries await, so get back to the water on the Surrise Coast.



Begin your journey in Standish at the historic train depot on the corner of US-23 and M-61. The Standish/Au Gres area offers many opportunities for outdoor fun at the numerous campgounds and canoe liveries in the area. The Rifle River travels through downtown Omer on its way to Lake Huron and is one of the fastest, most popular trout streams in the Lower Peninsula. Fishing, birding and wildlife watching opportunities abound around Saginaw Bay. From historical schoolhouses and family-friendy parks to the faster-paced excitement at the Saganing Eagles Landing Casino southeast of Standish and Au Gres. It's a perfect start to your Survise Coast adventure.

PURE MICHIGAN BYWAYS AND TOUR ROUTES 29



### Tawas Bay

Continue north on the byway to Tawas Bay and follow the signs to the end of Tawas Point, the "Cape Cock of the Midwest," The current Tawas Point Light dates to 1876, replacing an earlier lighthouse. Tawas Point is a mecca for birders and is recognized as one of the Micliwest's premier birding destinations. Near the turnoff for Tawas Point is the Newman Street shopping area, a quaint downtown filled with shops and eateries. For birders who want to go off the beaten path, follow the brochures to the Tuttle Marsh National Wildlife Area, a 400-acre impoundment surrounded by 5,000 acres of wellands.

### AuSable and Oscoda

North of Tawas Bay are nestled the communities of AuSable and Oscoda, where sugar sand beaches abound. Turn left in Oscoda onto River Road to experience the River Road National Scenic Byway, which follows alongside the mighty AuSable River. Follow the signs to visit the National Forest attractions along the route, including majestic scenic overlooks, trails, and steep sand dunes sloping down to the river. Don't miss Lumberman's Monument, with 260 steps down to the river where you can board a wanigan (replica of a floating cook shack).

### Harrisville

Keep heading north and experience the outdoor adventures in the Harrisville area. Harrisville State Park offers pristine beaches with Negwegon State Park boats trails, Native American history, and backcountry camping, Nestled between the two is Sturgeon Point Lighthouse, where the keeper's house and tower are open to the publk. Alongside the light sits Old Bailey School, a one room schoolhouse open for tours. Travel west of Harrisville on M-72 into the Huron National Forest to access Reid Lake Quiet Area, a 3,000acre backcountry experience with 12 miles of foot trails and Holst Lakes Foot Travel Area, which contains more than 10,000 acres of forestland and more than 20 miles of foot trails.

### Alpena and Thunder Bay

Keep heading north into Alpena and the area known as Thunder Bay. The Thunder Bay National Marine Sanctuary protects more than 200 shipwrecks lying in what is known as "Shipwreck Alley." During the last two centuries, large vessel shipping began passing Thunder Bay on their way to outposts at Mackinaw, Sault Ste. Marie, and Green Bay. Its location along shipping lanes and its shelter for vessels during inclement weather contributed to the vast number of shipwrecks that now lay preserved in the cold, fresh water of Thunder Bay. Visitors can view the shipwrecks by snorkeling, kayaking, or in the glass-bottomed boat that departs from the Maritime Heritage Center on the Thunder Bay River. Those with a more adventurous spirit can visit a local dive charter and get a close-up view of the haunting wrecks in deeper waters.

### Presque Isle

North of Alpena, US-23 travels near Long Lake and Grand Lake, two sparkling examples of inland lake gems. North of Grand Lake are two lighthouses situated close together in what is known as "Presque Isle," The Old Presque Isle Light (1840), is known as a "Ghost Light" that reportedly still shines even though the light has been removed, and the New Presque



Isle Light (1870), the tallest lighthouse

tower accessible by the public on the

Great Lakes. Both towers are open to

climbing. In Rogers City, divert west

on M-68 to Ocqueoc Falls, the largest

waterfall in the Lower Peninsula. Visi-

tors can swim in the falls, so be sure

Back on the byway, a bike path runs

alongside US-23 north of Rogers City

40 Mile Point Light, another shining

example of maritime history.

and connects to Hoeft State Park and

to experience this refreshing side trip.

OCQUEOC FALLS

### Cheboygan

The next community on US-23 is Cheboygan, a river town that is also the intersecting point of the North Central State Trail and the North Eastern State Trail. Two rail trails more than 62-mileslong each connect the coastal area to

### SUNRISE COAST

destinations up north. While in Cheboygan, visit the Opera House and the four lighthouses visible from town. A ferry also runs from Cheboygan to Bois Blanc Island, a forested gem consisting of trails, cottages, lakes, a general store, a tavem and fantastic views of the Straits of Mackinac, Between Cheboygan and Mackinaw City, you will encounter Historic Mill Creek Discovery Park, a hands-on experience in logging, with an adventure component consisting of a zip line and a forest canopy bridge.

### The Straits of Mackinac

Finally, arrive in Mackinaw City at the Straits of Mackinac for the end of your journey. Stop at one of the many parks with views of the Staits and the Mighty Mackinac Bridge, the largest suspension bridge in the western hem isphere. Or visit one of many historic sites or shops in the city. Wait until dark and head out to The Headlands just west of town, an International Dark Sky Park, to gaze into the heavens in wonder as Mother Nature puts on a spectacular show!

### PLANNING TIPS

**GETTING THERE:** The route runs between Standish and Mackinaw City along the Lake Huron shore and passes through the communities of Omer, Au Gres, Tawas City/East Tawas, Oscoda/Au Sable, Harrisville, Ossineke, Alpena, Rogers City, and Cheboygan.
GAS, FOOD AND LODGING: Accommodations range from chain and local hotels/metels, B&Bs. cottages and cabins to campgrounds and RV parks along the route. Local fare to fine dining restaurants are in most communiti BYWAYS THAT ARE NEAR: River Road Tunnel of Trees LOCAL RESOURCES: US-23 Heritage Byway Au Gres Chamber of Commerce Standish Chamber of Commerce www.stundishch Tawas Bay CVB Oscoda CVB www.oscodu.com Alneno CVB



DRIVING DISTANCE 200 MILES

DRIVE TIME

PLAN TO SPEND

BEST SEASON YEAR-ROUND

TOP ADVENTURES 🚇 📚 🥵 🚻 🏚 👗 🗑 🚳

4 HOURS

3-5 DAY

Alcona County Chamber of Commerce Rogers City Area Chamber of Commerce Cheboygan Area Chamber of Commerce Mackinaw City Visitor's Bureau Un North Trails

www.alpenacyb.com www.upnerthtrails.org



# Heritage Coast Sailing & Rowing

Formed to encourage rowing and sailing and to preserve historic boat designs.

A boat called the "Heritage 23" was designed by a boat builder in Scotland and will be built by volunteers to participate in regatta events along the route.



# Partner Projects

# From Sunrise to Dark Skies...







# Legislative Tour

# US 23 Legislative Tour











# Legislative Tour

# US 23 Legislative Tour











# Legislative Tour

# And a good time was had by all...









# Training

# Dockhand Hospitality Training



### **Purpose:**

To provide training to dockhands resulting in professional and consistent staffing to marinas along the Sunrise Coast.

Training provided by the US Power Squadron

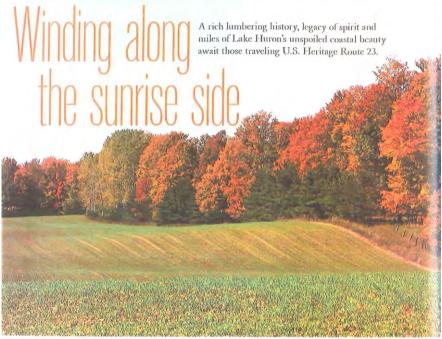
# Merchandising



# Tourism Trade Show Booth







BY CENDY CRAIS NEWMAN. PROTOGRAPHY BY JEEP GARLAND

ake Huron is so accessible. There are good public beaches in Au Gres, Tawas, and Oscoda and all the way up to the bridge—wonderful pull-outs where people can go and just enjoy," observed Mike Hayes, president/CEO of the Midland Center for the Arts in Midland, who owns a second home south of Oscoda on Lake Huron.

The former state representative and current member of the State Transportation Commission added that while there's also no shortage of quaint hamlets to explore, the unspoiled, pristine lands along U.S. 23 are what attract him most.

"My wife and I don't want to be around a whole bunch of cities and resorts when we're relaxing," he shared. "We'd rather be in a less-developed, peaceful area where we can swim and bird and enjoy the beauty of every different season."

Not to mention the most spectacular sunrises.

32 MICHIGAN BLUE FALL 2012

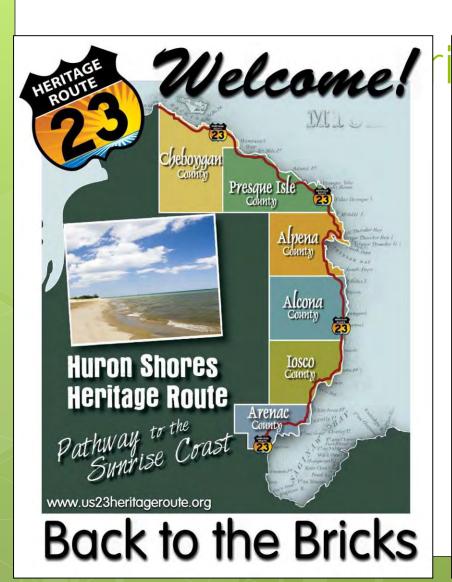


# Car Cruises

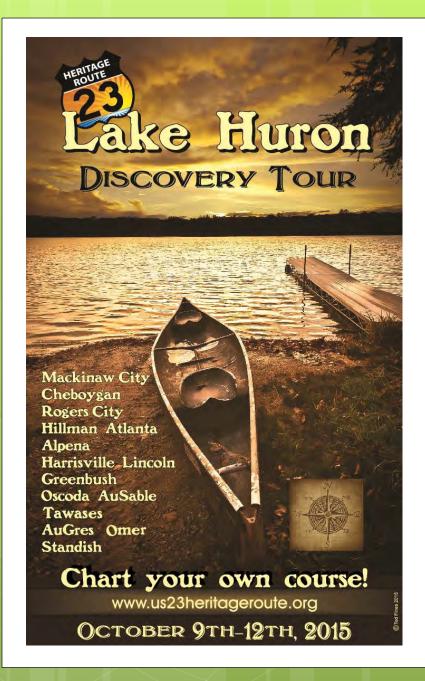
In 2011, cars in the Back to the Bricks Michigan Mitten Tour and the Old 27 Ride Home Cruise-In displayed US 23 logo stickers.











- Communities & businesses were invited to plan community events and specials.
- All were given a web log in to upload their event.
- Over \$40,000 in donations were collected to advertise.
- Over 100 events appeared on the website.
  - A true example of community collaboration to promote a region.

- 29 partner organizations were engaged.
- Over 100 events were planned.
- 3 billboards.
- Detroit Free Press mailer (10,000).
- Michigan Radio ads 3 runs.
- WCMU radio.
- 100 "Discover Me" signs were sold.
- 5,000 racks cards were distributed.
- 3 ads in Lighthouse Digest.
- 100 full sized posters were printed and distributed.
- 3 ads in Women to Women Magazine.
- Article in Michigan History magazine.
- Ad in Michigan Art Guide.
- Series of articles in Alpena News.
- True North Radio Promo (20 spots donated by Lafarge).
- Promos on WATZ.
- Promos and interview on HITS FM.
- Promos and interview on WXFT.
- 2 articles in The Guide.

### Partners...

- Saginaw Chippewa Tribe of Michigan
- Saganing Eagles Landing Casino and Resort
- City of Alpena
- Besser Foundation
- Community Foundation for Northeast Michigan
- Women to Women Michigan Magazine
- Northeast Michigan Council of Governments
- CMU Public Broadcasting (WCMU)
- Lafarge Corporation
- Alpena News
- Truly Your Design of Oscoda
- WATZ Alpena
- Ted Fines, Artist Harrisville
- Carroll Broadcasting/HITS FM Tawas Bay
- WXTF Radio Harrisville
- Thunder Bay Arts Council & Gallery
- Michigan Arts and Culture Northeast (MACNE)
   ARTown, Michigan
- Sunrise Artist of Michigan Guide for Art Lovers
- Lighthouse Digest
- Michigan History Magazine
- Besser Museum for Northeast Michigan
- Develop losco
- Under the Radar Michigan
- Alpena CVB
- Real Estate One (Alpena Postcard)
- JJs Restaurant and Steak House
- Cliff Anschuetz Chevrolet
- Allegra Model Printing (100 posters)
- Tawas Chamber

### Examples of events....

- Art scavenger hunt
- History scavenger hunt
- Art exhibits
- Live performances
- Hot air balloon rides
- 200-mile geocaching trail
- Film premier "The Teacher & the Student"
- Festivals
- Trolley color tours
- Glass bottom boat tours
- Great Lakes Lighthouse Festival events
- Author Judith Guest discussion of new book.
- Wine tasting
- Dark Sky presentations
- Aerial color tours
- Tours of the historic Elowsky Mill
- Many other special events and tours


and over 100 other events!







































2016 Discovery Tour



### THIS SPACE FOR WRITING MESSAGES.

Dear Friends of Northeast Michigan,

Did you feel the energy in Northeast Michigan last October? Back by popular demand, the 2nd Annual Lake Huron Discovery Tour along the US 23 Heritage Route and adjacent communities is scheduled for October 7–10, 2016.

How can you make sure your community, business, organization or cause takes full advantage of this statewide promotion of our region?

- Add your events and destination points to the <u>www.us23heritageroute.org</u> website.
   (Events should be posted by May 30 to take full advantage of prime tourist seasons.)
- Create events, exhibits, excursions or special offers to engage arts, culture, history and outdoor recreational enthusiasts.
- Post photos and local highlights on the Lake Huron
  Discovery Tour. Sunrise Coast and US23 Heritage
  Route Facebook pages. Our social media Went viral
  last year, reaching hundreds of thousands of viewers!
- Let your city, township and county officials and local media know that you want your community to have a strong presence in this year's promotional efforts!



THIS SPACE FOR ADDRESS ONLY.

The success of the Lake Huron Discovery Tour depends on you. Last year's passionate team of volunteers made a lot happen. Let's accelerate that momentum this year for an even greater regional event. Your support makes all the difference... Please Join Us!

~ Lake Huron Discovery Tour Committee

MICHIGAN ARTS & CULTURE NORTHEAST (MACNE)
ARTown Michigan

See you on US 23 in 2016!

For more information and a full list of sponsors, please visit our website: www.us23heritageroute.org

### Exposure

### Under the radar

 Partnership campaign purchased



### Exposure

## Pure Michigan

 Scenic Route Sweepstakes – grand prize: 3day trip up Heritage Route 23 on Lake Huron Discovery Tour weekend





HAPPY GRAND PRIZE WINNERS!

### Exposure

# Pure Michigan

- Georama live webcast featured location: Tawas Bay
- Occurred in September 2016 prior to the Discovery Tour
- Helped to promote that event by interviewing committee members
- Featured Under the Radar's Tom Daldin



Everybody
Needs a
Team of
Local
Champions



### Awards

### Awards for US 23:

### 2011 "Trailblazer Award"

from the National Association of Development Organizations
Awarded to **4 projects across the U.S**. that demonstrate:



Innovation, Unique Partnerships, Strategic Use of Resources, An Impact on the Region

### 2017 "Governor's Award for Innovative Tourism Collaboration"

Awarded to NEMCOG, Michigan Arts & Culture Northeast, Besser Museum, Mitten Women Productions, Thunder Bay National Marine Sanctuary



2017 Emmy Nomination for Best Commercial Campaign "Silence"

### There's more to see on 23!



Thanks for listening to our Sunrise Coast story......

Denise Cline
Deputy Director/Chief Planner
NEMCOG
dmcline@nemcog.org

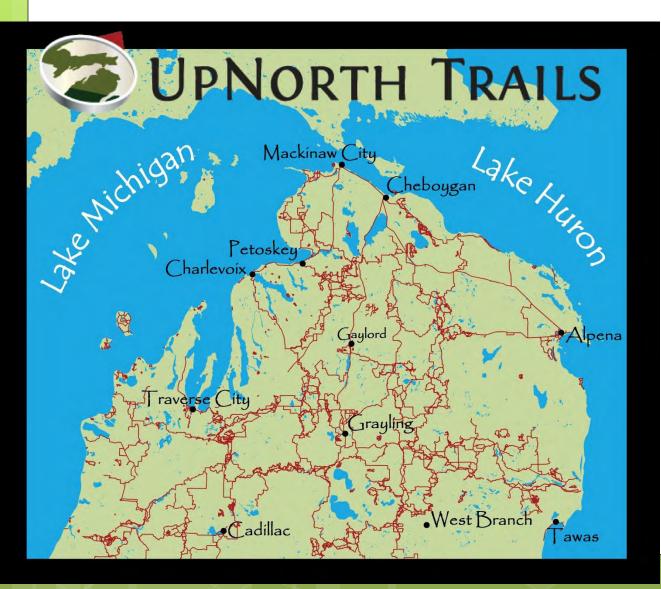


A multi-regional trails collaboration in Northern Michigan

# Up North Trails



# Northern Michigan's Greatest Asset



Over 5,300 miles of trails!

The Up North
Trails
Collaborative
aims to promote
all trails together
under one
program...

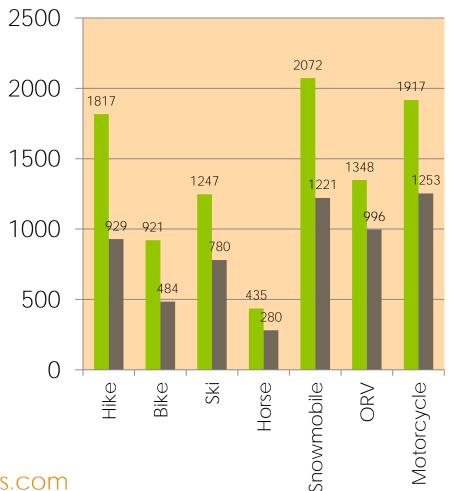
# Michigan wants to be the trail state ...well, we're on top of that.



2,995 of those miles are in Northeast Michigan ...and still

counting....

That's 56% for those of you keeping track....



Northern MI

■ NE Michigan



www.upnorthtrails.com

### Power in Numbers!

Partners from across Northern Michigan have banded together to form a collaborative to improve Northern Michigan's economy through trail marketing. Here is our growing list of who's participated in the discussions....

Aloha Township/MTA

Atlanta Area Tourism Council

Briley Township

Briley Township Planning/Parks & Rec

Brown Trout

Burt Lake Trail

Burt Lake Trail Committee

Cheboygan Chamber of Commerce

Cheboygan County

Cheboygan County EDC

Cheboygan County Road Commission

Cheboygan State Park

City of Alpena

City of East Tawas

City of Grayling

Corsair Trail Council

Corwith Township

Crawford County Trails Committee

Department of Environmental Quality

DNR

**Emmet County** 

EUP Regional Planning and Development

Council

Gaylord Area Chamber and Tourism

Grayling Regional Chamber of Commerce

Grayling Visitor's Bureau

Great Lakes Four Wheel Drive Association

Great Lakes ORV

Happi-Trails ORV

Higgins Lake Roscommon Chamber of

Commerce

Houghton Lake Chamber

Houghton Lake Area Tourism

Indian River and Tipp of the Mitt Snowmobile

**Grooming Council** 

Indian River Chamber of Commerce

LIAA (Land Information Access Association)

Little Traverse Bay Bands of Odawa Indians Mackinaw Area Chamber of Commerce

Mackinaw City

MDOT

Meyerson Consulting and DNRE

Michigan Mountain Biking Association

Michigan Municipal League

Michigan Snowmobile Association

Michigan Trail Maps.com

Michigan Trail Riders

Michigan Trails and Greenways

MSU Extension

MSUE 4-H Youth Development

Mud Brother ATV Club

North Central Michigan College

North Country Trail Association - H.S. Chapter Northeast Michigan Council of Governments (NEMCOG)

Northern Lakes Economic Alliance

Northwest Michigan Council of Governments (NWMCOG)

Otsego County Economic Alliance

Otsego County/Corwith Township

Presque Isle County Development Commission

Pure Michigan

Roscommon Co EDC

St Helen Chamber

St Helen Snowpackers

TART Trails

TDA - Topinabee Development Association

Thunder Bay Resort

Thunder Bay Trails Association

Top of Michigan Trails Council

Troll 4-Wheelers

Two-Trackers Four Wheel Drive Club

United Four Wheel Drive Association


US 23 Heritage Route

USDA - Forest Service

WATCH (also Lake to Lake Charlevoix Trail)

West Branch Area Chamber of Commerce

West Michigan Trails Magazine



### Website

Trail user groups identified what they wanted to see on a one-stop-shop website for trails in Northern Michigan.

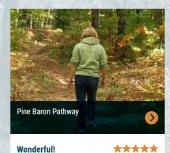
Website launched in July 2014.

www.upnorthtrails.org



### www.upnorthtrails.org





### Wonderful!

[Anonymous]

Fantastic for horseback riding in the summer. Wide, sand and loam, forested trails. No water aroun...



### This trail is beauti...

Five Stars! This trail is beautiful! It's a paved, flat trail you can take from Rogers City up the...



[Anonymous]

Scenic ride in Benzi...

A great trail to enjoy scenic Benzie County! It's a fun ride from Frankfort to Beulah, with views of ...



Western Upper Peninsula Central Upper Peninsula Eastern Upper Peninsula Northwest Lower Peninsula Northeast Lower Peninsula Thumb Area

Hike / Run ර®් Bike

XC Ski







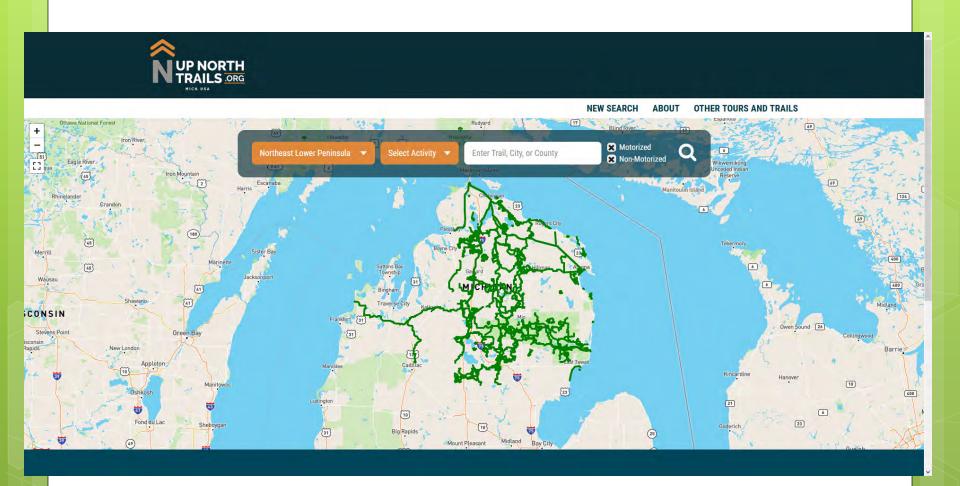








Horseback



www.upnorthtrails.org





The Huron Sunrise Trail is an eleven mile paved trail sultable for biking, roller blading or walking. This trail connects Rogers City to Hoeft State Park, 40 Mile Point Lighthouse and miles of unspolled Lake Huron shoreline. It I follows the Lake Huron shoreline from the Rogers City Little League Park to Forty-Mile Point Lighthouse, with a one-mile spur Into the Herman Vogler Recreation Area. Winding through upland hardwoods, lakeshore dunes, parks and streams, the Huron Sunrise Trail is one of northern Michigar's most beautiful.

### **Trail Reviews**

# This trail is beautiful! Denise Five Stars! This trail is beautiful! It's a paved, flat trail you can take from Rogers City up the coast of Lake Huron. The trail winds along the lakeshore and gives you stunning views of the water! It connects to Hoeft State Park and then on up to 40 Mile Point Lighthouse Park. If you are staying at the State Park, it's an easy, flat 5 mile ride into town for ice cream in the evening!

Leave a review for Huron Sunrise Trail:	
Headline:	
Name:	
(optional)	
Stars:	
v	
Review:	
Submit	



### This trail is good for:







Note: Not all sections of each trail are approved for every activity listed for the trail as a whole: Please click on individual trail sections to see approved activities for that section.

 LENGTH:
 11 mil

 SURFACE:
 100% Paved

 ORGANIZATION:
 City of Rogers City.

 TERRAIN:
 100% Flat

 WEBSITE(S):
 http://www.rogers.cityareachamber.com/

TRAIL FILES: horon summise trait pdf

ADD INFO: Send Email

### **Current Weather Conditions:**



www.upnorthtrails.org

ONOR

Trail Towns: Pilot Project

### Pilot Communities:

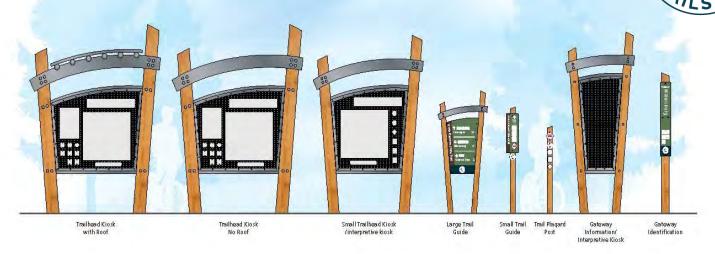
- 1. Alpena
- 2. Mackinaw City
- 3. Topinabee
- 4. Grayling
- 5. Atlanta





Trail Town Plans completed.

Up North Trail signage has been designed for use by trail towns across the region.



Partners:

Top of Michigan Trails Council NEMCOG DNR

SIGN TYPE ARRAY

Sign Type

Trailhead Kiosk w/Roof

1/2" = 1'-0"

1

(on an 11 x 17 sheet) Color Legend

Stainless Steel

Medium Green Light Green Gald Yellaw Off White

Bright Orange Burnt Orange

This drawing is design-intent any, Fabricator is responsible for fabrication and overall level of quality. Any changes in design, materials, fabrication method or other details must be approved by Cabin Design and Not Nessot Michigan Cauncil of Governments (NEMCOG).

03.24.15 Design Intent

Northeast Michigan

corbindesign

06

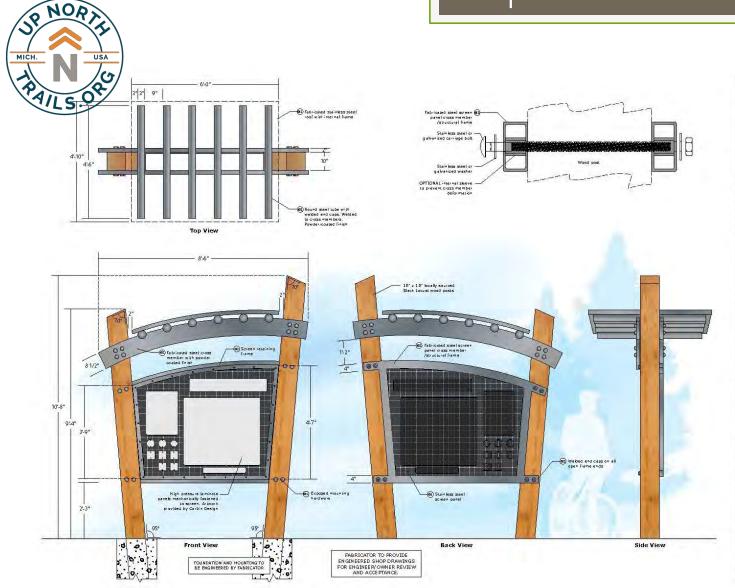
109 East Front Suite 304

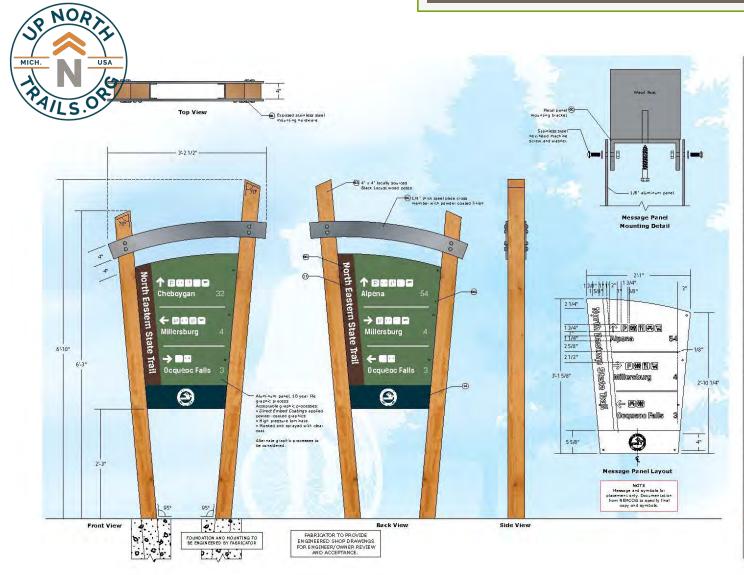
Traverse City, MI 49684 231 947.1236

Resources Trail Wayfinding Signage

Council of Governments
Department of National

Wood White



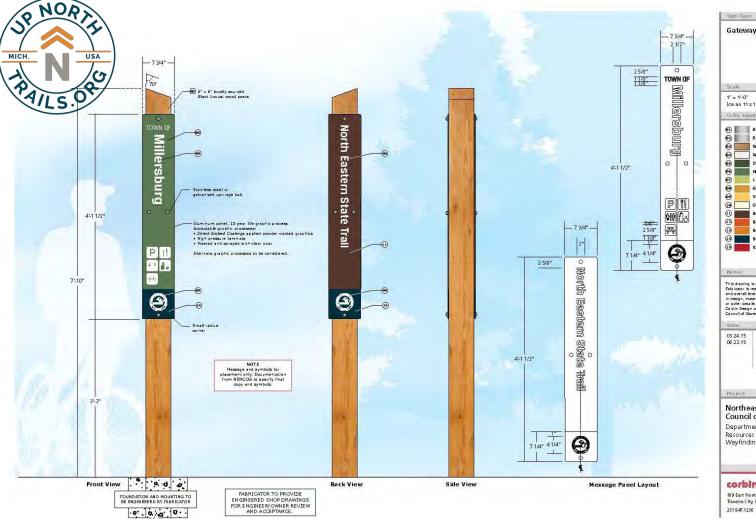




231 9 47 1236

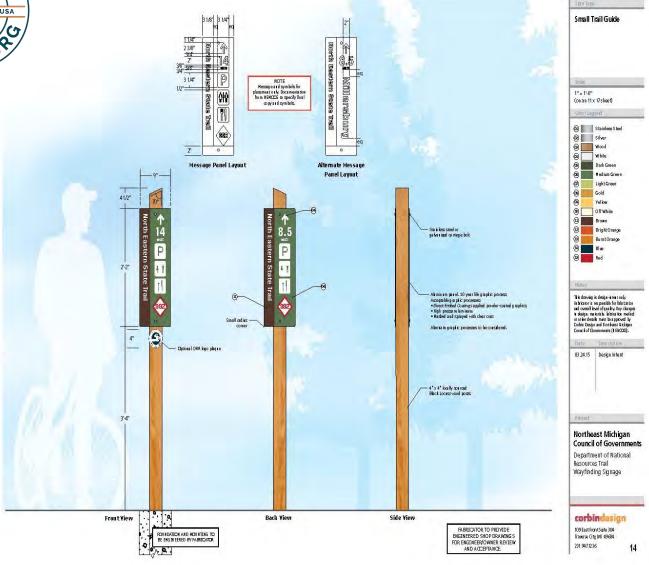
12

Sign Type









Trail Plagard Post

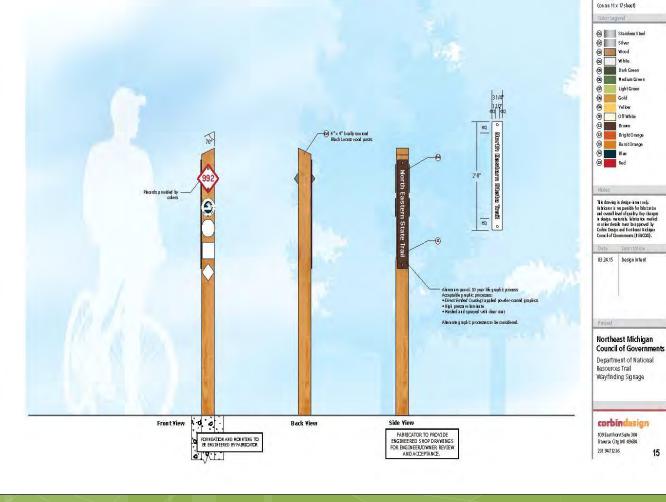
1" = 1'-0"

Medium Green Light Green Gold Yellow

Bright Orange Burnt Orange

15











Up North Trails:
Winner of a 2017
Governor's Award for
Innovative Tourism
Collaboration





