
MASTER AND RECREATION PLAN

CHARTER TOWNSHIP OF AUSABLE

IOSCO COUNTY, MICHIGAN

4420 N. U.S. 23 AuSable, MI 48750 989-739-9169 ausabletownship.net



Charter Township of AuSable Master and Recreation Plan

Charter Township of AuSable

Iosco County, Michigan

The following Recreation Plan is an excerpt from the Charter Township of AuSable Master and Recreation Plan.


Assisted by

Northeast Michigan Council of Governments 80 Livingston Boulevard P.O. Box 457 Gaylord, Michigan 49734 www.nemcog.org

Recreation Plan Adoption Dates

Planning and Zoning Commission: January 13, 2021 Board of Trustees: January 19, 2021 DNR Approval of Plan Expires on December 31, 2025





Chapter 5

Recreation Plan

Extent of Plan Focus

This Recreation Plan addresses recreational facilities and plans within the boundaries of the Charter Township of AuSable. The plan will evaluate the surrounding recreational opportunities of the Township in order to determine recreational needs of the population and to plan for improvements which fit those needs.

Regional Setting

The Charter Township of AuSable is located along six miles of shoreline on Lake Huron in northeast losco County and accounts for 3.7% of the land area in the county (one of 11 townships that make up losco County). It encompasses approximately 21 square miles (13,518 acres) and has a population of 2,047 people. The township is considered rural with a population density of 97 persons per square mile. The township is bordered by Oscoda Township to the north, Wilber Township to the west, Baldwin Township

to the south, and Lake Huron to the east (Figure 5-1).

The township does not have any incorporated places; however, it does contain the unincorporated Village of AuSable. In the township, north-south traffic circulation occurs along U.S. 23, which bisects the township.



Figure 5-1: Charter Township of AuSable Location Map

Water Resources

The Township contains the last two miles of the National Scenic Au Sable River before it flows into Lake Huron. The Au Sable River runs approximately 138 miles through the northern Lower Peninsula, including the towns of Grayling and Mio, and enters Lake Huron at the Charter Township of AuSable. It is considered one of the best trout fisheries east of the Rockies and has been designated as a blue-ribbon trout stream by the Michigan Department of Natural Resources. The Charter Township of AuSable is the site of the finish line for the annual Au Sable River Canoe Marathon, which attracts thousands of visitors to the region.

Nearly 1/3 (6 miles) of the Charter Township of AuSable's border is Lake Huron Shoreline, which is a key element in defining the character of the township. Lake Huron is the second largest of the Great Lakes (surface area is 23,000 square miles); has the longest shoreline (3,827 miles) and 30,000 islands (mostly concentrated in the Georgian Bay area).

Forests

The vast majority of the land in the Charter Township of AuSable is woodlands since the township lies within the Huron National Forest (**Figure 6-1**). Approximately 3,000 acres are owned by the National Forest Service, with all but 200 acres located in the northern third of the township. The Forest Service lands are dominated by jack pine, red pine, oak and aspen forests.

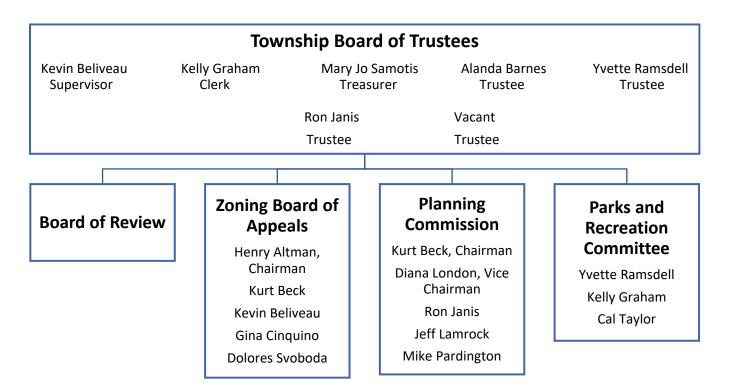
South of the Forest Service lands and west of the Lake State Railway railroad corridor are large tracts of privately owned lands. The lowland forests (northern white cedar, black spruce, tamarack, white spruce, balsam poplar, and black ash species) and shrub-scrub wetlands, marshes, wet meadows and bogs are the predominate cover types in this portion of the township. Sandy ridges and low hills have oak, aspen and white pine forests.

The sandy, well drained ancient shorelines are dominated by red, white and jack pines, red oak, aspen, and red maple forests. Forest types in the wooded dune and swale complexes are variable and dependent upon soil type, depth to the water table and human activities. The sandy ridges are usually covered with oak, white pine, red maple and aspen forests. The linear wet depressions may support forests with northern white cedar, black spruce, white spruce, balsam fir, black ash and red maple forests, or nonforested wetlands with tag alders, red osier dogwoods, sedges, grasses and cattails.

Administrative Structure and Budgets

The Township Board oversees the Parks and Recreation functions in the Charter Township of AuSable. The Board has the authority to commit funds for parks and recreation, accept grants and purchase land on behalf of the community. They are advised by an informal Parks and Recreation Committee that consists of the superintendent, the DPW manager, and one Board member. Sources of funds for the parks and recreation functions in the township include the township general fund, grants, and donations. **Table 5-1** shows the budget for Parks and Recreation in the Charter Township of AuSable.

Township of AuSc	able 5-1 able Parks &	Recreation B	udgets	
	2018	2019	2020	2021
Operation & Maintenance	\$10,357	\$9,343	\$11,152	\$11,757
Capital Improvements	\$0	\$312,942	\$77,000	\$50,000
Programming	None	None	None	None
		Source: Charter To	wnship of AuSable	



Recreation Programs

The Charter Township of AuSable does not offer any recreation programs. A local men's recreational softball league uses McCuaig Park for a softball league.

Relationship with Other Public Agencies & Role of Volunteers

The Charter Township of AuSable is currently working with losco County, Oscoda Township, and the U.S. Forest Service on the development of the first phase of the losco Exploration Trail which will run from the Au Sable River westward to the Oscoda Schools Complex. The losco Exploration Trail is planned to run from Oscoda to Hale and is part of the statewide Iron-Belle Trail. The Charter Township of AuSable is also working with other agencies to create and develop the Sunrise Coastal Trail, which follows US-23 along the Lake Huron shoreline. Local volunteers assist with ball field maintenance during the softball league season.

Recreation Inventory

The Charter Township of AuSable owns and operates six parks and recreation facilities. A seventh facility, the Harbor Street Handicap Fishing Access Site is owned by the losco County Road Commission and operated by the Charter Township of AuSable. Four of the parks provide water views or access and the other three are located inland (**Figure 5-2**).

Accessibility

Creating a park system that is safe, accessible, and usable to all individuals, including those with disabilities, is essential. A grading system has been developed by the Michigan Department of Natural Resources (DNR) to easily identify those parks and facilities which are most and least handicap accessible and usable, based on ADA guidelines. The accessibility grading system uses a five point system ranging from one (none of the facilities/park areas meet accessibility guidelines) to five (the entire park was developed/renovated using the principals of universal design) (**Table 5-2**).

An Americans with Disabilities Act (ADA) compliance assessment of the Charter Township of AuSable parks was conducted during the summer of 2020. The assessment consisted of a visual inspection of each park in regard to access and circulation of the park facilities. As noted in the inventory listing below, some of the parks do not meet all criteria for handicap accessibility. The Charter Township of AuSable is dedicated to continuing its efforts towards improving accessibility at each of its parks when improvements are made. This includes accessible parking, paths, restrooms, activity areas, amenities, and signage.

Table 5-2 MDNR Accessibility Grading System for Parks and Recreational Facilities	
Accessibility Grade	Definition
1	None of the facilities/park areas meet accessibility guidelines.
2	Some of the facilities/park areas meet accessibility guidelines.
3	Most of the facilities/park areas meet accessibility guidelines.
4	The entire park meets accessibility guidelines.
5	The entire park was developed/renovated using the principles of universal design.

Inventory Procedures

The methods used by NEMCOG staff to compile this recreational inventory include verification and compilation of information from the previous Recreation Plan, site visits to each facility, and compilation of information provided by Township officials. Compiled information was compared to existing information to ensure consistency and/or accuracy.

The Charter Township of AuSable Recreational Facilities

The Charter Township of AuSable owns and maintains seven recreational facilities: Children's Park, Harbor Street Boat Ramp, Shoreline Park, Finish Line Park, McCuaig Park (formerly Billy McQuaig Park and Oscoda Park/Billy McQuaid Park), Old AuSable River Walk and Ski Path, and the Trailhead Marketplace (Figure 5-2).

1. Children's Park

Size: 4 Acres

Location: Off of Harbor Street between O-Toole and Stockman Street

Service Area: Entire Region

General Purpose: Neighborhood Play Park

Accessibility: 3

Features: Basketball court, playground, pavilion, walking path, exercise stations



2. Harbor Street Boat Ramp

Size: 0.1 Acres

Location: 615 East Harbor Street Service Area: Entire Region

General Purpose: Special Use Park

Accessibility: 2

Features: Boat launch providing public access to the Au Sable River. No

maintenance or infrastructure schedules,

events, marketing, or partnerships.



3. Shoreline Park

Size: 6 Acres

Location: Corner of N Huron Road and Smith

Street

Service Area: Entire Region

General Purpose: Community Park

Accessibility: 3

Features: Swimming beach, gazebo, picnic

area



4. Finish Line Park

Size: 0.5 Acres

Location: 500 S State Street Service Area: Entire Region

General Purpose: River Viewing Area

Accessibility: 3

Features: Open space viewing area of

Au Sable River



5. McCuaig Park (formerly Billy McQuaig Park and Oscoda Park/Billy McQuaid Park)

Size: 49 Acres

Location: Off of Industrial Drive

Service Area: Charter Township of AuSable and Oscoda Township

General Purpose: Community Park

Accessibility: 3

Features: 3 ball diamonds, 2 basketball courts



6. Old AuSable River Walk & Ski Path

Size: 4 Acres

Location: Off of State Street SW

Service Area: Oscoda Township and the Charter Township of AuSable

General Purpose: Passive Local Park adjacent to Senior Center

Accessibility: 4

Features: 0.4 mile Walking Path



7. Trailhead Marketplace

Size: 1 acre

Location: Next to the Township Hall, South of Shoreline Park

Service Area: Charter Township of AuSable

General Purpose: Trails

Accessibility: 3

Features: The trailhead marketplace provides a place for the Iron Belle, Shore to Shore Trail, and the Sunrise Coast Birding Trail in the Charter Township of AuSable to meet in one location.

Charter Township of AuSable Recreation Sites

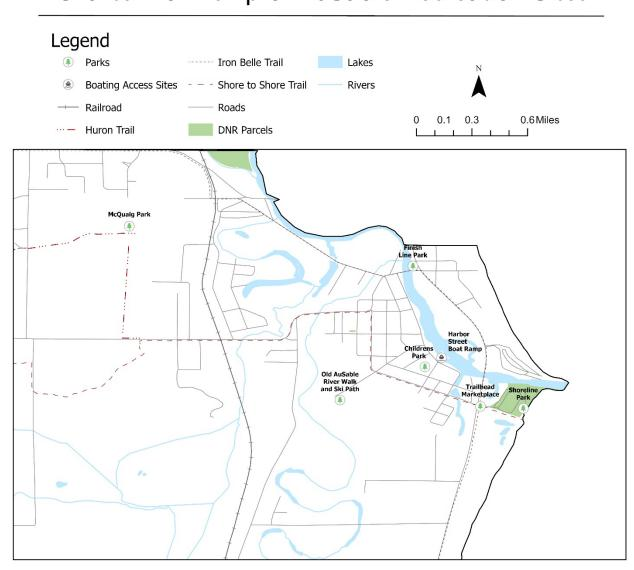


Figure 5-2 Charter Township of AuSable Recreation Sites

Other Facilities within the Charter Township of AuSable

The MDNR Au Sable River Mouth Access Site is located directly north of AuSable Shoreline Park and features beach access and a large boat launch facility. The Oscoda Public School Complex includes outdoor ball fields, a football field, track, and playground. The Oscoda/Tawas KOA Holiday is a private campground. The Au Sable Huron Condominium Marina is a privately-owned marina with 104 boat slips, fish cleaning station, dockside power, water, Wi-Fi, and on-site winter storage. Lastly, there are approximately 3,000 acres of federally owned Huron National Forest Lands within the township.

Recreation Opportunities Outside of the Township's Boundaries

Residents of the Charter Township of AuSable can also utilize recreational facilities outside of the township. Iosco County has 94 miles of snowmobile trails that run from South Branch to Oscoda, and from the Sand Lake area to the north side of the Au Sable River. The trails are groomed by the Iosco County Parks Commission. Listed below are the public and private recreational facilities in the vicinity of the Charter Township of AuSable.

City of Tawas	
Public	Private
Gateway Park and Boat Launch	Tawas Bay Condominium Marina
Town Square Park	Tawas Lanes
Shoreline Park	Family Theater
Union Square Park	Tawas Bay Players
Independence Park	Tawas Bay Ice Arena
Elms Neighborhood Park	Red Hawk Golf Club
Tawas City Sports Complex	Tawas Creek Golf Course
Sawyer Thornton Park	Tawas Tennis Association
Tawas City Nature Preserve	Shady Oaks Campground
City Hall Boardwalk/Veterans Park and	
Canoe/Kayak Launch	Tawas River Trailer Park
Tawas Bay Ice Arena	Tawas RV Park

City of East Tawas	
Public	Private
Bolen Park	Blues by the Bay
East Tawas Community Center, City Hall	
and East Tawas Library	Jerry's Marina
Dillion Park	Tawas Point Harbor
Durant Park	Tawas Bay Yacht Club
MDNR Tawas Lake Boat Launch	
MDNR Cooperative Boat Launch	
Harbor Park	
East Tawas City Park	
Huron Lakeshore Trail/Iron Belle Trail	
Tawas Bay Playhouse	

City of East Tawas	
Public	Private
Iosco County Historical Museum	
Tawas Point State Park/ Sandy Hook	
Nature Trail	

Oscoda Township		
Public	Private	
Oscoda Area Schools	Goodwin Gersham Site	
Van Etten Lake State Forest Campground	Lakewood Shores Golf Course	
Oscoda Township Beach Park	YMCA Camp Nissokone	
Piety Hill	Camp Cherith	
Oscoda Huron Sunrise Park	The Landing	
Oscoda Riverbank Park	AuSable River Queen	
Furtaw Field	Boat Charter Services	
Oscoda-Wurtsmith Airport	Farm Markets	
Oscoda Community Center	Lake Theater	
Sports Complex	Shoreline Players	
Ken Ratliff Memorial Park	Northeast Michigan Marine	
Warrior Pavilion	Riverview Marina	
Old Orchard Park		
Foote Site Park		
Huron Manistee National Forest		
River Road: National Forest Scenic		
Byway		
Lumberman's Monument Visitor		
Center/Campground		
Canoe Memorial Scenic Overlook		
Kiwanis Monument		
largo Springs Interpretative Site		
Iron Belle Trail		
Shore to Shore Riding/Hiking Trail		
Eagle Run Cross-County Ski and Nature Trail		
High Banks Trail		
ORV Trails		
Snowmobile Trails		
Sunrise Coast Birding Trail		

Wilber Township	
Public	Private
Tuttle Marsh Wildlife Area	Red Hawk Golf Course
Corsair Ski Trails	

Grant Township	
Public	Private
Bike Path	Northern Bear Paw RV Park
Au Gress River Roadside Park	

Plainfield Township	
Public	Private
Round Lake Campground and Boat	
Launch	Wicker Hills Golf Coursee
Londo Lake East Park Boat Launch	Green Valley RV Campground
American Legion Park	
Rollways Park	
South Branch Trail Camp	
Hale School District	
Corsair Trail	
Iosco County Fairgrounds	
Huron National Forest	
Riding and hiking trail on the west side	
of the Au Sable River	
MDNR snowmobile trails	
Township Hall Park	
Londo Lake West Park	
Jose Lake Beach	
Chain Lake Beach	
Loon Lake Park	
Long Lake Park and Boat Launch	
Loon Lake	

Alabaster	Township
Public	Private
Alabaster Pathway and Arboretum/Iron	
Belle Trail	

Tawas Township	
Public	Private
Tawas Area Schools	Trails End Ranch Campground

Recreation Outside of Iosco County

In addition to recreation in losco County, township residents have access to recreational opportunities in Alcona, Arenac, and Ogemaw Counties. Community-based recreation in Alcona County includes Greenbush Recreation Area, Ten Acres, Pine River National Forest Campground, and many public access sites, campgrounds, and community parks. Ogemaw County offers many recreational opportunities including camping, swimming, snowmobiling, and hiking at Rifle River Recreation Area, picnicking at Logan Township Park and Prescott Village Park, and participation in baseball, softball, soccer, and disc golf activities at the Ogemaw Hills Recreation Complex. Within Arenac County, recreation includes three Outdoor Adventure Resorts, Point AuGres Marina and Campground, Wigwam Bay Wildlife Area, Au Gres Delta Nature Preserve, and many golf courses, boat launches, and trails. It is important to note that while these regional recreational opportunities are available to township residents, many require fees, and all require travel in order to access them.

The Charter Township of AuSable Recreation Grant History

Five grants were received for the following parks through the Michigan Department of Natural Resources recreation grants program (Appendix A). The Charter Township of AuSable received and successfully completed three grants for Children's Park and the Old AuSable River Trail. In 2012, McCuaig Park was transferred to the Charter Township of AuSable from Oscoda Township. Oscoda Township received and successfully completed the two grants for McCuaig Park (formerly Billy McQuaig Park and Oscoda Park/Billy McQuaid Park).

McCuaig Park (formerly Billy McQuaig Park and Oscoda Park/Billy McQuaid Park), 1972, Grant #: 26-00381

Construct two ball diamonds, one restroom/concession building, a water system, an electrical system and parking.

McCuaig Park (formerly McQuaig Park and Oscoda Park/Billy McQuaid Park), 1975, Grant #: 26-00798

Construct three tennis/basketball courts and a LWCF sign.

AuSable River Children's Park, 1989, Grant #: BF89-053

Develop the picnic areas, playground area, and basketball court. Add grills, park benches, playground equipment, a pavilion, a basketball court, and landscaping.

AuSable River Children's Park, 2016, Grant #: RP16-0086 Develop a new ten station fitness course within Children's Park.

Old AuSable River Trail, 1993, Grant #: 26-01537

Develop a short trail for nature hikes or cross-country skiing. The project includes asphalt paths, a gazebo and benches, and a survey.

Parks and Recreation Goals

After reviewing input from the community and the Township's demographic characteristics, the following goals and objectives were created to provide guidance in the development of recreational projects.

Goal 1

Create a recreational system that is visible, that is promoted, and is easily accessible to all users.

Objective 1.1 Improve universal accessibility across all parks in the township. Objective 1.2 Use signage and maps to connect the local trail system with established trail systems. Objective 1.3 Ensure recreation facilities are conveniently located in and near residential areas. Objective 1.4 Provide a balance of recreational amenities which are oriented to the aging population to increase the desirability of the community to retirees. Objective 1.5 Provide recreational amenities which are oriented toward the younger population and families in order to increase the livability of the community to attract young families to the area and retain older youth. Objective 1.6 Retain and sustainably manage public lands for future generations. Objective 1.7 Promote recreational facilities in the township. Objective 1.8 Pursue the acquisition of other recreational lands, if necessary and feasible, to expand the types of recreation available to residents and visitors.

Goal 2

Actively improve and maintain recreational resources in the Charter Township of AuSable.

Objective 2.1	Adopt a capital facilities program to prioritize and identify funding for expanding existing amenities that would serve the Township's population and support the ongoing activities at those facilities.
Objective 2.2	Prepare and implement a regular maintenance plan to keep the Township's parks in good condition.
Objective 2.3	Repair and replace worn out and damaged equipment.
Objective 2.4	Improve and enhance access to the Au Sable River and Lake Huron.

- Objective 2.5 Develop multi-use pathways for recreation and transportation uses and continue to work towards the completion of the Iron Belle Trail in Iosco County.
- Objective 2.6 Establish a trailhead marketplace near where multiple established trails converge (Iron Belle Trail, Shore to Shore Trail, and Sunrise Coast Birding Trail) which can also house a regional farmer's market.

Goal 3 Ensure a thorough and regional Recreational Planning Process.

- Objective 3.1 Regularly update the 5-year Parks and Recreation Plan in order to ensure the recreation system reflects current needs of the community. Objective 3.2 To develop and maintain strong local government involvement in recreational and tourism planning and projects. Objective 3.3 Seek grant funding and other financial assistance to help acquire and develop recreational facilities and achieve the recreation goals of this Plan. Objective 3.4 Support cooperative regional recreation planning and development with losco County, the Michigan Department of Natural Resources and other surrounding communities. Objective 3.5 Improve the quality of life for residents and bring visitors to the Charter Township of AuSable by maintaining, improving and expanding recreation
 - Township of AuSable by maintaining, improving and expanding recreation within the township and surrounding areas by working cooperatively with local and State governmental agencies, community service agencies, and local businesses. Create recreational opportunities for people of all abilities and recreational needs.

Goal 4 Provide opportunities for passive recreation, allowing residents and visitors to enjoy the natural beauty of the township.

- Objective 4.1 Pursue the acquisition of natural areas in the community and protect them for one of three purposes: "keep out" natural areas for strict preservation and restoration, "look only" natural areas (may include nature trails, sitting areas, and other passive recreation), and "look-and-touch" natural areas (nature education centers and natural resources gardens) at which people are allowed to touch nature, to hands-on grow nature, to hands-on sustain nature, and to practice sustainability using nature.
- Objective 4.2 Promote the development of non-motorized trails in the Township's preserved natural spaces.

Parks and Recreation Action Plan

With the goals and objectives in place, the Charter Township of AuSable has developed a five-year action plan that will enable it to move toward accomplishing the goals and objectives. The action program details the direction the Township wishes to take over the next five years in order to maintain and improve the quality and diversity of its park and recreation opportunities.

Table 5-3 shows the potential projects with each action item relating to one or more of the goals. The projects are prioritized as low, medium, or high. Furthermore, the projects are part of the Township's overall capital improvements plan and have been established to provide a framework for decision makers and to enable the community to apply for grant funding for the proposed projects.

It should be noted the listed projects are not fixed elements nor are they exhaustive since future circumstances, especially availability of funding, may influence the order in which projects are completed. The project list reflects the results from public input, township officials and staff, and maintenance needs.

Table 5-3 Charter Township of AuSable Parks & Recreation Action Plan 2021 - 2025				
Improvement	Relates to Goal	Priority		
Trails				
Partner with Iosco County to develop the Iosco Exploration Trail	1, 2, 3	High		
Develop and install the Trailhead Marketplace	1, 2	High		
Children's Park				
Install mile markers on pathways	1, 2, 4	High		
Update existing play equipment	2	Medium		
Old AuSable River Walk/Ski Path at the Senior Center				
Install dog waste bag dispensers	2	High		
Improve entrance to the facility	1, 2	Medium		
Marketing campaign to promote facility	1	Medium		
McCuaig Park				
Construct a dog park	1	Low		
General				
Construct a campground near water (location to be determined)	1, 2	Low		

Basis for Action

Recreation planning in the Charter Township of AuSable should consider its populations.

- 1. The township has a large mid-life population. The median age is 53.0 years old, which is older than the State of Michigan's median age of 39.7 years old. Individuals 45 to 64 years of age make up 31.3% of the population, while individuals aged 65 and older make up 27.9%. Therefore, this population should be given consideration when planning for recreational activities.
- 2. Young people, aged 19 and under, make up 17.8% of the Township's population, while individuals between the ages of 20 to 44 years represent 23.0% of the population. Given the population make up, the recreational facilities in the township need to appeal to diverse age groups.
- 3. The township's median household income is \$43,787 compared to the State's median income of \$54,938. About 53.2% of the households in the township receive social security income compared to 34.5% statewide. Additionally, 37% of the households receive retirement income compared to 22.5% statewide. The Township's unemployment rate is 6.0% compared to 4.1% statewide. Consideration should be given to whether or not residents can afford to incur the cost of recreational activities and the drive time and expenses associated with travelling to recreational facilities.

Figures obtained from the U.S. Census Bureau, American Community Survey 2014-2018 5-year estimates and the Michigan Labor Market Information.

With the Township's population in mind, the following factors also influence recreational development in the Charter Township of AuSable:

- 1. All residents and visitors should have access to safe routes that connect recreational facilities, residential areas, and local attractions throughout the township. Consideration of public safety, accessibility and inclusivity will be taken into account when planning for recreational opportunities within the township.
- 2. The Charter Township of AuSable has an abundance of natural (the Au Sable River and Lake Huron) and recreational spaces with amenities that improve the quality of life in the township. Providing year-round recreational opportunities in these spaces will attract visitors and offer a means of enjoyment for residents. These spaces will also provide opportunities for social interaction.
- 3. All residents and visitors should be able to enjoy recreational opportunities in the township. When planning, consideration will be given to the type of parks, their location, their distribution, and the type of recreational activities that are offered.
- 4. The maintenance and operation of existing and new recreational facilities will balance the preservation of the natural environment and scenic areas with tourism potential.
- 5. All residents and visitors should be able to easily access information about the Township's recreational facilities and be able to find the facilities with wayfinding signage. When marketing the recreational system, the Township will consider working with area tourism groups and agencies.

Charter Township of AuSable Planning Process

Public Input

Development of a community recreation plan must involve interaction and input from citizens and community groups. The Township Planning Commission was the lead entity in developing the Recreation Plan and opted to publish an online survey to gather comprehensive public opinion and ideas about the future of parks and recreation in the township to most effectively gather public input. The survey was available to both township and surrounding area residents. The Township received 107 survey responses, which is equal to approximately 5.8% of the Township's population. The survey results can be found at the following website:

http://www.discovernortheastmichigan.org/downloads/ausabletwpmprp_survey_results_2020.pdf. This is an excellent response rate in such a small community, so the community was well represented in the process. In fact, many community members left individual comments within the survey. After all public input was gathered and recorded, the Planning Commission met to prioritize projects for the Action Plan and to develop a Capital Improvements Schedule. A timeline for the development of the recreation plan is included below the survey results.

Survey Results

Township Recreational Facilities and Activities

The majority of respondents enjoy bicycling, bird watching/wildlife and nature viewing, boating/sailing, camping, canoeing/kayaking, attending concerts and festivals, hiking/walking, swimming, going to theaters (live and cinema), and picnicking. Approximately 67.4% travel between 0 and 10 miles to use recreational facilities. Additionally, 69.6% of the respondents support the township in funding the promotion and expansion of the non-motorized trail network and its amenities.

Respondents leave the township for fishing/charter fishing, boating, ATV/ORV trails, swimming, ice skating, camping, hunting, softball/baseball fields, roller skating, basketball, golfing, concerts, museums, children's activities and lessons, amusement parks, theaters, and boardwalks. Other recreational facilities used in the area include the High Banks Trail, Tuttle Marsh, Lumberman's Monument/River Road area, Largo Springs, Oscoda area school facilities and parks, Eagle Run, Sawmill boat launch, access sites for Whirlpool and Dam Rivers, Corsair trails, Hubbard Lake or Van Etten Lake, Au Sable River pier, Oscoda and Tawas concerts, and area campgrounds and beaches.

SHORELINE PARK

Approximately 46.0% of respondents use this park 2+ times per week, weekly, or monthly, while 46% occasionally use the park. The respondents utilize the park for the farmer's market, mini golf, swimming, nature viewing, picnicking, hiking/walking, and volunteering.

Recommended Improvements:

- Increase park maintenance efforts
- Implement strategies to address the rising water levels that flood the walking path and cause shoreline erosion (fill dirt, raised walkways, etc.)
- Construct bathroom facilities
- Construct a playground
- Expand the beach
- Replace the wooden planks on the walkway

- Construct a bigger pavilion
- Add picnic tables and install lights
- Develop and implement a no smoking policy for the entire park
- Install wayfinding signage
- Develop the entrance to attract people

CHILDREN'S PARK

About 32.0% of respondents use this park 2+ times per week, weekly, or monthly, while 38% occasionally use the park. The majority of the respondents utilize the park for its playgrounds, basketball, picnicking, and baseball/softball fields.

Recommended Improvements:

- Increase park maintenance efforts
- · Add sheltered seating, water fountains, and lights
- Construct a splash pad
- Update bathroom facilities
- Replace existing play equipment
- Add other recreational options for kids
- Provide instructions about how to use exercise equipment
- Install mile markers on pathways
- Add beaches
- Add another pavilion

HARBOR STREET BOAT RAMP

About 87.8% of respondents occasionally or never use the ramp. Out of the respondents who use the ramp, they use it for boating and fishing.

Recommended Improvements:

- Make the ramp handicap accessible
- Add seating
- Replace ramps
- Lessen the severity of the grade to the water
- Add a larger dock/a dock on each side of the launch
- Address weeds/slimy water
- Update its appearance

FINISH LINE PARK

Approximately 89.8% of respondents occasionally or never use the park. The respondents who use the park use it for fishing, special events/workshops, and volunteering.

Recommended Improvements:

- Increase park maintenance efforts (fertilize, weed control, and geese elimination)
- Add seating, garbage cans, and lights
- Add a seawall to fish from
- Expand the parking area
- Construct a boardwalk along the east side of the river's edge

OLD AUSABLE RIVER WALK/SKI PATH AT THE SENIOR CENTER

About 86.0% of respondents occasionally or never use the park. Out of the respondents who used the park, they hike/walk and volunteer.

Recommended Improvements:

- Install wayfinding signage
- Develop the entrance to attract people
- Create a marketing campaign to promote the river walk and senior center
- Add lights for evening walkers, garbage cans and doggy bag stands

MCCUAIG PARK

About 87.8% of respondents occasionally or never use the park. The respondents who use the park utilize the baseball/softball fields.

Recommended Improvements:

- Increase park maintenance efforts (mow grass, grade gravel, etc.)
- Install wayfinding signage
- Develop the entrance to attract people
- Develop a future vision for the park and implement strategies to meet the vision
- Resurrect ball leagues
- Add playground equipment
- Install a gravel bike path through McCuaig Park to Grass Lake Road
- Construct basketball courts and tennis courts
- Pave the parking lot for the soccer fields
- Construct a dog park
- Install an ice rink in the winter
- Open the gate to increase usage
- Install security cameras to prevent vandalism
- Hold more events at the park
- Close the park and use the land to expand the cemetery
- Transform the park into an ATV friendly camping area with lighting and water

Recommendations for new or expanded recreational facilities and activities:

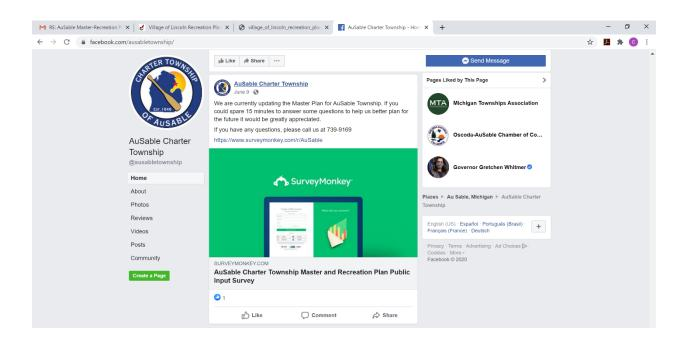
- Sponsor fishing tournaments
- Promote, expand, and utilize ATV/ORV trails
- Install a kayak launch
- Elevate walking paths to prevent flooding issues
- Add a splash pad at Shoreline Park or Children's Park
- Expand the bike paths with bike stop facilities at Shoreline Park
- Extend the river walk
- Construct modern restrooms
- Construct an indoor sports complex
- Have later closing hours and weekend hours for the farmer's market
- Construct/provide a place to hold showers, weddings, receptions, and parties
- Provide more opportunities for bird watchers
- Construct a walking/running/bike trail

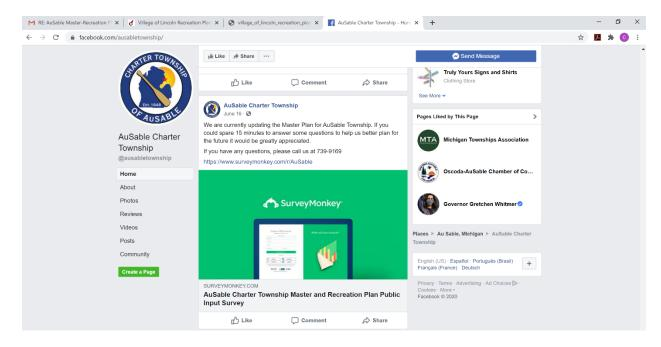
- Construct a community gathering/bandshell area for events and small local music venues
- Provide information about the township parks and events to residents, including detailed and easy to understand trail maps
- Host seasonal community gatherings (summer picnics, snowman contest, Christmas potluck, etc.)
- Provide more year-round outdoor activities
- Provide recreational opportunities/programs/classes for preschool aged children and teenagers (ballet, gymnastics, dance, sports, etc.)
- Construct a campground and picnic area near the water
- Complete the non-motorized path, including the rail trail
- Develop a program for concerts/street dances

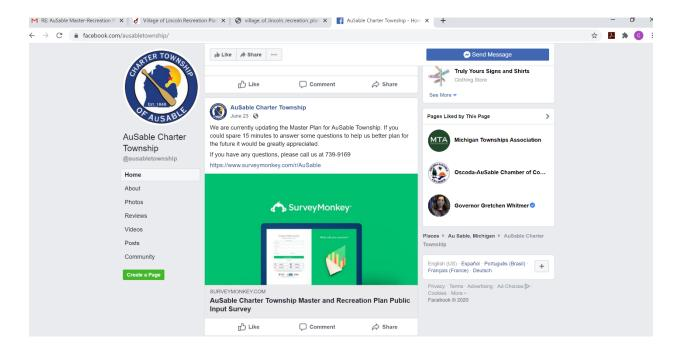
Schedule Timeline

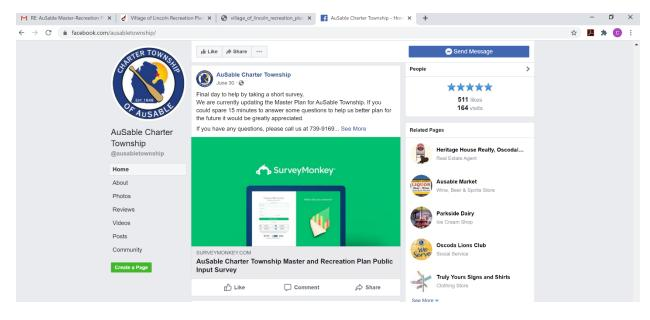
January 2020	Township Officials contract with Northeast Michigan Council of Governments (NEMCOG) to assist in drafting a recreation plan/master plan for the Charter Township of AuSable.
March 2020	NEMCOG drafted an online survey with general and specific recreation questions using SurveyMonkey software. NEMCOG staff worked with township officials/planning commission to finalize the survey. Planning Commission approves final survey.
March 2020	Survey is released to the public. The survey was available on the township's website and Facebook page. Additionally, paper copies of the survey were available at the Township Office.
March – June 2020	Northeast Michigan Council of Governments reviewed expired plan and made updates to the community description, administrative structure and recreation inventory.
June 2020	NEMCOG staff conducts on-site visits to each recreational facility in the township and conducts a barrier-free assessment.
July 1, 2020	The public input survey was closed and results were compiled.
October 21, 2020	NEMCOG staff met with the Planning Commission to discuss survey results and formulate goals, objectives and an action plan.
November 25, 2020	The Planning Commission voted to approve the final draft of the Recreation Plan and to put the plan out for the 30-day review period.
December 9, 2020	A public notice appeared in the <i>Oscoda Press</i> advertising the Recreation Plan was available for review and the date of the public hearing.
January 13, 2021	The Planning Commission held a public hearing on the Recreation Plan. No comments were received from the public through email, mail, or inperson. The Planning Commission passed a Resolution of Adoption.
January 19, 2021	The Township Board passed a Resolution of Adoption.

Survey Publicity









Notice of Draft Plan's Availability for the 30 day Review Period and Public Hearing Notice

Proof	of	Pu	bli	ca	tie	on

STATE OF MICHIGAN \ss

___County of Iosco

Jason Ogden

being duly sworn, deposes and says that he is the editor of the THE OSCODA PRESS, a newspaper published and circulating in the County of Iosco, in said State, that the annexed printed notice has been published on the following date, to wit:

December 9, 2020

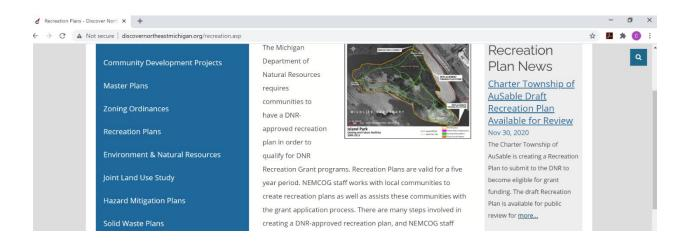
Notice of Availability of the Charter Township of AuSable Draft Recreation Plan and Public Hearing for Input on the Draft Recreation Plan

The Charter Township of AuSable is making their draft recreation plan available for public review for a 30-day period of time. After the 30-day public review period, there will be a public hearing on January 13, 2021 at 6pm. The township website has meeting information (http://ausabletownship.net/). Public comments are requested either in person or by representative at the public hearing, submitted to Christina McEmber at cmcember@nemcog.org, or mailed to PO Box 457, Gaylord, MI 49734. The draft plan is available at http://ausabletownship.net/ or at the township hall. All necessary reasonable auxiliary aids and services will be provided to individuals at the meeting upon 10 days notice to the township staff at 4420 N. US 23, AuSable, MI 48750.

Jason Ogden, Editor

bscribed and sworn to before me this 9th day of December A.D. 2020

Christine M. York, Notary Public for Iosco County, Acting in Iosco County, Michigan My Commission expires March 6, 2023



CHARTER TOWNSHIP OF AUSABLE

PLANNING COMMISSION MEETING Nov. 25, 2020 "approved"

CALL TO ORDER:

Meeting was called to order by Kurt Beck, Chairman, at 6:00 pm

ROLL CALL:

Present: Mike Pardington, Kurt Beck, Ron Janis, Jeff Lamrock

Absent: Diane London

Staff Present: Leisa Sutton, Superintendent, Susie Olpere, Recording Secretary,

PLEDGE OF ALLEGIANCE:

APPROVAL OF MEETING AGENDA:

Chairman Beck requested the addition of Item A – Recreation Plan under New Business. Lamrock made a motion to approve the amended agenda for Nov. 25, 2020. Second by Pardington Unanimous - Voice Vote Motion Carried

PUBLIC COMMENTS: None

APPROVAL OF MINUTES from (Oct. 21, 2020):

Janis made the motion to approve the minutes from Oct. 21, 2020. Second by Pardington Unanimous - Voice Vote Motion Carried

PUBLIC HEARING:

Motion was made by Janis to close the regular meeting and open the Public Hearing. Second by Lamrock Unanimous - Voice Vote

Motion Carried

Time: 6:03 pm

A) Proposed Ordinance #114 Amendment -

Mr. Robert Van Camp – address 1174 W. River Rd. was concerned about the change in the zoning of the district of his property. He maintained that this would cause his property to be split in two (from Mixed Use Waterfront to Residential or the new C-1). Superintendent Sutton reminded him of the meeting he had with the township assessor and herself regarding the correction that was made by Ms. Landry which left his property zoned as C-3. This correction was satisfactory to Mr. Van Camp.

Janis made the motion to close the Public Hearing and reconvene the regular meeting. Second by Lamrock Unanimous - Voice Vote Motion Carried Time: 6:06

UNFINISHED BUSINESS: None

NEW BUSINESS:

- A) Recreation Plan Chairman Beck summarized the information from the last meeting regarding suggestions and corrections that were made with Ms. Cline from NEMCOG. He asked the board if there was anything they would like to add or change. No further comments were made. Chairman Beck made the motion to post the latest draft of the Recreational Plan for 30 days. Second by Janis Unanimous Roll Call Vote

 Motion Carried
- B) Commercial/Industrial Permit Application Mr. Terry Dutcher made a Special Land Use application for the purpose of raising, processing and selling quail from his facility in the Industrial District. Mr. Dutcher explained his plans for the business. Chairman Beck explained that it is located in an Industrial District and there is no language that pertains to this type of use. He continued that it was more of an agricultural activity there is no agricultural districts designated in AuSable Township. Janis made the motion to approve (Permit Application for Special Use #2020-S-SLU-04) by Mr. Terry Dutcher. Second by Lamrock

Unanimous – Roll Call Vote
NAYS – Beck, Janis, Lamrock, Pardington
Permit Denied

C) Proposed Ordinance #114 Amendment - Superintendent Sutton defined the purpose of the amendment was to rezone a section on River Road to be compliant with the continual use of the area. We are incorporating single family residences to the C-1 District and updating the zoning maps to reflect the current mobile home park which has units on both sides of the street. Motion was made by Janis to approve the Ordinance #114 Amendment and have it presented to the board of trustees for their approval. Second by Lamrock Unanimous – Roll Call Vote Motion Carried

PUBLIC COMMENTS: None

COMMISSIONERS' COMMENTS: Commissioner Lamrock asked if there was any possibility of Agriculture being added to the Zoning Districts. Superintendent Sutton replied there has been no interest indicated for an agricultural area and no room within AuSable Township for one to be designated.

ADJOURNMENT:

Motion was made by Janis Second by Lamrock Unanimous – Voice Vote Motion Carried Time: 6:36 pm

Submitted by: Susie Olpere Recording Secretary

Kurt Beck, Chairman Planning Commission

CHARTER TOWNSHIP OF AUSABLE RECREATION PLAN

RESOLUTION OF ADOPTION

Charter Township of AuSable Planning Commission

WHEREAS,	The Charter Township of AuSable has undertaken a 5-Year Recreation Plan update which describes the physical features, existing recreation facilities and the desired actions to be taken to improve and maintain recreational facilities during the period of $2021-2025$, and		
WHEREAS,	an online recreation survey was published on March 9, 2020 and remained open for public input until July 2, 2020, providing residents with an opportunity to comment and guide recreation in the Township, and		
WHEREAS,	a public notice was published in Oscoda Press on December 9, 2020, which began a 30-day public review period for the draft plan, and		
WHEREAS,	The Charter Township of AuSable has developed the plan for the benefit of the entire community to assist in meeting the recreation needs of the entire community.		
NOW, THEREFORE BE IT RESOLVED, that the Charter Township of AuSable Planning Commission hereby adopts the Recreation Plan and recommends to the Township Board adoption of the Charter Township of AuSable Recreation Plan as a guideline for improving recreation for the residents of the Charter Township of AuSable.			
Yeas:	Nays: Absent: \		
I HEREBY CERTIFY that the forgoing Resolution was adopted at a meeting of the Charter Township of AuSable Planning Commission held on January 13, 2021.			
(13/202 Date	Signature		
	Kurt Beck, Chzirman Name, Title		

CHARTER TOWNSHIP OF AUSABLE

Regular Board Meeting Jan. 19, 2021 "approved" Virtual Meeting

CALL TO ORDER:

Meeting was called to order by Supervisor Kevin Beliveau at 5:00 pm

ROLL CALL

Present: Yvette Ramsdell, Kelly Graham, Kevin Beliveau, Mary Jo Samotis, Alanda Barnes, Ron Janis
Staff Present: Leisa Sutton, Superintendent, Susie Olpere, Recording Secretary

Press Coverage: Patricia Alvord Pledge of Allegiance recited

PLEDGE OF ALLEGIANCE:

APPROVAL OF AGENDA: Supervisor Beliveau made a correction to the date of the minutes under the Consent Agenda (should be Jan. 4, 2021) and Item E. Resolution 2021-3 under New Business (should have an effective date of Jan. 19, 2021). Another change to the agenda would be to take Mr. Moss and the RAB Update off the agenda. Superintendent Sutton will keep board briefed on anything new. Ramsdell made the motion to approve the amended agenda. Second by Barnes Unanimous – Voice Vote Motion Carried

PUBLIC COMMENTS on Agenda Items: None

<u>Approval of Consent Agenda:</u> Motion by Janis to approve the consent agenda. Second by Barnes Unanimous – Roll Call Vote
Motion Carried

PRESENTATIONS:

- A) Treasurer –
- B) Clerk Accounts Payable
- C) Superintendent Superintendent's Report

OLD BUSINESS:

- A) Kelly Graham Iron Belle Trail Update -Clerk Graham is still working with NEMCOG and Spicer Group to gather information for the TAP Grant application.
- B) Sewer Project -
- C) Water Project -

NEW BUSINESS:

A) Letter of Interest – Superintendent Sutton had received two letters of interest from Ms. Diana London and Mrs. Gina Cinquino for the vacancy on the Board of Trustees. Both candidates are currently serving the township, Ms. London is on the Planning Commission and Mrs. Cinquino is on the Zoning Board of Appeals. Supervisor Beliveau said the board appreciates their service to the township and their interest to be on the township board. Barnes made the motion to appoint Diana London to fill the vacancy on the board until the mid-term election. Second by Janis Unanimous – Roll Call Vote Motion Carried

Meeting Minutes - Jan. 19, 2021

B) Consideration of Ordinance #121 - This ordinance is adopted for the purpose of complying with state and federal statutes, regulations, rules, and decisions by providing for and regulating access to and ongoing use of public rights-of-way for small cell wireless facilities. In doing so, the Charter Township of AuSable wishes to ensure the reasonable and fair control and management of public rights-of-way, support new technology, and avoid interference with right-of-way use. Janis made the motion to approve Ordinance #121. Second by Barnes

Unanimous - Roll Call Vote

Motion Carried

C) Resolution 2021- 01 – This resolution pertains to an increase of \$5,470.00 over the approved budget due to an extra pay period in the year. Barnes made the motion to approve Resolution 2021-01. Second by Janis

Unanimous - Roll Call Vote

Motion carried

D) Resolution 2021- 02 – This resolution fulfills requirements of the State Tax Commission to establish a policy regarding the accessibility of the Township Assessors office the township taxpayers. Barnes made the motion to approve Resolution 2021 - 02. Second by Samotis

Unanimous - Roll Call Vote

Motion Carried

E) Resolution 2021-03 – This resolution is in regard to adopting the Recreation Plan which was recently updated and accepted by the Planning Commission. Motion was made by Barnes to adopt Resolution 2021-03. Second by Janis

Unanimous - Roll Call Vote

Motion Carried

F) Consideration of amendment of Police Services Contract – Superintendent Sutton provided a copy of the amended Police Contract from Oscoda Township for the board's review. Motion was made by Barnes to approve the Police Service Contract for 2021. Second by Ramsdell Unanimous – Roll Call Vote

Motion Carried

G) Consideration of amendment of the Fire Services Contract – Also present was the Fire and Cemetery contract from Oscoda Township for 2021. Samotis made the motion to approve the addendum Of the contract between Oscoda and AuSable Townships regarding fire and cemetery services. Second by Barnes

Unanimous - Roll Call Vote

Motion Carried

H) Consideration of Letter of Authorization – Superintendent Sutton has received a request to provide an Acknowledgement and Authorization letter for the Oscoda Charter Township Pump Station Replacement project which will cross the AuSable River into AuSable Township. An example is included for the trustee's examination. Janis made the motion to approve the letter of Authorization. Second by Barnes

Unanimous – Roll Call Vote Motion Carried

BOARD COMMENTS:

PUBLIC COMMENTS:

ADJOURNMENT:

Motion to adjourn made by Barnes Second by Janis Unanimous – Voice Vote Motion Carried. Meeting adjourned at 5:26 pm

Submitted By: Susie Olpere Recording Secretary

Kevin Beliveau, Supervisor Charter Township of AuSable

Meeting Minutes - Jan. 19, 2021

Page 2

Township Board Adoption Resolution

RECREATION PLAN RESOLUTION OF ADOPTION

RESOLUTION NUMBER 2021-03
IOSCO COUNTY
AUSABLE MICHIGAN 49750

	IOSCO COUNTY				
	AUSABLE, MICHIGAN 48750				
	Adopted: January 19, 2021				
	Charter Township of AuSable				
WHEREAS,	The Charter Township of AuSable has undertaken a 5-Year Recreation Plan update which describes the physical features, existing recreation facilities and the desired actions to be taken to improve and maintain the recreational facilities during the period of 2021–2025, and				
WHEREAS,	an online recreation survey was published on March 9, 2020 and remained open for				
	public input until July 2, 2020, providing residents with an opportunity to comment and guide recreation in the Township, and				
WHEREAS,	a public notice was published in <i>Oscoda Press December 9, 2020</i> which began a 30-day public review period for the draft plan, and				
WHEREAS,	The Charter Township of AuSable has developed the plan for the benefit of the entire community to assist in meeting the recreation needs of the entire community, and				
WHEREAS,	a public hearing was held on January 13, 2021 in conjunction with the Planning Commission Meeting to provide residents the opportunity to ask questions and express opinions on the Recreation Plan.				
NOW, THEREF	ORE BE IT RESOLVED, that the Charter Township of AuSable Board of Trustees hereby adopts the Recreation Plan Update as a guideline for improving recreation for the residents of the Township.				
Yeas: <u>(</u>	Nays: O Absent: O				
I HEREBY CERT	IFY, that the forgoing Resolution was adopted at a regular meeting of the Charter Township of AuSable Board of Trustees held on January 19, 2021.				
The foregoing r	resolution offered by Board Member: BARNES				
Second offered	by Board Member: Janus				
AYES: Samo	OTIS, BARNES, JANIS, RAMSDEW, GRAHAM, BELIVEAU				
NAYES: HOL	IE.				
ABSENT:					
Passed and app	proved this 19th day of January 2021, by the Charter Township of AuSable Board.				
	CHARTER TOWNSHIP OF AUSABLE				
Dated:	January 19, 2021				
	By: Kevin Beliveau				
	Its: Supervisor				
Dated:	January 19, 2021 Kolly Graham Its: Clerk				
	its. Cierk				

losco County Submittal Letter

January 20, 2021

Charter Township of AuSable 4420 N. U.S. 23 AuSable, MI 48750

Iosco County Planning Commission ATTN: James Szafran, Vice Chairman 422 W. Lake Street Tawas City, MI 48763

Dear Mr. Szafran:

The AuSable Township Board adopted the 2021-2025 AuSable Charter Township Recreation Plan on January 19, 2021. Please find an enclosed copy of the plan.

If you have any questions, please feel free to contact me at 989-739-9169.

Sincerely,

Kevin Beliveau

Supervisor, Charter Township of AuSable

East Michigan Council of Governments Submittal Letter

January 20, 2021

Charter Township of AuSable 4420 N. U.S. 23 AuSable, MI 48750

East Michigan Council of Governments Attn: Sue Fortune 3144 Davenport Avenue, Suite 200 Saginaw, MI 48602

Dear Ms. Fortune:

The Charter Township of AuSable Board adopted the 2021-2025 Charter Township of AuSable Recreation Plan on January 19, 2021. Please find an enclosed copy of the plan.

If you have any questions, please feel free to contact me at 989-739-9169.

Sincerely,

Kevin Beliveau

Supervisor, Charter Township of AuSable

Community Park and Recreation Plan Checklist



Michigan Department of Natural Resources-Grants Management

COMMUNITY PARK AND RECREATION PLAN

CERTIFICATION CHECKLIST

By Authority of Parts 19, 703 and 716 of Act 451, P.A. 1994, as amended, submission of this information is required for eligibility to apply for grants

INSTRUCTIONS: Complete, obtain certification signatures and submit this checklist with a locally adopted recreation plan.

All recreation plans are required to meet the content and local approval standards listed in this checklist and as outlined in the *Guidelines for the Development of Community Park and Recreation Plans* provided by the Michigan Department of Natural Resources (DNR). Plans must be submitted to the DNR through MiRecGrants <u>with</u> a completed checklist that has been signed by an authorized official(s) of the local unit of government(s) submitting the plan. Plans may be submitted at any time of the year, but no later than February 1 of the year the local unit of government is applying for grants.

Di an luco	DMATION.					
PLAN INFO	RMATION					
Name of Plan: AuSable Charter Township Master Plan and Recre	ation Plan					
List the community names (including school districts) that are covered under the plan and have passed a resolution adopting the plan.	T		year plan adopted by the			
AuSable Charter Township	Iosco County	January				
-						
			-			
PLAN Co	ONTENT					
INSTRUCTIONS: Please check each box to certify that the listed i	nformation is includ	ed in the <u>final</u> pl	an.			
□ 1. COMMUNITY DESCRIPTION						
☑ 2. ADMINISTRATIVE STRUCTURE						
⊠ Roles of Commission(s) or Advisory Board(s)						
Department, Authority and/or Staff Description an	d Organizational Ch	art				
 Annual and Projected Budgets for Operations, Maintenance, Capital Improvements and Recreation Programming 						
☐ Current Funding Sources						
☐ Role of Volunteers						
Relationship(s) with School Districts, Other Public Agencies or Private Organizations						
Recreation Authorities or Trailway Commissions Only:						
 Description of the Relationship between the All Participating Communities 	uthority or Commiss	ion and the Rec	reation Departments of			
☐ Articles of Incorporation						
☑ 3. RECREATION INVENTORY						
□ Description of Methods Used to Conduct the Inventor	ntory					
☐ Location Maps (site development plans recommended but not required)						
	ecreation Facilities					
☐ Waterways Inventory (if applicable)						
☐ 4. RESOURCE INVENTORY (OPTIONAL)						

Page 1 of 2

PR1924-1 (Rev. 11/20/2018)

☑ 6. DESCRIPTION OF THE		
☐ Description of the M Copy of the Survey	ethod(s) Used to Solicit Public Input Before or I or Meeting Agenda and a Summary of the Resp	During Preparation of the Plan, including a ponses Received
□ Copy of the Notice	of the Availability of the Draft Plan for Public Rev	view and Comment
Date of the Notice	December 9, 2020	
Type of Notice	Public Notice in The Oscoda Press	
Plan Location	Township website, township hall	
Duration of Draft Pla	an Public Review Period (Must be at Least 30 Days)	35 days
Plan's Adoption by to Date of Notice Name of Newspaper Date of Meeting	or the Public Meeting Held after the One Month he Governing Body(ies) December 9, 2020 The Oscoda Press January 13, 2021 from the Public Meeting VES	Public Review Period and Before the
⋈ 8. ACTION PROGRAM		
	ELE CERTIFICATION REPORT(S)	
Ø 9. POST-COMPLETION S	ELF-CERTIFICATION REPORT(S)	
	PLAN ADOPTION DOCUMENTATION	
adopting the plan. Prepare and a	: For multi-jurisdictional plans, each local unit of ttach a separate page for each unit of governme	ent included in the plan.
1. Official resoluti	on of adoption by the governing body <u>dated:</u>	January 19, 2021
2. Official resolution	on of the Planning	Commission or Board,
recommendin	g adoption of the plan by the governing body, d	lated: January 13, 2021
3. Copy of letter t	ransmitting adopted plan to County Planning Ag	gency dated: January 20, 2021
4. Copy of letter t	ransmitting adopted plan to Regional Planning	Agency dated: January 20, 2021
	Overall Certification	
	ns, Overall Certification must include the signat arate signature page for each unit of governme	
I hereby certify that the recreati	on plan for	
AuSable Charter Township		includes the required content, as indicated
above and as set forth by the D	cal Unit of Government) NR. Authorized Official for the Lo	incal Unit of Government Date

This completed checklist must be uploaded in MiRecGrants.

Page 2 of 2

PR1924-1 (Rev. 11/20/2018)

Appendix A

Post Completion Self-Certification Reports



Michigan Department of Natural Resources - Grants Management

PUBLIC OUTDOOR RECREATION GRANT POST-COMPLETION SELE-CERTIFICATION REPORT

This information required under authority of Part 19, PA 451 of 1994, as amended; the Land and Water Conservation Fund Act of 1965, 78 Stat. 897 (1964), and Part 715, of PA 451 of 1994, as amended.			
GRANT TYPE:	MICHIGAN NATURAL RESOURCES TE LAND AND WATER CONSERVATION F	RUST FUND CLEAN MICHIG	AN INITIATIVE
GRANTEE:	AuSable Charter Township - 1	losco County	
PROJECT NUMBER:	26-00381 P	ROJECT TYPE: Development	
PROJECT TITLE:	Oscoda Park (Billy McQuaid H	Park -Au Sable Township	p)
PROJECT SCOPE:	2 ball diamonds, 1 restroom/	concession building,	water & electric
TO BE COMPLETED Name of Agency (Grantee)	BY LOCAL GOVERNMENT AGENCY (GRA		Title
AuSable Charter			Superintendent/Zoning
Address	<u>.</u>	Telephone	
4420 N US 23		989-739-9169	
City, State, ZIP		Email	
AuSable, MI, 487	750	superintendent@ausableto	ownship.net
SITE DEVELOPMENT			
Any change(s) in the	ne facility type, site layout, or recreation ac ribe change(s).	ctivities provided?	⊠Yes □No
	the project site been converted to a use o on and describe use. (This would include		
Are any of the facili	ities obsolete? If yes, please explain.		MYes □No
SITE QUALITY			
	y sign which identifies the property or facil de a photograph of the sign. If no, please		⊠Yes □No
Are the facilities and	d the site being properly maintained? If	no, please explain.	⊠Yes □No
Is vandalism a proble	em at this site? If yes, explain the measures	being taken to prevent or minimize	e vandalism. ⊠Yes □No

Page 1

Is maintenance scheduled on a regular basis? If yes, give schedule. If no, please explain. Cutting grass as needed	⊠Yes □No
ENERAL	
s a Program Recognition plaque permanently displayed at the site? If yes, please provide a photograph. (Not required for Bond Fund Grants)	□Yes ⊠No □N/A
s any segment of the general public restricted from using the site or facilities? (i.e. resident only, league only, boaters only, etc.) If yes, please explain.	∐Yes ⊠No
Is a fee charged for use of the site or facilities? If yes, please provide fee structure.	□Yes ⊠No
What are the hours and seasons for availability of the site?	
Dusk to Dawn year round OMMENTS (ATTACH SEPARATE SHEET IF MORE SPACE IS NEEDED)	

Page 2

Post Completion Self-Certification Report - Cont'd Certification I do hereby certify that I am duly elected, appointed and/or authorized by the Grantee named above and that the information and answers provided herein are true and accurate to the best of my personal knowledge, information and belief. Leisa Sutton - Superintendent Please print Grantee Authorized Signature Date Please print Witness Signature Date

Send completed report to: POST COMPLETION GRANT INSPECTION REPORTS

GRANTS MANAGEMENT

MICHIGAN DEPARTMENT OF NATURAL RESOURCES

PO BOX 30425

LANSING MI 48909-7925



Billy McCuaig Recreational Park Entrance Sign

Thank you for making your payment online. A customer service representative will process your request and contact you as soon as possible.

OVERVIEW		
Date	02/01/2021, 12:57pm	
	CUSTOMER INFO	
Name	Kelly Graham	
Email	clerk@ausabletownship.net	
Phone Number	(989) 739-9169	
Local Unit	Charter Township of AuSable	
Billing Address	4420 N. US Hwy 23, AuSable, MI, 48750, US	
Ship to address	4420 N. US Hwy 23, AuSable, MI, 48750, US	
Park name location for DNR Plaque/Medallions	McQuaig.	
Please List the Grant/Project Number	26-00381	

	ITEMS	
Details		Ordered

Land and Water Conservation Fund Plaques

1 × \$275.50

font color="#ff0000"> This 12"X18" plaque is required on all LWCF assisted sites.

These are supplied pre-drilled for easy installation and all prices include delivery to your location. Each plaque comes with stainless steel security screws and matching drill bit for installation.

Status: Ordered

\$275.50	Order Subtotal
\$275.50	TOTAL

Program Plaque is on order



Public Outdoor Recreation Grant Post-Completion Self-Certification Report

POST-COMPLETION SELF-CERTIFICATION REPORT
This information required under authority of Part 19, PA 451 of 1994, as amended;
the Land and Water Conservation Fund Act of 1965, 78 Stat. 897 (1964); and Part 715, of PA 451 of 1994, as amended.

GRANT TYPE: ☐ MICHIGAN NATURAL RESOURCES TO (Please select one) ☐ LAND AND WATER CONSERVATION F	FUND CLEAN MICHIG		
GRANTEE: AuSable Charter Township - 1	Iosco County		
PROJECT NUMBER: 26-00798 P	ROJECT TYPE: Development		
PROJECT TITLE: Billy McQuaig Park (Au Sable	e Township)		
PROJECT SCOPE: 3 tennis/basketball courts,	LWCF sign		
TO BE COMPLETED BY LOCAL GOVERNMENT AGENCY (GRA			
Name of Agency (Grantee) AuSable Charter Township	Contact Person Leisa Sutton	Title	
Address	Telephone	Superintendent/Zoning	
4420 N US 23	989-739-9169		
City, State, ZIP	Email		
AuSable, MI, 48750	superintendent@ausablet	ownship.net	
SITE DEVELOPMENT			
Any change(s) in the facility type, site layout, or recreation at If yes, please describe change(s).	ctivities provided?	□Yes ⊠No	
Has any portion of the project site been converted to a use of describe what portion and describe use. (This would include buildings.)			
Are any of the facilities obsolete? If yes, please explain.	longer used and are de-	⊠Yes □No	
The 3 ballfields and concession stand are no longer used and are deteriorating as a result. Softball/baseball leagues are not in the area anymore.			
SITE QUALITY			
Is there a park entry sign which identifies the property or facilif yes, please provide a photograph of the sign. If no, please		⊠ Yes □ No	
Are the facilities and the site being properly maintained? If	no, please explain.	⊠Yes □No	
Is vandalism a problem at this site? If yes, explain the measures	· .		
Internet surveillance is unavailable and we must leave open for snowmobile use. We do not			
have other measures in place at this time.			

Page 1

POST COMPLETION SELF-CERTIFICATION REPORT - CONT'D Is maintenance scheduled on a regular basis? If yes, give schedule. If no, please explain. ⊠Yes □No Regular grass cutting occurs when warranted GENERAL Is a Program Recognition plaque permanently displayed at the site? If yes, please provide a photograph. (Not required for Bond Fund Grants) ☐Yes ⊠No ☐N/A Is any segment of the general public restricted from using the site or facilities? ☐Yes ☐No (i.e. resident only, league only, boaters only, etc.) If yes, please explain. ☐Yes ☐No Is a fee charged for use of the site or facilities? If yes, please provide fee structure. What are the hours and seasons for availability of the site? Dusk to Dark COMMENTS (ATTACH SEPARATE SHEET IF MORE SPACE IS NEEDED) PR1944 (Rev. 07/07/2014)

Page 2

CERTIFICATION		TO HAT IN THE WAY IN THE WAY
I do hereby certify that I am duly elected, appoint and answers provided herein are true and accura		
Leisa Sutton - Superintendent Please print	Grantee Authorized Signature	7-20-20 Date
Kelly Grahm - Clerk Please print	Holl A. Shahar	7-20-20 Date

Send completed report to:

POST COMPLETION GRANT INSPECTION REPORTS

GRANTS MANAGEMENT
MICHIGAN DEPARTMENT OF NATURAL RESOURCES

PO BOX 30425

LANSING MI 48909-7925

Page 3



Billy McCuaig Recreational Park Entrance Sign

Thank you for making your payment online. A customer service representative will process your request and contact you as soon as possible.

OVERVIEW			
Date	02/01/2021, 12:57pm		
	CUSTOMER INFO		
Name	Kelly Graham		
Email	clerk@ausabletownship.net		
Phone Number	(989) 739-9169		
Local Unit	Charter Township of AuSable		
Billing Address	4420 N. US Hwy 23, AuSable, MI, 48750, US		
Ship to address	4420 N. US Hwy 23, AuSable, MI, 48750, US		
Park name location for DNR Plaque/Medallions	McQuaig.		
Please List the Grant/Project Number	26-00381		

ITEMS	
Details	Ordered
Land and Water Conservation Fund Plaques This 12"X18" plaque is required on all LWCF assisted sites. 	1 × \$275.50
These are supplied pre-drilled for easy installation and all prices include delivery to your location. Each plaque comes with stainless steel security screws and matching drill bit for installation. Status: Ordered	
Order Subtotal	\$275.50
TOTAL	\$275.50

Program Plaque is on order



PUBLIC OUTDOOR RECREATION GRANT

POST-COMPLETION SELF-CERTIFICATION REPORT
This information required under authority of Part 19, PA 451 of 1994, as amended;
the Land and Water Conservation Fund Act of 1965, 78 Stat. 897 (1964); and Part 715, of PA 451 of 1994, as amended.

GRANT TYPE: ☐ MICHIGAN NATURAL RESOURCES TR (Please select one) ☐ LAND AND WATER CONSERVATION F	UST FUND CLEAN MICHIG UND RECREATION F	
GRANTEE: AuSable Charter Township - I	osco County	
PROJECT NUMBER: BF89-053	ROJECT TYPE: Development	
PROJECT TITLE: AuSable River Children's Par		
PROJECT SCOPE: Develop picnic areas, playgr		oall court.
TO BE COMPLETED BY LOCAL GOVERNMENT AGENCY (GRA	NTEE) Contact Person	Title
Name of Agency (Grantee)	Leisa Sutton	Superintendent/Zoning
AuSable Charter Township	Telephone	
Address 4420 N US 23	989-739-9169	
City, State, ZIP	Email	
Ausable, MI, 48750	superintendent@ausablet	ownship.net
SITE DEVELOPMENT		
Any change(s) in the facility type, site layout, or recreation as If yes, please describe change(s).	ctivities provided?	⊠Yes □No
Fitness course was added in 2019		
Has any portion of the project site been converted to a use of describe what portion and describe use. (This would include buildings.)	other than outdoor recreation? It is cell towers and any non-recrea	ryes, please ation ☐Yes ☑No
Are any of the facilities obsolete? If yes, please explain.		∐Yes ⊠No
Is there a park entry sign which identifies the property or fact of the sign. If no, please provide a photograph of the sign. If no, please the sign is the sign is not please to the sign is not please	ility as a public recreation area? e explain.	⊠Yes ⊡No
Are the facilities and the site being properly maintained? In Regular maintenance of the pavilion/restroom	fno, please explain. m area, landscaping and	Yes No
Is vandalism a problem at this site? If yes, explain the measure	s being taken to prevent or minimiz	ze vandalism. □Yes ⊠No

Page 1

POST COMPLETION SELF-CERTIFICATION REPORT - CONT'D ⊠Yes □No Is maintenance scheduled on a regular basis? If yes, give schedule. If no, please explain. Regularly mowed, trash recepticals emptied weekly, portapotties GENERAL Is a Program Recognition plaque permanently displayed at the site? If yes, please provide a photograph. (Not required for Bond Fund Grants) ☐Yes ☐No Is any segment of the general public restricted from using the site or facilities? (i.e. resident only, league only, boaters only, etc.) If yes, please explain. Is a fee charged for use of the site or facilities? If yes, please provide fee structure. ☐Yes ☒No What are the hours and seasons for availability of the site? Dawn to dusk COMMENTS (ATTACH SEPARATE SHEET IF MORE SPACE IS NEEDED)

Page 2

CERTIFICATION		
I do hereby certify that I am duly elected, appoint and answers provided herein are true and accura	ted and/or authorized by the Grantee named above ate to the best of my personal knowledge, informati	and that the information on and belief.
Leisa Sutton - Superintendent Please print	Grantee Authorized Signature,	7-20-20 Date
Kelly Grahm - Clerk Please print	Kell A. Geakcem	7-20-20 Date

Send completed report to:

POST COMPLETION GRANT INSPECTION REPORTS GRANTS MANAGEMENT

MICHIGAN DEPARTMENT OF NATURAL RESOURCES

PO BOX 30425

LANSING MI 48909-7925



Children's Park Entrance Sign



PUBLIC OUTDOOR RECREATION GRANT

POST-COMPLETION SELF-CERTIFICATION REPORT

This information required under authority of Part 19, PA 451 of 1994, as amended; the Land and Water Conservation Fund Act of 1965, 78 Stat. 897 (1964); and Part 715, of PA 451 of 1994, as amended.

(Please select one) 🗌 Lai	CHIGAN NATURAL RESOURCES T	FUND RECREATION	
GRANTEE: AUSAI	ole Charter Township -	Iosco County	
PROJECT NUMBER: RP16-	·0086 P	ROJECT TYPE: Developmen	t
PROJECT TITLE: Child	lren's Park Fitness Cou	rse	
PROJECT SCOPE: Devel	op a ten station fitne	ss course within Child	lren's Park.
TO BE COMPLETED BY LOC	CAL GOVERNMENT AGENCY (GRA	ANTEE)	
Name of Agency (Grantee)		Contact Person	Title
AuSable Charter Towns	hip	Leisa Sutton	Superintendent/Zoning
Address		Telephone	
4420 N US 23		989-739-9169	
City, State, ZIP		Email	
AuSable, MI, 48750		superintendent@ausablet	cownship.net
SITE DEVELOPMENT			A CONTRACTOR STATE OF THE SAME
Any change(s) in the facility of the second of the facility of the second of the secon	y type, site layout, or recreation ange(s).	ctivities provided?	□Yes ⊠No
Has any portion of the project describe what portion and obuildings.)	ect site been converted to a use of describe use. (This would include	other than outdoor recreation? I e cell towers and any non-recrea	f yes, please ation ☐Yes ⊠No
Are any of the facilities obs	olete? If yes, please explain.		□Yes ⊠No
SITE QUALITY			
Is there a park entry sign what If yes, please provide a pho	nich identifies the property or facil tograph of the sign. If no, please	lity as a public recreation area? explain.	⊠Yes ⊡No
Are the facilities and the site	e being properly maintained? If I	no, please explain.	⊠Yes □No
Is vandalism a problem at this	site? If yes, explain the measures	being taken to prevent or minimize	e vandalism. □Yes ⊠No

Page 1

POST COMPLETION SELF-CERTIFICATION REPORT - CONT'D	
Is maintenance scheduled on a regular basis? If yes, give schedule. If no, please explain.	⊠Yes ⊡No
ENERAL	
s a Program Recognition plaque permanently displayed at the site? If yes, please provide a photograph. (Not required for Bond Fund Grants)	⊠Yes □No □N/A
s any segment of the general public restricted from using the site or facilities? i.e. resident only, league only, boaters only, etc.) If yes, please explain.	∐Yes ⊠No
s a fee charged for use of the site or facilities? If yes, please provide fee structure.	∐Yes ⊠No
What are the hours and seasons for availability of the site?	
Dawn to dusk year round	
DMMENTS (ATTACH SEPARATE SHEET IF MORE SPACE IS NEEDED)	
Page 2	PR1944 (Rev. 07/07.
	111011 (100v. 01101

CERTIFICATION		
I do hereby certify that I am duly elected, appointed ar and answers provided herein are true and accurate to		
Leisa Sutton Superintendent Please print	Grantee Authorized Signature	1-28-21 Date
Deboro Shellenbarger Please print	Short Shallwi Witness Signature	DALS 1- 23.21

Send completed report to:

POST COMPLETION GRANT INSPECTION REPORTS

GRANTS MANAGEMENT

MICHIGAN DEPARTMENT OF NATURAL RESOURCES

PO BOX 30425

LANSING MI 48909-7925

Page 3



Children's Park Entrance Sign



Children's Park Recreation Passport Plaque



PUBLIC OUTDOOR RECREATION GRANT POST-COMPLETION SELF-CERTIFICATION REPORT

This information required under authority of Part 19, PA 451 of 1994, as amended; the Land and Water Conservation Fund Act of 1965, 78 Stat. 897 (1964); and Part 715, of PA 451 of 1994, as amended.

GRANT TYPE: ☐ MICHIGAN NATURAL RESOURCES TO (Please select one) ☐ LAND AND WATER CONSERVATION I		_		
GRANTEE: AuSable Charter Township -	Iosco County			
PROJECT NUMBER: <u>26-01537</u> P	ROJECT TYPE: Development			
PROJECT TITLE: River Walking/Ski Trail				
PROJECT SCOPE: Develop a short trail for n	PROJECT SCOPE: Develop a short trail for nature walking or cross country skiing.			
TO BE COMPLETED BY LOCAL GOVERNMENT AGENCY (GR.				
Name of Agency (Grantee)	Contact Person Title			
AuSable Charter Township		ntendent/Zoning		
Address 4420 N US 23	Telephone 989-739-9169			
City, State, ZIP	Email			
AuSable, MI, 48750	superintendent@ausabletownshi	p.net		
SITE DEVELOPMENT				
Any change(s) in the facility type, site layout, or recreation a If yes, please describe change(s).	ctivities provided?	□Yes □No		
Has any portion of the project site been converted to a use of	other than outdoor recreation? If ves. ple	ease		
describe what portion and describe use. (This would include buildings.)		□Yes ☑No		
Are any of the facilities obsolete? If yes, please explain.		□Yes ⊠No		
SITE QUALITY				
Is there a park entry sign which identifies the property or fact If yes, please provide a photograph of the sign. If no, please	ility as a public recreation area? e explain.	⊠Yes □No		
Are the facilities and the site being properly maintained? If	no, please explain.	√Yes □No		
Is vandalism a problem at this site? If yes, explain the measures	being taken to prevent or minimize vandalis	sm. □Yes ☑No		

Page 1

POST COMPLETION SELF-CERTIFICATION REPORT -	- CONT'D		,
Is maintenance scheduled on a regular basis? If yes, give heart some places of the second sec			☑Yes □No
GENERAL			
Is a Program Recognition plaque permanently displayed a photograph. (Not required for Bond Fund Grants)	t the site? If yes, ple	ease provide a	Yes □No □N/A
Is any segment of the general public restricted from using (i.e. resident only, league only, boaters only, etc.) If yes, p	the site or facilities? please explain.		Yes ⊉No
Is a fee charged for use of the site or facilities? If yes, plea	ase provide fee struc	oture.	□Yes ☑No
What are the hours and seasons for availability of the site?	,		
COMMENTS (ATTACH SEPARATE SHEET IF MORE SPACE IS	NEEDED)	CANAL SALES	
	Dave 2		DD4044 /Days 07/07/000
	Page 2		PR1944 (Rev. 07/07/201

CERTIFICATION		
I do hereby certify that I am duly elect and answers provided herein are true	ted, appointed and/or authorized by the Grantee named above a and accurate to the best of my personal knowledge, informati	and that the information on and belief.
Please print	-Springer Authorized Signature	7-20-20 Date
Keur A. GRAHAM Please print	Witness Signature	7 - ZO - ZOZO

Send completed report to:

POST COMPLETION GRANT INSPECTION REPORTS

GRANTS MANAGEMENT
MICHIGAN DEPARTMENT OF NATURAL RESOURCES

PO BOX 30425

LANSING MI 48909-7925

Page 3



Old AuSable River Walk and Ski Path Entrance Sign and Plaque